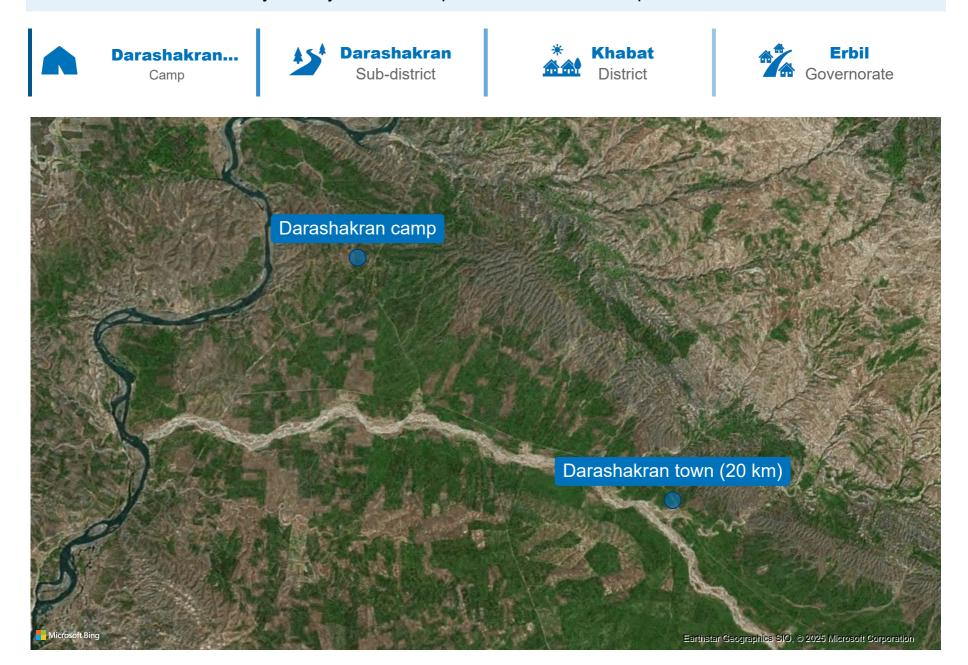


Camp background information

Established in 2013, Darashakran camp was established to accommodate Syrian refugees. Unlike other refugee and IDP camps, Darashakran is the most isolated, situated 20 km from the nearest city centre (Darashakran town). Surrounded by agricultural farms, the camp is far from essential public service facilities. As a result, the residents rely entirely on services provided within the camp.



Key facts and figures



2,582 Households

UNHCR/EJCC (BCF) Camp management

Host community



Darashakran Host community area name

Land details



Agricultural



Inclusion in local development plan



11,868 Individuals



190 km Nearest international border



29 September 2013 Establishment date

646,777 m² Camp area size

Sub-district

Admin level of the area



Distance to the area



🌒 Inclusion in local master plan Yes





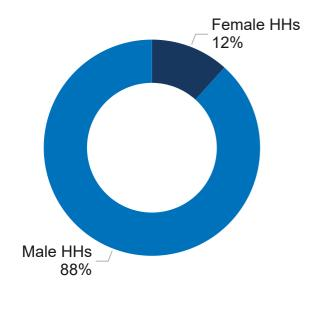
POPULATION (as of December 2024)

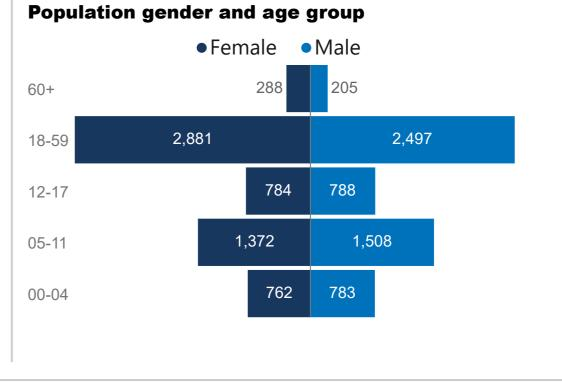
Key figures





Head of households by gender





Persons with specific needs



HEALTH

Key health facts and figures



0

of primary health care facilities in the camp



Access to health services within 5 KMs



Nearest public health facility to the camp **Darashakran public health centre**



No

Distance to the nearest public health facility



EDUCATION (Academic year: 2023-2024)

Primary school



of primary schools in the camp2Primary school has enough capacit



Primary school has enough capacity?



Secondary school

Distance to the nearest primary school outside of camp? (KM) **20**

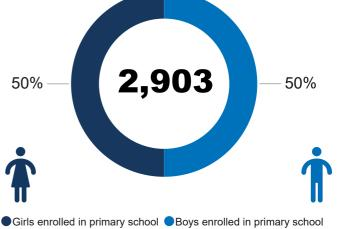
Solar system



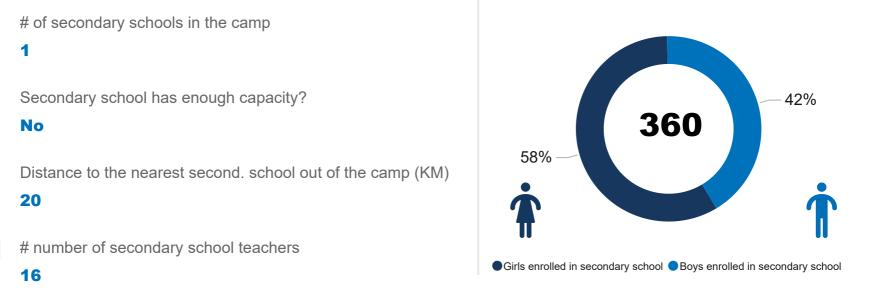
Total primary school teachers **116**

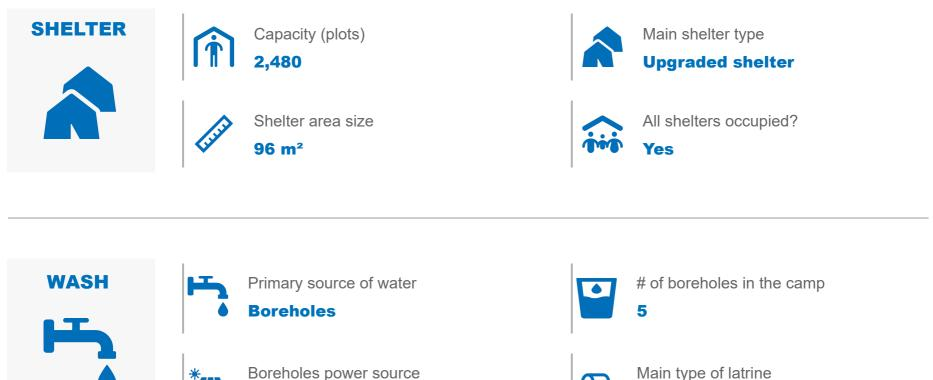


Children enrollment in primary school



Children enrollment in secondary school





0...

Source : UNHCR | EJCC | BCF

For more information Feedback Contact UNHCR Iraq IM Unit IRQBAGIM@unhcr.org and IRQERBIM@unhcr.org