

Camp background information

Kawergosk camp was established in August 2013 and hosts Syrian refugee families. Located within the Khabat district administration, the camp initially consisted of tents but underwent successive phases of shelter upgrades which culminated in 2019. This process symbolized a collective commitment to providing dignified living conditions for displaced populations while fostering community integration and resilience.



Key facts and figures



Households

UNHCR/EJCC (BCF) Camp management

Host community



Kawergosk sub-district Host community area name

Land details



Municipality



Inclusion in local development plan



200 km Nearest international border



15 August 2013 Establishment date

453,909 m² Camp area size



Sub-district Admin level of the area



🚓 Inclusion in local master plan Yes





POPULATION (as of December 2024)

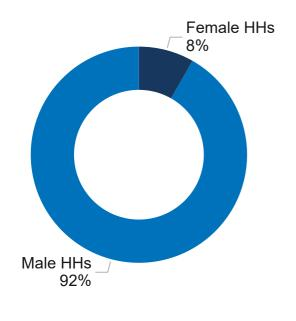
Key figures

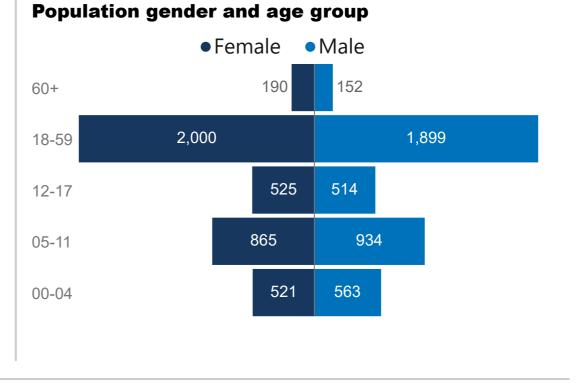






Head of households by gender





Persons with specific needs



HEALTH

Key health facts and figures



0

of primary health care facilities in the camp



Access to health services within 5 KMs Yes



Nearest public health facility to the camp Kawergosk public health centre



Distance to the nearest public health facility



EDUCATION (Academic year: 2023-2024)

Primary school



of primary schools in the camp 1

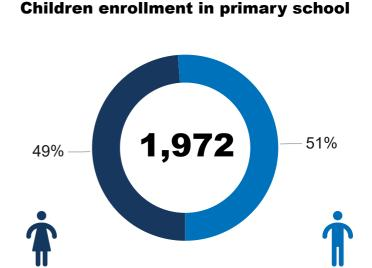


Primary school has enough capacity? No



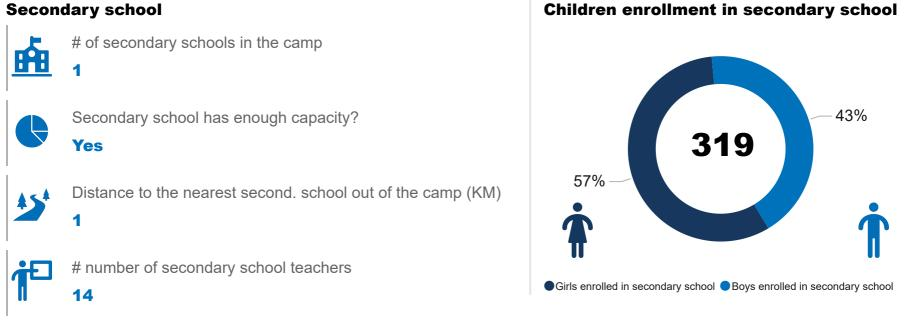
Distance to the nearest primary school outside of camp? (KM) 2

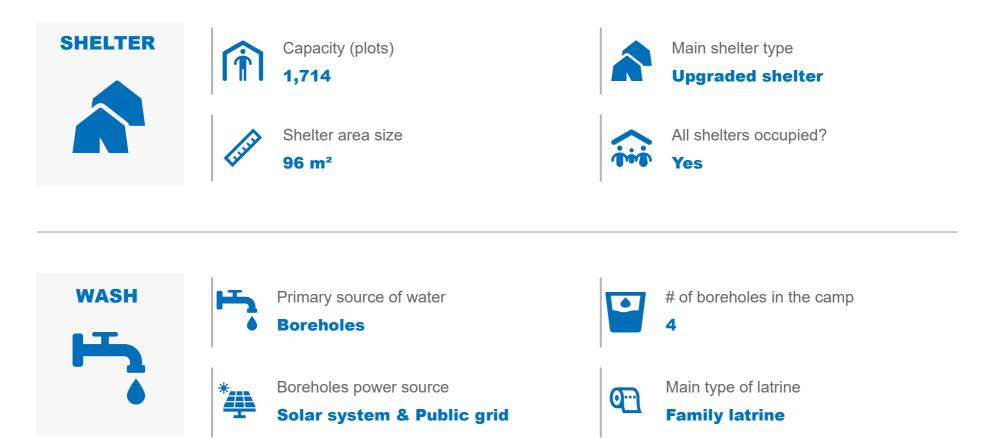
Total primary school teachers 109



Children enrollment in secondary school

●Girls enrolled in primary school ●Boys enrolled in primary school





For more information Feedback Contact UNHCR Iraq IM Unit IRQBAGIM@unhcr.org and IRQERBIM@unhcr.org