

## **Site profiles - Greece**

This document provides detailed information on sites in Greece to allow for better planning and to address gaps where highlighted. The data will be updated on a weekly basis. All sites are managed by the Greek authorities. Data has been collected from different sources, i.e. UNHCR, site managers, Police etc., and indicators are measured and based on the Sphere standards as outlined below. Data was collected using key informants at the site and direct observation. Population figures are based on estimations at site level.

#### FOOD

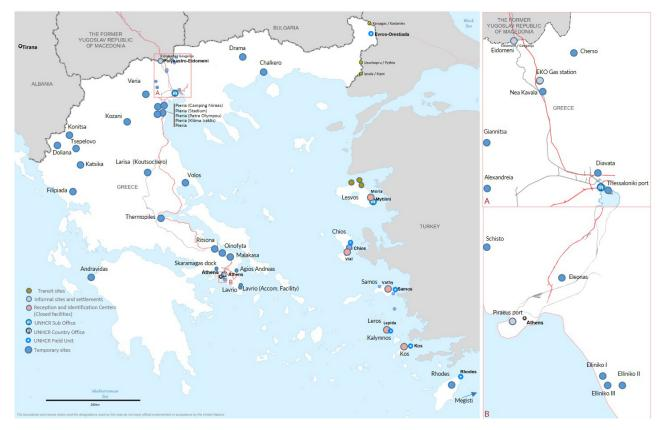
Frequency of meals: >= **3 meals per day** % Population covered by food distributions: **100%** 

#### **HEALTH**

Distance to nearest health facility: Available or less than 5km away

#### <u>WASH</u>

- 1 toilet per 20 individuals
- 1 shower per 50 individuals
- 1 water tap per 250 individuals
- 1 hygiene promoter per 1000 individuals



## **General overview**

#### Sites profiles – Greece

#### **Attica**

Agios Andreas Elliniko I (Hockey Stadium) Elliniko II (West / Olympic Arrivals) Elliniko III (Baseball Stadium) Eleonas Lavrio Piraeus Port Schisto Skaramangas dock Victoria square

#### Central Greece – Thessaly

<u>Thermopiles</u> <u>Larisa-Koutsochero</u> <u>Ritsona</u> <u>Volos</u>

#### **Central Macedonia**

Alexandreia Cherso Diavata Eidomeni EKO (Gas station) Giannitsa Nea Kavala Pieria (Petra Olympou) Pieria (Ktima Iraklis) Pieria (Stadium) Thessaloniki Port Veria (Armatolou Kokkinou)

#### Eastern Macedonia & Thrace

<u>Chalkero</u> <u>Drama</u>

#### **Epirus**

Doliana Filipiada Katsika loanninon Konitsa Tsepelovo

Western Greece – Peloponnese

<u>Andravidas</u>

Western Macedonia

Kozani (Leukovrisi Stadium)

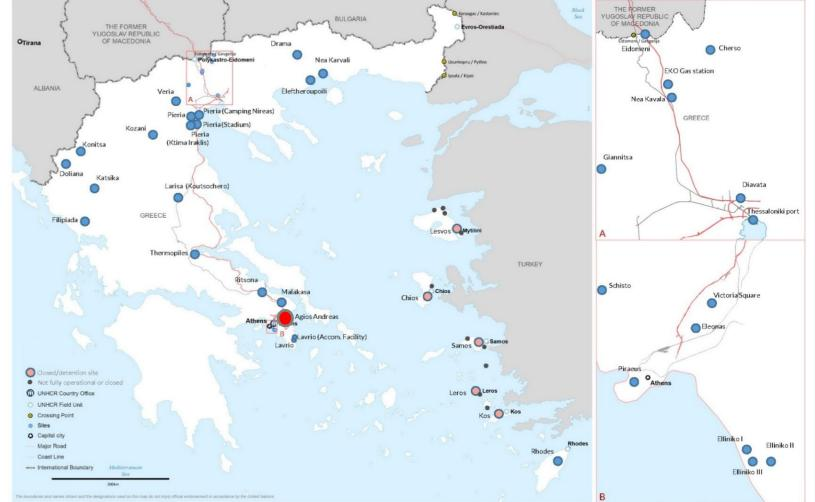
Site profiles - Attica

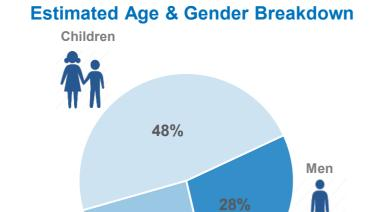


The UN Refugee Agency			Date last updated:	17/04/2016
	IN Refugee Agency	UNHCR Greece - Site Map	Lat: 38.063	Long: 23.9877
Type of site:	Emergency reception site	OTIrana ULGARIA UGOOSLAV REPUBLIC OF MACEDONIA Drama Drama Nea Karvali	Black Star	THE FORMER YUGOSLAV REPUBLIC OF MAGEDONIA Geomeni (Carella Eidomeni

Opening date:	08-Mar-16
Current capacity: Source: Government/Authorities	120
# People in site:	185
Source: Government Authorities/Army/Police	
Current site management:	Hellenic Army
Occupancy registration conducted by:	Hellenic Army
Electricity:	Available all day
Security provided by:	Hellenic Police
Coordination meeting conducted	Νο

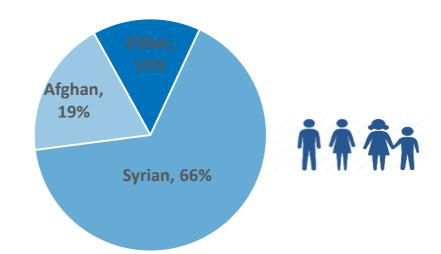
Women





24%

## **Estimated Nationality Breakdown**



## **SHELTER**

# Tents:	42
# Rub Halls:	0
# RHUs:	0
# Pre Fabs:	0
# people accommodated in buildings:	0

#### WATER, SANITATION & HYGIENE (WASH) Toiloter

l'ollets:	
# Toilets:	30
Toilets in separated area for women:	No

#### Other use:

# Tents:	0
# Rub Halls:	0
# RHUs:	0
# Pre Fabs:	0

## FOOD

Frequency of meals:

% Population covered by food distributions: Types of meals distributed:

Nutritional screening available:

Separate facilities for breastfeeding available: No

## HEALTH

Distance to nearest health facility:	1-5km away
MoH psychosocial programmes available:	No
Other psychosocial programmes available:	No
24x7 referral service in place:	Yes

## **PROTECTION**

Safe spaces for children:	No
Restoring family link services:	No
Legal counselling/information provision:	No
Tensions between communities in site:	Yes

## **Referral mechanism in place for:**

SGBV:	No
UASC:	No
Psychosocial support:	No
Other referral mechanism:	No

#### Showers: # Showers: 30 # Showers with hot water: 20 Showers in separated area for women: No **Other WASH facilities:** # Water tans: 10

# Hygiene promoters:	0
Oleaning of wash facilities ensured:	Partially
Garbage disposal/waste management organised:	Yes

## **COMMUNICATION WITH COMMUNITIES**

Availability of internet:	Wifi continuously
🔵 # Charging plugs available:	0
Two way communication system operational:	Νο
Information provision on:	
Health Services:	Νο
Relocation Procedures:	Νο
Asylum Procedures:	Νο
Food distributions:	Νο
Shelter allocation:	Νο
Media/Newspapers:	Νο
Restoring family links services:	Νο
UNHCR's services:	Yes
NGOs/Local Org services:	Νο

All sites are under the responsibility of the Greek authorities. The information as displayed in the site profile is collected on a weekly basis and based on information from different sources, i.e. site manager, Hellenic Police, UNHCR field teams. Please send any feedback to: Alexandra Barbara Krause <krause@unhcr.org> & loannis Papachristodoulou <papachri@unhcr.org>

3 times per day

Hot meals, **Sandwiches** 

100

No

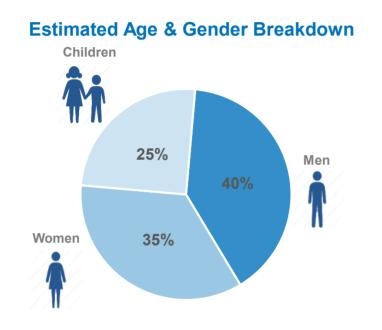


## Site Profile: Elliniko I (Hockey Stadium)

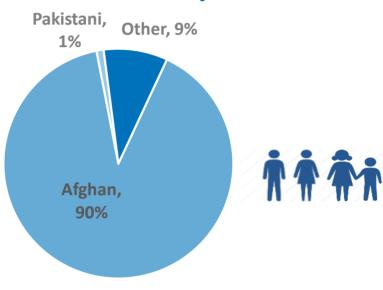
Date last updated: 30/03/2016

Type of site:	Emergency reception site
Opening date:	28/09/2015
Current capacity: Source: Government/Authorities	1400
# People in site:	1850
Source: Government Authorities/Army/Police	
Current site management:	Ministry for Migration Policy
Occupancy registration conducted by:	Site Manager
Electricity:	Available all day
Security provided by:	Hellenic Police
Coordination meeting conducted	Yes





## **Estimated Nationality Breakdown**



SHELTER For Accommodation:		WATER, SANITATION & HYGIENE (N Toilets:	VASH)
# Tents:	0	# Toilets:	48
# Rub Halls:	4	Toilets in separated area for women:	Yes
# RHUs:	0	·	
# Pre Fabs:	0	Showers:	
<pre># people accommodated in buildings:</pre>	600	# Showers:	12
		# Showers with hot water:	4
		Showers in separated area for women:	Yes
Other use:			
# Tents:	0	Other WASH facilities:	
# Rub Halls:	0	🔵 # Water taps:	38
# RHUs:	0	🔵 # Hygiene promoters:	0
# Pre Fabs:	3	Cleaning of wash facilities ensured:	Partially

#### 0

# Tents:	0
# Rub Halls:	0
# RHUs:	0
# Pre Fabs:	3

## FOOD

Frequency of meals: 3 times per day % Population covered by food distributions: 100 Types of meals distributed: Hot Meals, **Sandwiches** 

Nutritional screening available: No Separate facilities for breastfeeding available: No

## **HEALTH**

Distance to nearest health facility:	More than 5 km
MoH psychosocial programmes available:	No
Other psychosocial programmes available:	Yes
24x7 referral service in place:	Yes

## **PROTECTION**

Safe spaces for children:	Yes
Restoring family link services:	No
Legal counselling/information provision:	Yes
Tensions between communities in site:	Yes

## **Referral mechanism in place for:**

SGBV:	No
UASC:	No
Psychosocial support:	Yes
Other referral mechanism:	No

## **COMMUNICATION WITH COMMUNITIES**

Garbage disposal/waste management organised: Yes

Availability of internet:	Through 3G continuously
# Charging plugs available:	40
Two way communication system operational:	Νο
Information provision on:	
Health Services:	Νο
Relocation Procedures:	Yes
Asylum Procedures:	Yes
Food distributions:	Yes
Shelter allocation:	Νο
Media/Newspapers:	Νο

Restoring family links services: Yes **UNHCR's services**: Yes NGOs/Local Org services: Yes

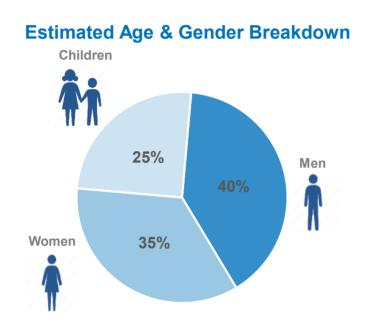


Source:

## Site Profile: Elliniko II (West / Olympic Arrivals)

#### Date last updated: 30/03/2016 The UN Refugee Agency **UNHCR Greece - Site Map** Lat: 37.899 23.722 Long: Type of site: **Emergency reception site** THE FORME BOSLAV REP Cherso **Opening date:** 25/02/2016 ALBANIA GREECE **Current capacity:** 1300 Giannitsa **Government/Authorities** 0 Diavata **#** People in site: 1531 0 Source: Government Authorities/Army/Police **Ministry for Migration Current site** Schisto Policy management: Occupancy **Volunteers Site** registration conducted Manager 0

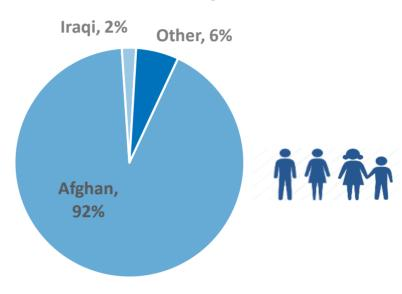
by: **Electricity:** Available all day Security provided by: **Hellenic Police** Coordination meeting conducted No



## **Estimated Nationality Breakdown**

os O

iniko II



		WATER, SANITATION & HYGIENE ( Toilets:	ION & HYGIENE (WASH)	
# Tents:	0	# Toilets:	26	
# Rub Halls:	0	Toilets in separated area for women:	Yes	
# RHUs:	0	-		
# Pre Fabs:	0	Showers:		
# people accommodated in buildings:	1531	# Showers:	8	

|--|--|

#### Other use:

0
0
0
0

## FOOD

- Frequency of meals: 3 times per day % Population covered by food distributions: 100 Types of meals distributed: Hot Meals, **Sandwiches** Nutritional screening available: No
- Separate facilities for breastfeeding available: No

## HEALTH

Distance to nearest health facility:	More than 5 km
MoH psychosocial programmes available:	No
Other psychosocial programmes available:	No
24x7 referral service in place:	Yes

## PROTECTION

Safe spaces for children:	No
Restoring family link services:	No
Legal counselling/information provision:	Yes
Tensions between communities in site:	Yes

#### **Referral mechanism in place for:**

SGBV:	No
UASC:	No
Psychosocial support:	No
Other referral mechanism:	No

# Showers:	8
# Showers with hot water:	0
Showers in separated area for women:	Yes
Other WASH facilities:	
# Water taps:	10

$\bigcirc$	# Hygiene promoters:	0
$\bigcirc$	Cleaning of wash facilities ensured:	Partially
$\bigcirc$	Garbage disposal/waste management organised:	Partially

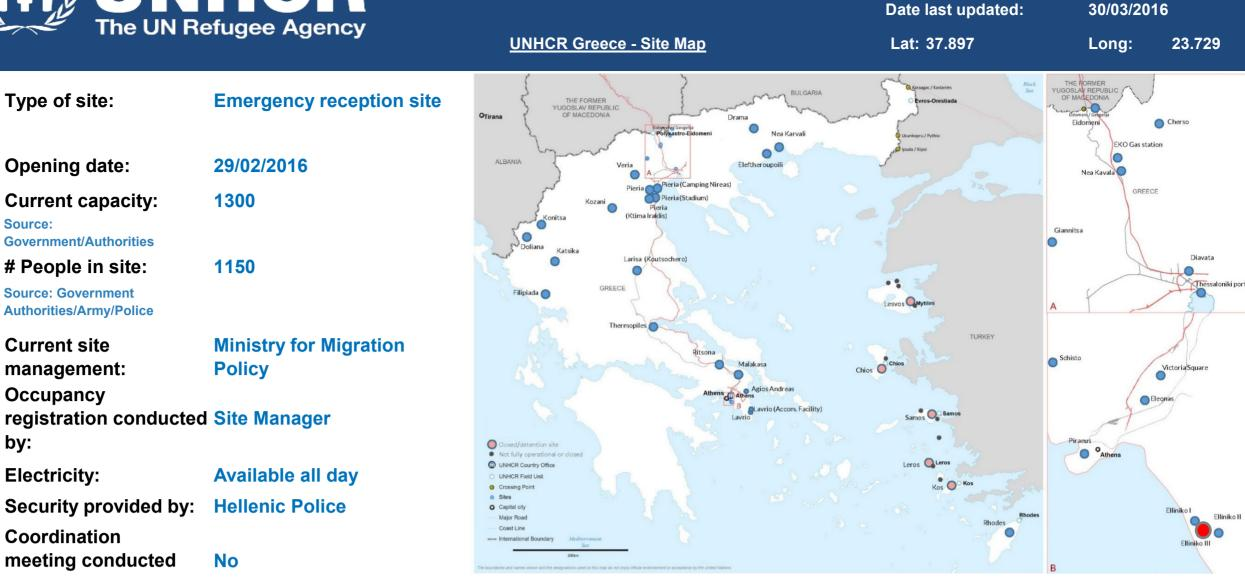
## **COMMUNICATION WITH COMMUNITIES**

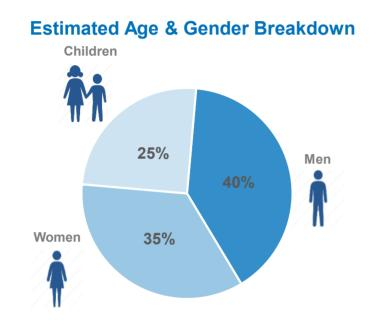
Availability of internet:	Through 3G continuously
# Charging plugs available:	30
Two way communication system operational:	Νο
Information provision on:	
Health Services:	Yes
Relocation Procedures:	Yes
Asylum Procedures:	Yes
Food distributions:	Yes

	Tes
Shelter allocation:	No
Media/Newspapers:	No
Restoring family links services:	Yes
UNHCR's services:	Yes
NGOs/Local Org services:	Yes

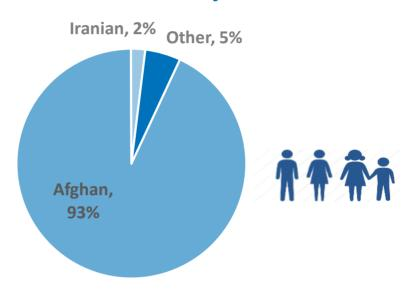


## Site Profile: Elliniko III (Baseball Stadium)





#### **Estimated Nationality Breakdown**



SHELTER		WATER, SANITATION & HYGIENE	(WASH)
For Accommodation:		Toilets:	-
# Tents:	143	🔵 # Toilets:	24
# Rub Halls:	0	Toilets in separated area for women:	Yes
# RHUs:	0		
# Pre Fabs:	0	Showers:	
# people accommodated in buildings:	0	# Showers:	37

" poopio	accommodated	in Sanange	•

#### Other use:

# Tents:	0
# Rub Halls:	0
# RHUs:	0
# Pre Fabs:	1

## FOOD

- Frequency of meals: 3 times per day % Population covered by food distributions: 100 Types of meals distributed: Hot Meals, **Sandwiches**
- Nutritional screening available: No Separate facilities for breastfeeding available: No

## HEALTH

Distance to nearest health facility:	More than 5 km
MoH psychosocial programmes available:	No
Other psychosocial programmes available:	No
24x7 referral service in place:	Yes

## PROTECTION

Safe spaces for children:	No
Restoring family link services:	No
Legal counselling/information provision:	Yes
Tensions between communities in site:	Unknown

## **Referral mechanism in place for:**

SGBV:	No
UASC:	No
Psychosocial support:	No
Other referral mechanism:	No

# Showers:	37
# Showers with hot water:	8
Showers in separated area for women:	Yes
Other WASH facilities:	
# Water taps:	24
# Hygiene promoters:	0

Cleaning of wash facilities ensured: **Partially** Garbage disposal/waste management organised: Yes

## **COMMUNICATION WITH COMMUNITIES**

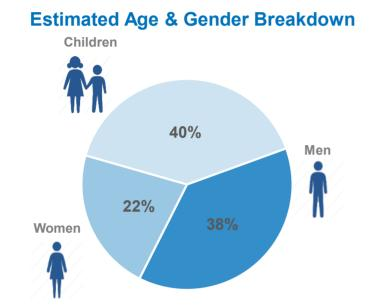
Availability of internet:	Through 3G continuously
# Charging plugs available:	32
Two way communication system operational:	Νο
Information provision on:	
Health Services:	Yes
Relocation Procedures:	Yes
Asylum Procedures:	Yes
Food distributions:	No
Shelter allocation:	Νο

Media/Newspapers: No Restoring family links services: Yes UNHCR's services: Yes NGOs/Local Org services: Yes



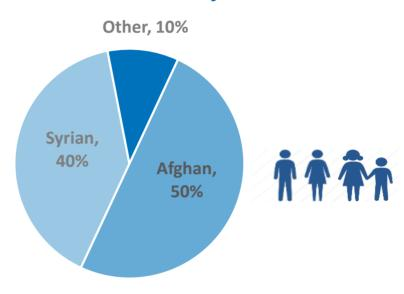
meeting conducted

		rome: Eleonas	Dete lest un dete du	20/02/2040
	efugee Agency		Date last updated:	30/03/2016
		UNHCR Greece - Site Map	Lat: 37.982	Long: 23.699
Type of site:	Emergency reception site	OTirana THE FORMER YUGOSIAV REPUBLIC OF MACEDONIA Polysastro-Edomeni Nea Karvali	VUGOSL OF M/ Or Subancer / Autometer OF M/ Utankopru / Pythio	AV REPUBLIC CEDONIA CEDONIA domeni domeni EKO Gas station
Opening date:	16/08/2015	ALBANIA Veria A Elefther oupoili	A Start Conta / Kipol	Nea Kavala
Current capacity: Source:	700	Pieria Pieria (Stadium) Pieria Kozani Pieria (Ktima Iraklis)	Giannits	GREECE
Government/Authorities # People in site: Source: Government	712	Filipiada GREECE	•••	Diavata
Authorities/Army/Police		Thermopiles	Lesvos Myslini A	t - 37
Current site management:	First Reception Service	Ritsona Malakasa Chios	Chios	VictoriaSquare
Occupancy registration conducted by:	First Reception Service Site Manager	Attens Agios Andreas Attens B B Lavrio (Accom. Facility) Lavrio	Samos Samos	Begrias
Electricity:	Available all day	Not fully operations or dosed     UNHCR Country Office     UNHCR Field Unit     Crossing Point	Leros Leros	
Security provided by:	Hellenic Police	Sites     Capital city     Major Road	Phodes	Elliniko I Elliniko I
Coordination		Coast Line Coast Line Sea	Modes	Elliniko III



No

## **Estimated Nationality Breakdown**



SHELTER		WATER, SANITATION & HYGIENE	(WASH)
For Accommodation:		Toilets:	
# Tents:	0	# Toilets:	84
# Rub Halls:	0	Toilets in separated area for women:	No
# RHUs:	0		
# Pre Fabs:	84	Showers:	
# people accommodated in buildings:	0	# Showers:	84

# people accommodated in buildings:	0
-------------------------------------	---

#### Other use:

# Tents:	0
# Rub Halls:	0
# RHUs:	0
# Pre Fabs:	0

## FOOD

- Frequency of meals: 3 times per day % Population covered by food distributions: 100 Types of meals distributed: Hot Meals, **Sandwiches**
- Nutritional screening available: No Separate facilities for breastfeeding available: Yes

## **HEALTH**

Distance to nearest health facility:	On site
MoH psychosocial programmes available:	No
Other psychosocial programmes available:	Yes
24x7 referral service in place:	Yes

## **PROTECTION**

Safe spaces for children:	Yes
Restoring family link services:	No
Legal counselling/information provision:	Yes
Tensions between communities in site:	No

## **Referral mechanism in place for:**

SGBV:	Yes
UASC:	Yes
Psychosocial support:	Yes
Other referral mechanism:	No

# Showers:	84
# Showers with hot water:	84
Showers in separated area for women:	No

## **Other WASH facilities:**

🔵 # Water taps:	84
🔵 # Hygiene promoters:	0
Cleaning of wash facilities ensured:	Yes
Garbage disposal/waste management organised:	Yes

## **COMMUNICATION WITH COMMUNITIES**

Availability of internet:	Wifi continuously
# Charging plugs available:	84
Two way communication system operational:	Νο
Information provision on:	
Health Services:	Yes
Relocation Procedures:	Yes
Asylum Procedures:	Yes
Food distributions:	Yes
Shelter allocation:	Yes
Media/Newspapers:	No
Restoring family links services:	Yes

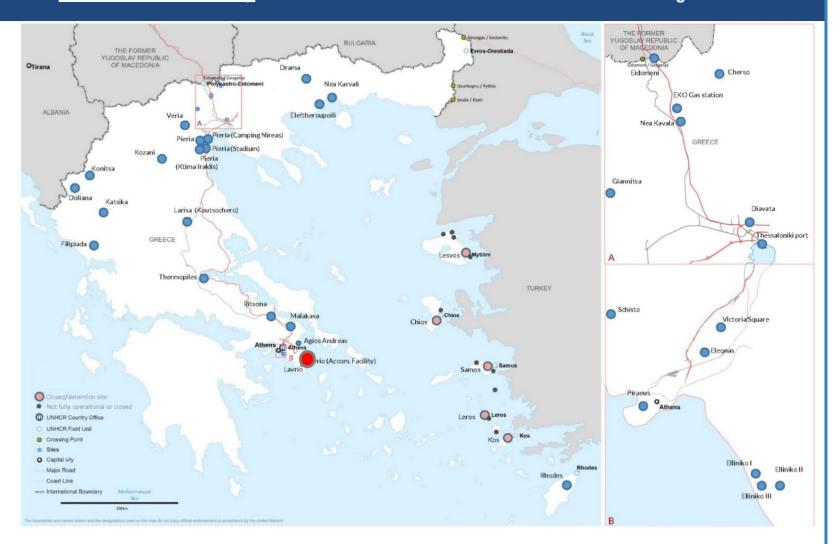
UNHCR's services: Yes NGOs/Local Org services: Yes

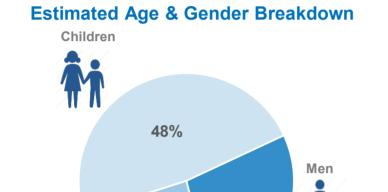


## Site Profile: Lavrio

Date last updated: 17/04/2016 ICY <u>UNHCR Greece - Site Map</u> Lat: 37.703 Long: 24.0335

Type of site:	Emergency reception site
Opening date:	14/03/2016
Current capacity: Source: Government/Authorities	400
	395
# People in site: Source: Government Authorities/Army/Police	395
Current site management:	Hellenic Navy
Occupancy registration conducted by:	No registration
Electricity:	Available all day
Security provided by:	Hellenic Police
Coordination meeting conducted	Νο





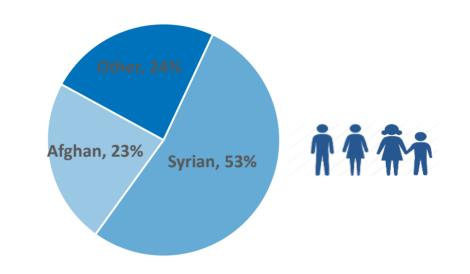
24%

28%

Π

0 0 0

## **Estimated Nationality Breakdown**



\*During site profiling nationality breakdown was not available. Above corresponding figures of total estimated arrivals during March, are presented.

## WATER, SANITATION & HYGIENE (WASH)

Toilets:	
🔵 # Toilets:	20
Toilets in separated area for women:	Νο
-	

# SHELTER

For Accommodation:	
# Tents:	

# Rub Halls:	
# RHUs:	

Women

(

# Pre Fabs:	67
# people accommodated in buildings:	

#### Other use:

# Tents:	0
# Rub Halls:	0
# RHUs:	0
# Pre Fabs:	0

## FOOD

Frequency of meals: % Population covered by food distributions:	3 times per day 100
Types of meals distributed:	Hot meals, Sandwiches
Nutritional screening available:	No
Separate facilities for breastfeeding available:	Νο

## HEALTH

Distance to nearest health facility:	1-5km away
MoH psychosocial programmes available:	No
Other psychosocial programmes available:	No
24x7 referral service in place:	Yes

## PROTECTION

Safe spaces for children:	No
Restoring family link services:	No
Legal counselling/information provision:	No
Tensions between communities in site:	Yes

## **Referral mechanism in place for:**

SGBV:	No	
UASC:	No	
Psychosocial support:	No	
Other referral mechanism:	No	

Showers:	
🔵 # Showers:	30
# Showers with hot water:	0
Showers in separated area for women:	Yes
Other WASH facilities:	
🔴 # Water taps:	0
# Hygiene promoters:	0

Cleaning of wash facilities ensured: Partially

Garbage disposal/waste management organised: Yes

## **COMMUNICATION WITH COMMUNITIES**

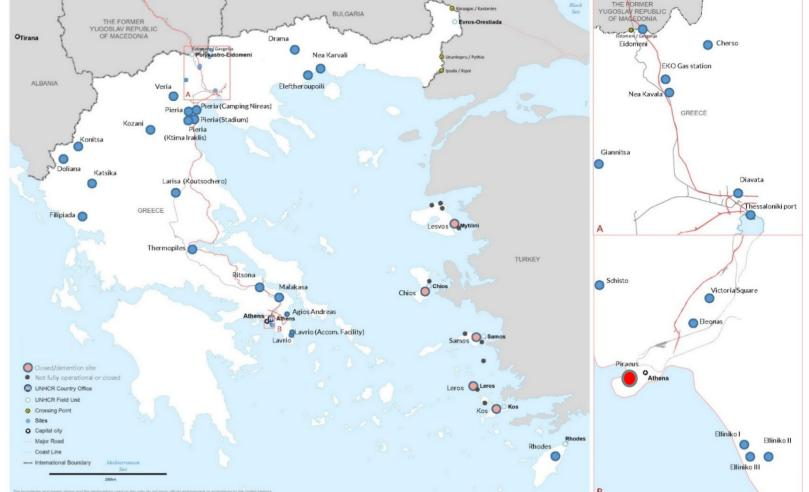
Availability of internet:	Occasional access
🔵 # Charging plugs available:	0
Two way communication system operational:	Νο
Information provision on:	
Health Services:	Νο
Relocation Procedures:	Yes
Asylum Procedures:	Yes
Food distributions:	Νο
Shelter allocation:	Νο
Media/Newspapers:	Νο
Restoring family links services:	Νο
UNHCR's services:	Νο
NGOs/Local Org services:	Νο



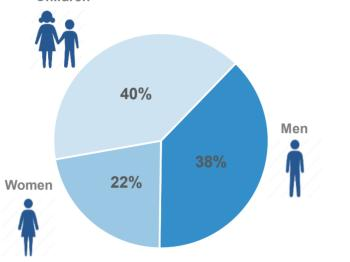
Site Profile:	Piraeus	Port
---------------	---------	------

The UN Refugee Agency		Date last updated: 14/04/2016		14/04/2016
	IN Refugee Agency	UNHCR Greece - Site Map	Lat: 37.950	Long: 23.6107
Type of site:	Informal site	THE FORMER YUGOSLAV REPUBLIC	C. Reragec / Kastanies Black Sour Evros-Orestiada	THE FORMER YUGOSLAY REPUBLIC OF MAGEDONIA

Opening date:	Not available
Current capacity:	0
Source: Government/Authorities	
# People in site:	3,770
Source: Government Authorities/Army/Police	
Current site	Volunteers
management:	Volunteers
Occupancy	
registration conducted	Not available
by:	
Electricity:	Available all day
Security provided by:	Port Authorities
Coordination	
meeting conducted	No







0 2 0

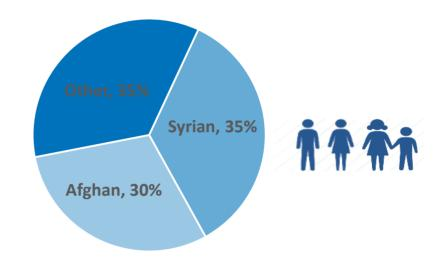
\*During site profiling age/gender breakdown was not available. Above corresponding figures of total estimated arrivals during March, are presented.

## **SHELTER**

For Accommodation:
--------------------

# Tents:		
# Rub Halls:		
# RHUs:		

**Estimated Nationality Breakdown** 



# WATER, SANITATION & HYGIENE (WASH)

Toilets:	
🥏 # Toilets:	50
Toilets in separated area for women:	Yes

12

12

Yes

# Pre Fabs:	0
# people accommodated in buildings:	0

#### Other use:

0
0
0
0

## FOOD

Frequency of meals:	3 times per day
% Population covered by food distributions:	100
Types of meals distributed:	Dry food, Hot
21	Meals,
Nutritional screening available:	Sandwiches No

Separate facilities for breastfeeding available: No

## HEALTH

Distance to nearest health facility:	On site
MoH psychosocial programmes available:	No
Other psychosocial programmes available:	No
24x7 referral service in place:	Yes

## PROTECTION

Safe spaces for children:	Νο
Restoring family link services:	Unknown
Legal counselling/information provision:	No
Tensions between communities in site:	Yes

#### **Referral mechanism in place for:**

SGBV:	No
UASC:	No
Psychosocial support:	No
Other referral mechanism:	No

## Showers: # Showers: # Showers with hot water: Showers in separated area for women:

## **Other WASH facilities:**

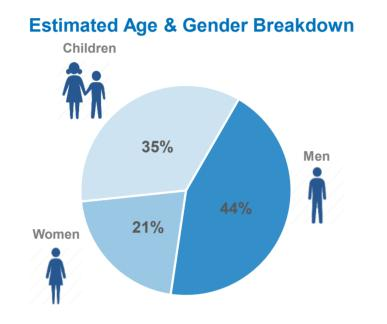
🔵 # Water taps:	0
🔵 # Hygiene promoters:	0
Oleaning of wash facilities ensured:	Partially
Garbage disposal/waste management organised:	Yes

## **COMMUNICATION WITH COMMUNITIES**

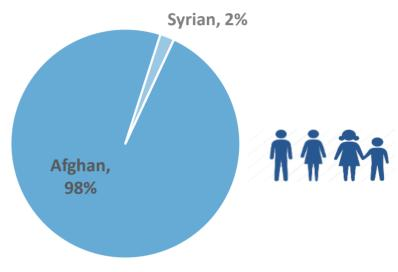
Availability of internet:	Through 3G continuously
# Charging plugs available:	100
Two way communication system operational:	Νο
Information provision on:	
Health Services:	Νο
Relocation Procedures:	Yes
Asylum Procedures:	Yes
Food distributions:	Yes
Shelter allocation:	No
Media/Newspapers:	No
Restoring family links services:	Νο
UNHCR's services:	Yes
NGOs/Local Org services:	Yes



The UN Re	efugee Agency	UNHCR Greece - Site Map	Date last updated: Lat: 37.979	30/03/2016 Long: 23.594
Type of site:	Emergency reception site	CTirana	mil Bird	THE FORMER VIGOSLAV REPUBLIC OF MAGEDONIA Eldomeni Eidomeni
Opening date:	22/02/2016	ALBANIA Veria	Provide / Kipol	EKO Gas station Nea Kavala
Current capacity: Source: Government/Authorities	2000	Kozani Kozani Doliana Katsika		GREECE
# People in site:	1950	Larisa (Koutsochero)	4	Diavata
Source: Government Authorities/Army/Police		Filipiada GREECE		Thessaloniki port
Current site	First Reception	Ritsona	TURKEY	A
management:	Service	Malakasa Chior	Chios	Schisto Victoria Square
Occupancy registration conducted by:	First Reception Service	Athens Acios Andreas Athens Acios Andreas B Carrio (Accom, Facility) Lavrio	Samos Samos	Piraeus <sup>•</sup> <sup>•</sup> <sup>•</sup> <sup>•</sup> <sup>•</sup> <sup>•</sup> <sup>•</sup> <sup>•</sup> <sup>•</sup> <sup>•</sup>
Electricity:	Available all day	UNHCR Country Office     UNHCR Field Unit     Crossing Point	Leros Leros	
Security provided by: Coordination	Hellenic Army	Stes     Coattaining Ford     Capital city     Major Road     Coast Line	Rhodes	Elliniko I Elliniko II
meeting conducted	Yes	Sea 200m The boundaries and names shown and the designations used on this map do not imply official endorsement or acceptance by the Unded Hadons.	E C C	3



## **Estimated Nationality Breakdown**



WATER, SANITATION & HYGIEI	
Toilets:	( - )
	50
# Toilets:	50

## **SHELTER**

For	Accommodation:	

# Tents:	144
# Rub Halls:	3
# RHUs:	0
# Pre Fabs:	0
# people accommodated in buildings:	250

50

#### Other use:

0
0
0
1

## FOOD

Frequency of meals:	3 times per day
% Population covered by food distributions:	100
Types of meals distributed:	Hot Meals,
	Sandwiches,
	Other
Nutritional screening available:	Νο

Separate facilities for breastfeeding available: No

## **HEALTH**

Distance to nearest health facility:	On site
MoH psychosocial programmes available:	No
Other psychosocial programmes available:	No
24x7 referral service in place:	Yes

## **PROTECTION**

Safe spaces for children:	Yes
Restoring family link services:	Yes
Legal counselling/information provision:	Yes
Tensions between communities in site:	No

## **Referral mechanism in place for:**

SGBV:	No
UASC:	Yes
Psychosocial support:	No
Other referral mechanism:	No

# Showers:	50
# Showers with hot water:	50
Showers in separated area for women:	Yes

## **Other WASH facilities:**

🔵 # Water taps:	35
# Hygiene promoters:	0
Cleaning of wash facilities ensured:	Yes
Garbage disposal/waste management organised:	Yes

## **COMMUNICATION WITH COMMUNITIES**

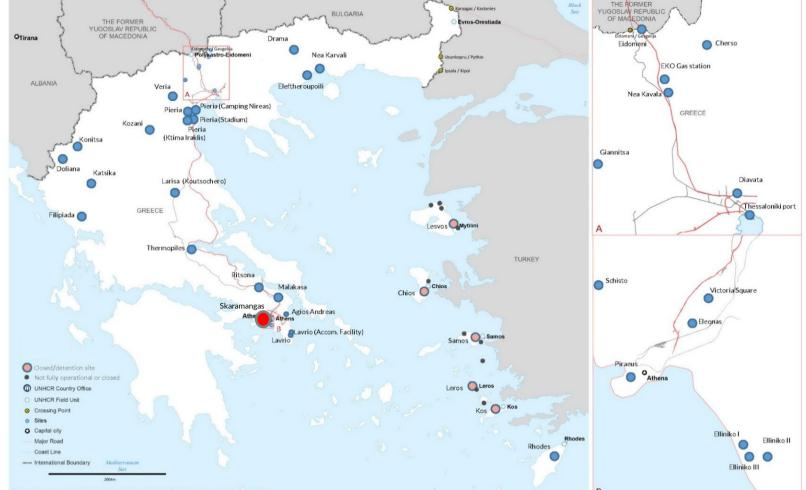
Availability of internet:	Through 3G continuously
# Charging plugs available:	100
Two way communication system operational:	Νο
Information provision on:	
Health Services:	No

Relocation Procedures:	Yes
Asylum Procedures:	Yes
Food distributions:	Yes
Shelter allocation:	No
Media/Newspapers:	No
Restoring family links services:	Yes
UNHCR's services:	Yes
NGOs/Local Org services:	Yes

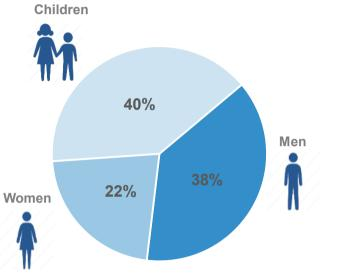


The UN Refugee Agency			Date last updated:	20-04-2016
	IN Relugee Agency	UNHCR Greece - Site Map	Lat: 37.962	Long: 23.5604
Type of site:	Emergency reception site	THE FORMER YUGOSLAV REPUBLIC	Karangor / Kastanies Evros-Orestiada	THE PORMER YUGOSLAV REPUBLIC OF MAREDONIA

Opening date:	Not available
Current capacity: Source: Government/Authorities	1,600
# People in site:	1,642
Source: Government Authorities/Army/Police	
Current site management: Occupancy	Hellenic Navy
registration conducted by:	No registration
Electricity:	Available all day
Security provided by:	Hellenic Police
Coordination meeting conducted	Yes







\*During site profiling age/gender breakdown was not available. Above corresponding figures of total estimated arrivals during March, are presented.

0

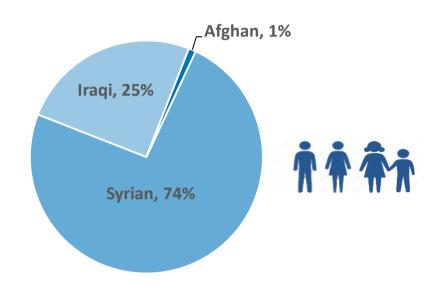
0

0

## **SHELTER**

# Tents:		
# Rub Halls:		
# RHUs:		

## **Estimated Nationality Breakdown**



#### WATER, SANITATION & HYGIENE (WASH) Toilote

l'ollets:	
# Toilets:	218
Toilets in separated area for women:	No

# Pre Fabs:	218
# people accommodated in buildings:	0

#### Other use:

# Tents:	0
# Rub Halls:	3
# RHUs:	0
# Pre Fabs:	10

## FOOD

<ul> <li>Frequency of meals:</li> <li>% Population covered by food distributions:</li> </ul>	3 times per day 100
Types of meals distributed:	Dry food, Hot meals
<ul> <li>Nutritional screening available:</li> <li>Separate facilities for breastfeeding available:</li> </ul>	No Yes

## HEALTH

Distance to nearest health facility:	On site
MoH psychosocial programmes available:	Νο
Other psychosocial programmes available:	Νο
24x7 referral service in place:	Yes

## **PROTECTION**

Safe spaces for children:	No
Restoring family link services:	No
Legal counselling/information provision:	Yes
Tensions between communities in site:	No

#### **Referral mechanism in place for:**

SGBV:	No
UASC:	No
Psychosocial support:	No
Other referral mechanism:	No

#### Showers: - # Showara

# Showers:	218
# Showers with hot water:	218
Showers in separated area for women:	No
Other WASH facilities:	
🔴 # Water taps:	0
# Hygiene promoters:	0

- Cleaning of wash facilities ensured: Yes
- Garbage disposal/waste management organised: Yes

## COMMUNICATION WITH COMMUNITIES

	E3
Availability of internet:	Through 3G continuously
# Charging plugs available:	436
Two way communication system operational:	Νο
Information provision on:	
Health Services:	Νο
Relocation Procedures:	Yes
Asylum Procedures:	Yes
Food distributions:	Yes
Shelter allocation:	Yes
🔴 Media/Newspapers:	Νο
Restoring family links services:	Νο
	Vee

UNHCR's services: Yes NGOs/Local Org services: Yes



0

Yes

Type of site:

**Opening date:** 

Source:

**Current capacity:** 

**Government/Authorities** 

**#** People in site:

Source: Government Authorities/Army/Police

**Current site** 

Occupancy

**Electricity:** 

Coordination

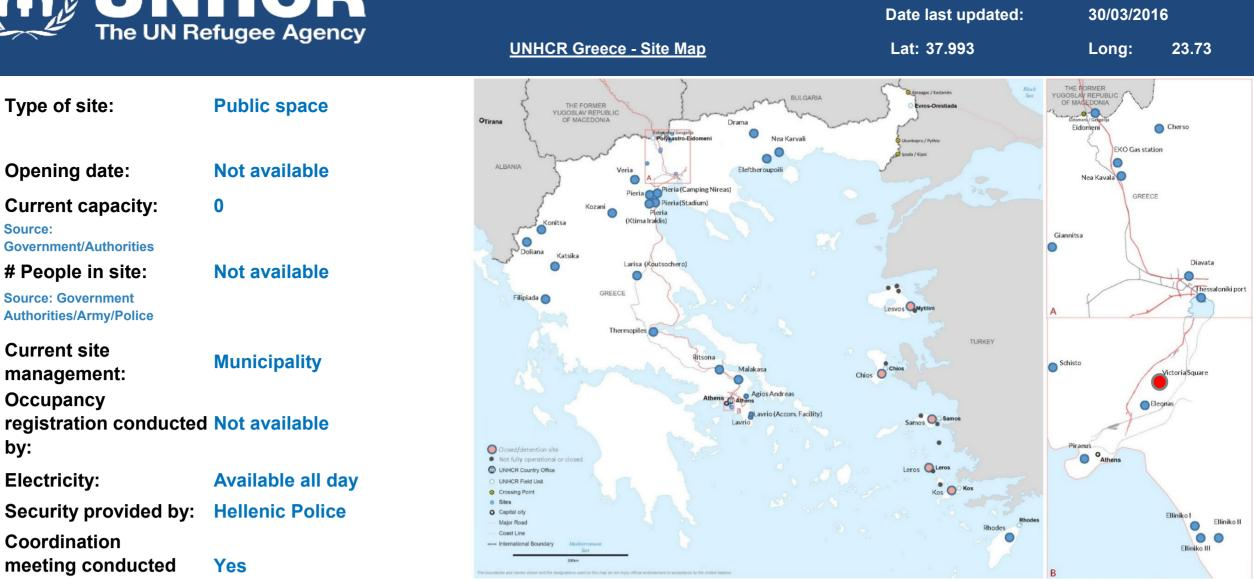
Security provided by:

meeting conducted

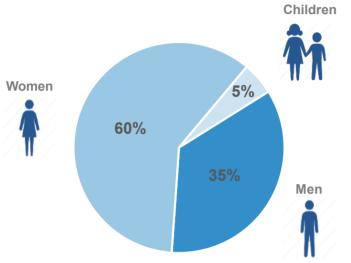
by:

management:

## Site Profile: Victoria square

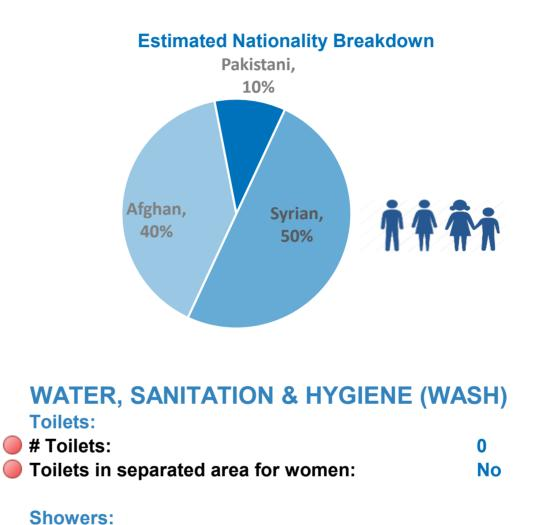






0

0 0 0



## **SHELTER**

For Accommodation:	
# Tents:	
# Rub Halls:	
# RHUs:	
# Pre Fabs:	
# people accommodated in buildings:	

# people accommodated in buildings:	0
-------------------------------------	---

#### Other use:

# Tents:	0
# Rub Halls:	0
# RHUs:	0
# Pre Fabs:	0

## FOOD

Frequency of meals:	None
% Population covered by food distributions:	0
Types of meals distributed:	other

Nutritional screening available: No Separate facilities for breastfeeding available: Yes

## HEALTH

Distance to nearest health facility:	Less than 1km
MoH psychosocial programmes available:	Νο
Other psychosocial programmes available:	Yes
24x7 referral service in place:	No

## PROTECTION

Safe spaces for children:	Yes
Restoring family link services:	Yes
Legal counselling/information provision:	No
Tensions between communities in site:	No

## **Referral mechanism in place for:**

SGBV:	Yes
UASC:	Yes
Psychosocial support:	Yes
Other referral mechanism:	No

# Showers:	0
# Showers with hot water:	0
Showers in separated area for women:	No

## **Other WASH facilities:**

# Water taps:	0
# Hygiene promoters:	0
Cleaning of wash facilities ensured:	No
Garbage disposal/waste management organised:	Yes

## **COMMUNICATION WITH COMMUNITIES**

Availability of internet:

#### Unknown

# Charging plugs available:	0
Two way communication system operational:	No

## Information provision on:

Health Services:	Yes
Relocation Procedures:	No
Asylum Procedures:	No
Food distributions:	No
Shelter allocation:	Yes
Media/Newspapers:	No
Restoring family links services:	No
UNHCR's services:	Yes
NGOs/Local Org services:	Yes

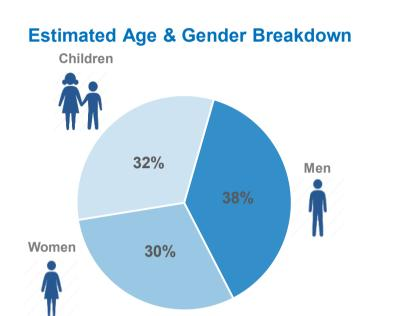
Site profiles - Central Greece/Thessaly



# Site Profile: Thermopyle

		Date last updated:	14/04/2016	
The UN Refugee Agency	UNHCR Greece - Site Map	Lat: 38.794	Long:	22.5277

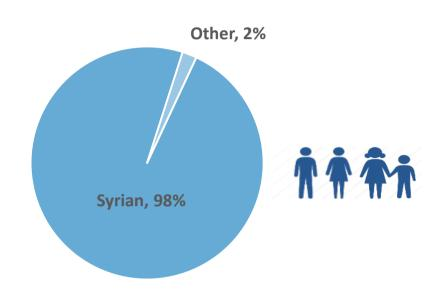
Type of site:	Emergency reception site
Opening date:	03-Mar-16
Current capacity: Source: Government/Authorities	400
# People in site:	290
Source: Government Authorities/Army/Police	
Current site management: Occupancy	Perfecture of Stereas Elladas
registration conducted	Hellenic Police
Electricity:	Available all day
Security provided by:	Private security
Coordination meeting conducted	Yes



0 0

## THE FORMER JGOSLAV REPU OF MACEDONI Cherso Nea Karva 00 O Gas statio ALBANIA GREECE Giannitsa 0 Diavata Larisa Schisto Samos Os 0 0 1 UNHCR Country Office UNHCR Field Un Kos O Elliniko II 0 0

#### **Estimated Nationality Breakdown**



#### WATER, SANITATION & HYGIENE (WASH) **Toilets:** # Toilets: 0

# Toilets:	40
Toilets in separated area for women:	Yes

# **SHELTER**

## For Accommodation:

# Tents:	
# Rub Halls:	
# RHUs:	

# Pre Fabs:	0
<pre># people accommodated in buildings:</pre>	290

#### Other use:

# Tents:	0
# Rub Halls:	2
# RHUs:	0
# Pre Fabs:	0

## FOOD

- Frequency of meals: 3 times per day % Population covered by food distributions: 100 Types of meals distributed: Hot meals, **Sandwiches**
- Nutritional screening available: No
- Separate facilities for breastfeeding available: No

## HEALTH

Distance to nearest health facility:	On site
MoH psychosocial programmes available:	Νο
Other psychosocial programmes available:	Νο
24x7 referral service in place:	Yes

## PROTECTION

Safe spaces for children:	Yes
Restoring family link services:	No
Legal counselling/information provision:	No
Tensions between communities in site:	No

## **Referral mechanism in place for:**

SGBV:	No
UASC:	No
Psychosocial support:	No
Other referral mechanism:	No

#### Showers: # Showers:

# Showers with hot water: **40** Showers in separated area for women: Yes

**40** 

**Other WASH facilities:** 

🔵 # Water taps:	40
🔵 # Hygiene promoters:	0
Cleaning of wash facilities ensured:	Yes
Garbage disposal/waste management organised:	Yes

## **COMMUNICATION WITH COMMUNITIES**

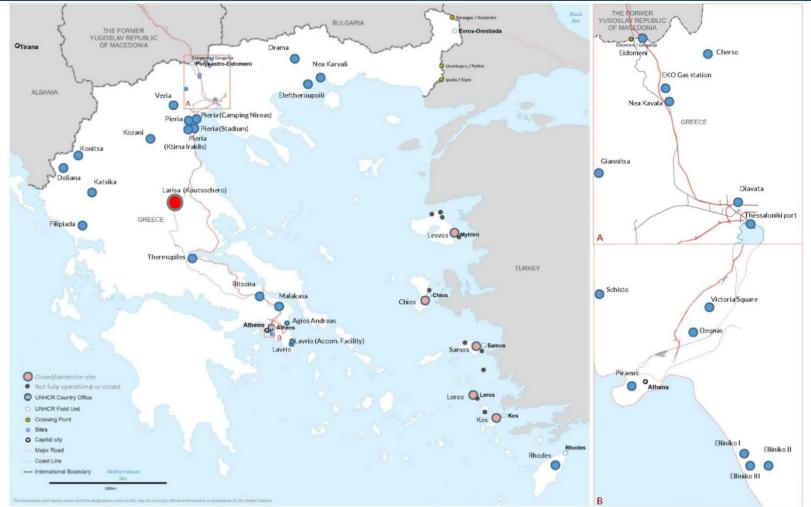
Availability of internet:	Occasional access
# Charging plugs available:	350
Two way communication system operational:	Νο
Information provision on:	
Health Services:	Νο
Relocation Procedures:	Yes
Asylum Procedures:	Yes
Food distributions:	Νο

- Shelter allocation: No Media/Newspapers: No Restoring family links services: No UNHCR's services: Yes
- NGOs/Local Org services: No

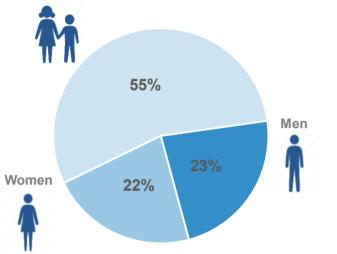


The UN Refugee Agency			Date last updated:	14/04/2016
	The UN Relugee Agency	UNHCR Greece - Site Map	Lat: 39.615	Long: 22.248
Type of sit	te: Emergency reception site	OTirana	Corragec / Kostanies	THE RORMER YUGOSLAV REPUBLIC OF MAGEDONIA OF MAGEDONIA Eldomeni Carenja Eldomeni Cherso

Opening date:	20-Mar-16
Current capacity: Source: Government/Authorities	1,500
# People in site: Source: Government Authorities/Army/Police	809
Current site management:	Hellenic Army
Occupancy registration conducted by:	Hellenic Army
Electricity:	Available all day
Security provided by:	Hellenic Police
Coordination meeting conducted	Νο





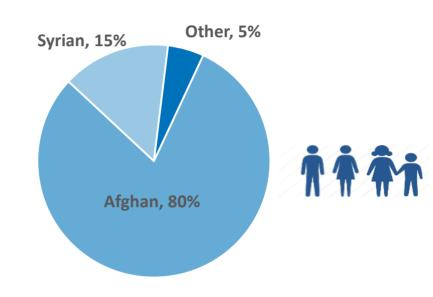


460

0

0

## **Estimated Nationality Breakdown**



# **SHELTER**

Eor	Accommodatio	
гог	Accommodalio	

# Tents:		
# Rub Halls:		
# RHUs:		

## WATER, SANITATION & HYGIENE (WASH) Toilets:

Tonets.	
# Toilets:	47
Toilets in separated area for women:	No

S	in	separated	area	for women:	
---	----	-----------	------	------------	--

# Pre Fabs:	0
# people accommodated in buildings:	0

#### **Other use:**

# Tents:	10
# Rub Halls:	3
# RHUs:	8
# Pre Fabs:	2

## FOOD

Frequency of meals:	Twice per day
% Population covered by food distributions:	100
Types of meals distributed:	Hot meals, Sandwiches
Nutritional screening available:	No

Separate facilities for breastfeeding available: Yes

## HEALTH

Distance to nearest health facility:	On site
MoH psychosocial programmes available:	No
Other psychosocial programmes available:	No
24x7 referral service in place:	Yes

## PROTECTION

Safe spaces for children:	No
Restoring family link services:	No
Legal counselling/information provision:	No
Tensions between communities in site:	Yes

#### **Referral mechanism in place for:**

SGBV:	No
UASC:	No
Psychosocial support:	No
Other referral mechanism:	No

#### Showers: 30 # Showers: # Showers with hot water: 20

Showers in separated area for women: No

#### **Other WASH facilities:**

# Water taps:	52
# Hygiene promoters:	0
Cleaning of wash facilities ensured:	Yes
Garbage disposal/waste management organised:	Yes

## **COMMUNICATION WITH COMMUNITIES**

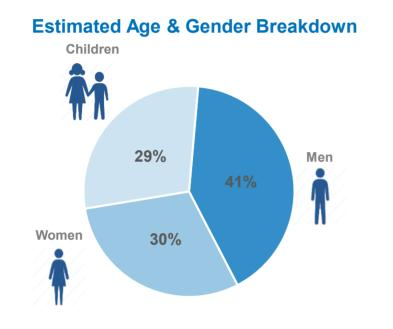
Availability of internet:	Wifi continuously
# Charging plugs available:	50
Two way communication system operational:	Νο
Information provision on:	
Health Services:	Νο
Relocation Procedures:	Νο
Asylum Procedures:	Νο
Food distributions:	Νο
Shelter allocation:	Νο
Media/Newspapers:	Νο
Restoring family links services:	Νο
UNHCR's services:	Yes
NGOs/Local Org sorvices;	Voc

NGOs/Local Org services: Yes

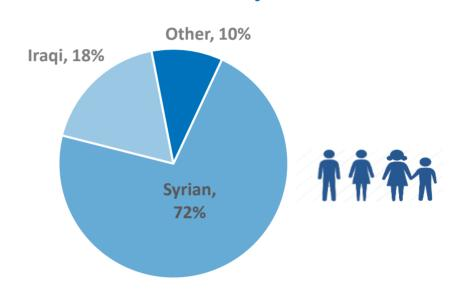


## Site Profile: Ritsona





#### **Estimated Nationality Breakdown**



SHELTER		WATER, SANITATION & HYGIENE	(WASH)
For Accommodation:		Toilets:	
# Tents:	138	🔵 # Toilets:	40
# Rub Halls:	0	Toilets in separated area for women:	No
# RHUs:	0	-	
# Pre Fabs:	0	Showers:	
# people accommodated in buildings:	0	# Showers:	10

## S

" poopio	uniger 🗸

#### Other use:

3
0
0
0

## FOOD

Frequency of meals:

3 times per day

% Population covered by food distributions: 100 Types of meals distributed:

Other

Nutritional screening available: Unknown Separate facilities for breastfeeding available: Unknown

## HEALTH

Distance to nearest health facility: More than 5 km MoH psychosocial programmes available: No Other psychosocial programmes available: Unknown 24x7 referral service in place: Unknown

## PROTECTION

Νο
Νο
Yes
Unknown

#### **Referral mechanism in place for:**

SGBV:	No
UASC:	No
Psychosocial support:	No
Other referral mechanism:	No

# Showers:	10
# Showers with hot water:	3
Showers in separated area for women:	Νο
Other WASH facilities:	
🔵 # Water taps:	0
# Hygiene promoters:	0
Cleaning of wash facilities ensured:	Unknown

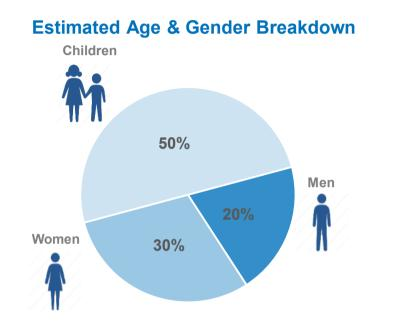
Garbage disposal/waste management organised: Unknown

## **COMMUNICATION WITH COMMUNITIES**

Availability of internet:	
Availability of internet.	No internet
# Charging plugs available:	0
Two way communication system operational:	Unknown
Information provision on:	
Health Services:	Yes
Relocation Procedures:	Yes
Asylum Procedures:	Yes
Food distributions:	Yes
Shelter allocation:	Νο
Media/Newspapers:	Νο
Restoring family links services:	Νο
UNHCR's services:	Yes
NGOs/Local Org services:	Νο



			Date last updated:	14/04/2016
	efugee Agency	UNHCR Greece - Site Map	Lat: 39.382	Long: 22.8517
Type of site:	Emergency reception site	OTirana THE FORMER YUGOSLAV REPUBLIC OF MACEDONIA Drama Polykastro-Eldomeni Nea Karvali	Branagac / Kastanies Bout Bros-Orestiada Utunkopru / Pythio	THE RORMER YUGOSLAV REPUBLIC OF MAGEDONIA Utomeni Eidomeni
Opening date:	Not available	ALBANIA Veria	Posta / Kipot	Nea Kavala
Current capacity: Source: Government/Authorities	200	Pieria (Camping Nireas) Nozani Pieria (Stadium) Pieria (Ktima Iraklis) Doliana Katsika		GREECE
# People in site:	203	Larisa (Koutsochero) Volos		Diavata
Source: Government Authorities/Army/Police		Filipiada GREECE	Lesvos	A
Current site management:	Hellenic Navy	Ritsona	Chios Chios	Schisto
Occupancy		Attens Agios Andreas B Blavrio (Accom. Facility)		Begnas
registration conducted by:	Hellenic Army	Closed/detention site Not fully operational or closed	Samos Samos	Piraeus Athens
Electricity:	Available all day	UNHCR Country Office     UNHCR Field Unit	Leros Leros	NUMAS
Security provided by:	Hellenic Police	Crossing Point Sites Capital city	Ros	Elliniko I
Coordination		Major Road Coast Line	Rhodes	Elliniko II
meeting conducted	No	2004 2004ms The boundaries and names shown and the designations used on this map do not imply official endorsement or acceptance by the United Halons.	ing V	3
-				

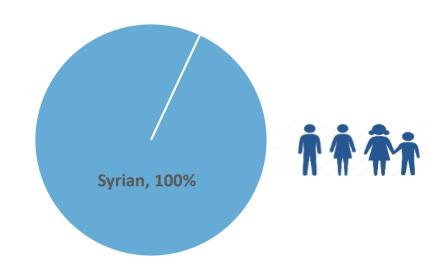


0

0

0

## **Estimated Nationality Breakdown**



#### WATER, SANITATION & HYGIENE (WASH) Tailata

l ollets:	
🔴 # Toilets:	10
Toilets in separated area for women:	No

10

## SHELTER

For Accommodation:
# Tents:
# Rub Halls:
# RHUs:

## Showers: # Showers:

# Pre Fabs:	0
# people accommodated in buildings:	0

#### **Other use:**

# Tents:	4
# Rub Halls:	0
# RHUs:	0
# Pre Fabs:	0

## FOOD

Frequency of meals:	3 times per day
% Population covered by food distributions:	100
Types of meals distributed:	Hot meals, Sandwiches

Nutritional screening available: No Separate facilities for breastfeeding available: Yes

## **HEALTH**

Distance to nearest health facility:	On site
MoH psychosocial programmes available:	No
Other psychosocial programmes available:	No
24x7 referral service in place:	Yes

## PROTECTION

Safe spaces for children:	No
Restoring family link services:	No
Legal counselling/information provision:	No
Tensions between communities in site:	No

#### **Referral mechanism in place for:**

SGBV:	No
UASC:	No
Psychosocial support:	No
Other referral mechanism:	No

# Showers with hot water: 10 Showers in separated area for women: Yes

#### **Other WASH facilities:**

# Water taps:	16
🔵 # Hygiene promoters:	0
Cleaning of wash facilities ensured:	Yes
Garbage disposal/waste management organised:	Yes

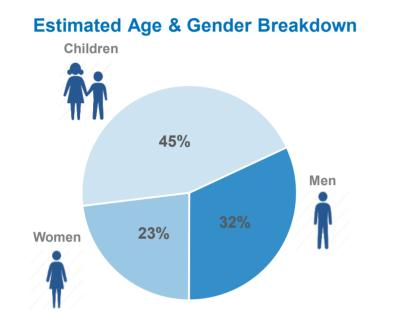
## **COMMUNICATION WITH COMMUNITIES**

Availability of internet:	Through 3G continuously
# Charging plugs available:	50
Two way communication system operational:	Νο
Information provision on:	
Health Services:	No
Relocation Procedures:	Yes
Asylum Procedures:	Yes
Food distributions:	No
Shelter allocation:	No
Media/Newspapers:	No
Restoring family links services:	No
UNHCR's services:	Yes
NGOs/Local Org services:	Νο

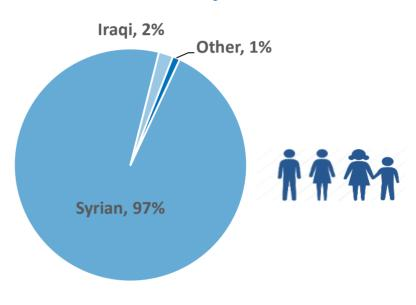
Site profiles - Central Macedonia



			Date last updated:	18-04-2016
	efugee Agency	UNHCR Greece - Site Map	Lat: 40.635	Long: 22.4533
Type of site:	Emergency reception site	OTirana	Evraagac / Kastanies Evros-Orestiada	THE FORMER YUGOSLAV REPUBLIC OF MACEDONIA Edomenia Gatenija Eldomenia Eldomenia EKO Gas station
Opening date:	14-Apr-16	ALBANIA Veria	pol louis / Epol	Nea Kavala
Current capacity: Source: Government/Authorities	1,200	Pieria (Camping Nireas) Kozani Kozani Pieria (Stadium) Pieria (Ktima Iraklis) Doliana Katsika		GREECE
# People in site:	706	Larisa (Koutsochero)	1	Alexandreia
Source: Government Authorities/Army/Police		Filipiada GREECE	Lesvos Mytiini	A Thessaloniki port
Current site management:	Hellenic Army	Ritsona Malakasa Chio	TURKEY	Schisto
Occupancy registration conducted by:	Hellenic Army	Attens Agios Andreas Attens B Lavrio (Accom. Facility) Lavrio	Samos	Piraeus <sup>o</sup> Athens
Electricity:	Available all day	UNHCR Country Office UNHCR Field Unit Crossing Point	Leros	
Security provided by:	Hellenic Police	Sites     Capital oty     Major Road	Rhodes	Elliniko I
Coordination meeting conducted	Yes	The bound arms shown and the designations used on this map do not maply afficial endormement or acceptance by the limited Nations.	Rhodes	Elliniko III



## **Estimated Nationality Breakdown**



## SHELTER

For Accommodation:		Toilets:
# Tents:	140	🔵 # Toilets:
# Rub Halls:	0	Toilets in separated
# RHUs:	0	

# WATER, SANITATION & HYGIENE (WASH)

# Toilets:	32
Toilets in separated area for women:	Yes

# Pre Fabs:	0
# people accommodated in buildings:	0

## Other use:

# Tents:	2
# Rub Halls:	0
# RHUs:	0
# Pre Fabs:	0

## FOOD

Frequency of meals: % Population covered by food distributions:	3 times per day 100
Types of meals distributed:	Dry food, Hot
	meals, Sandwiches
Nutritional screening available:	No
Separate facilities for breastfeeding available:	No

## HEALTH

Distance to nearest health facility:	More than 5 km
MoH psychosocial programmes available:	No
Other psychosocial programmes available:	No
24x7 referral service in place:	Yes

## **PROTECTION**

Safe spaces for children:	No
Restoring family link services:	No
Legal counselling/information provision:	Yes
Tensions between communities in site:	No

#### **Referral mechanism in place for:**

SGBV:	Yes
UASC:	Yes
Psychosocial support:	No
Other referral mechanism:	No

#### Showers: # Showers: 20 # Showers with hot water: 0 Showers in separated area for women: Yes **Other WASH facilities:** # Water taps: 14

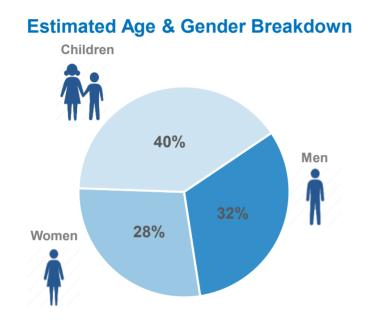
# Hygiene promoters:	2
Cleaning of wash facilities ensured:	Yes
Garbage disposal/waste management organised:	Yes

## **COMMUNICATION WITH COMMUNITIES**

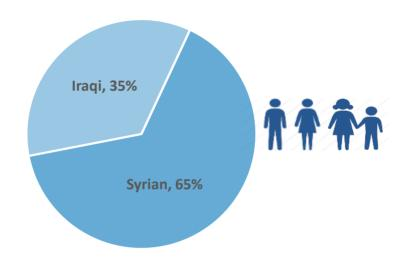
Availability of internet:	Through 3G continuously
# Charging plugs available:	70
Two way communication system operational:	Νο
Information provision on:	
Health Services:	Yes
Relocation Procedures:	Yes
Asylum Procedures:	Yes
Food distributions:	Yes
Shelter allocation:	Yes
Media/Newspapers:	No
Restoring family links services:	No
UNHCR's services:	Yes
NGOs/Local Org services:	Yes



Authorities/Army/Police	2
Opening date:       28-Feb-16         Current capacity:       2500         Source:       Government/Authorities         # People in site:       3900         Source: Government       Authorities/Army/Police	
Current capacity: 2500 Source: Government/Authorities # People in site: 3900 Source: Government Authorities/Army/Police	
# People in site: 3900 Source: Government Authorities/Army/Police	
	ata ssaloniki port
Current site management: Occupancy	
Occupancy registration conducted Hellenic Army by:       Andravidas       Athens of Agios Andreas B c. avrio (Accom. Fadility)       Samos       Elephas	
Electricity: Available all day	
Security provided by: Hellenic Police	Elliniko II O



## **Estimated Nationality Breakdown**



## **SHELTER**

#### For Accommodation:

# Tents:	440
# Rub Halls:	3
# RHUs:	0
# Pre Fabs:	0
# people accommodated in buildings:	0

WATER, SANITATION & HYGIENE	(WASH)
Toilets:	
🔴 # Toilets:	28
Toilets in separated area for women:	No
-	

#### Showers: # Showers:

5

- p - p - c - c - c - c - c - c	# heobie			ungs.
---------------------------------	----------	--	--	-------

#### Other use:

7
2
0
0

## FOOD

Frequency of meals:	3 times per day
% Population covered by food distributions:	100
Types of meals distributed:	Dry food, Hot meals,
Nutritional screening available:	Sandwiches No

Separate facilities for breastfeeding available: No

## **HEALTH**

Distance to nearest health facility:	More than 5 km
MoH psychosocial programmes available:	No
Other psychosocial programmes available:	Yes
24x7 referral service in place:	Yes

## PROTECTION

Safe spaces for children:	No
Restoring family link services:	No
Legal counselling/information provision:	Yes
Tensions between communities in site:	Yes

## **Referral mechanism in place for:**

SGBV:	No
UASC:	No
Psychosocial support:	Yes
Other referral mechanism:	No

	0
# Showers with hot water:	0
Showers in separated area for women:	No

## **Other WASH facilities:**

# Water taps:	10
# Hygiene promoters:	1
Cleaning of wash facilities ensured:	Yes
Garbage disposal/waste management organised:	Yes

## **COMMUNICATION WITH COMMUNITIES**

Availability of internet:	No internet
---------------------------	-------------

# Charging plugs available: 100 Two way communication system operational: No

## Information provision on:

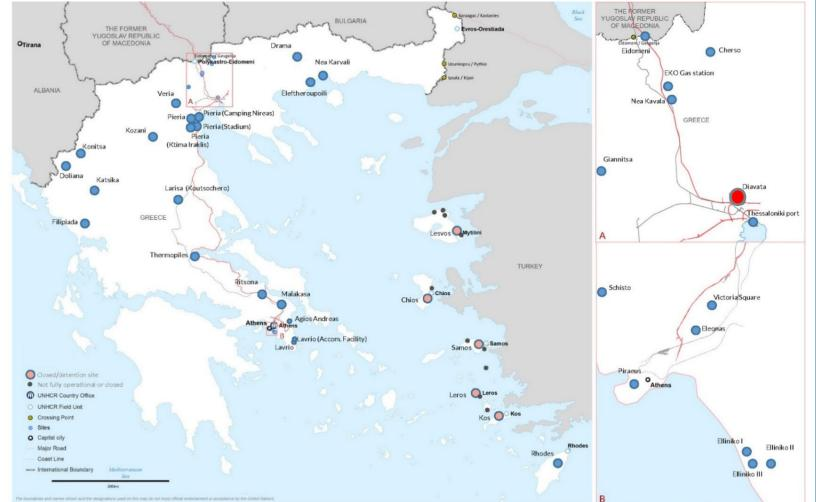
Health Services:	No
Relocation Procedures:	Yes
Asylum Procedures:	Yes
Food distributions:	No
Shelter allocation:	No
Media/Newspapers:	No
Restoring family links services:	No
UNHCR's services:	Yes
NGOs/Local Org services:	No

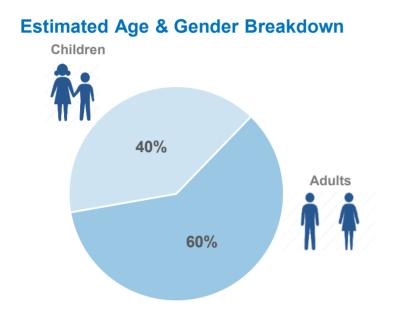


## Site Profile: Diavata

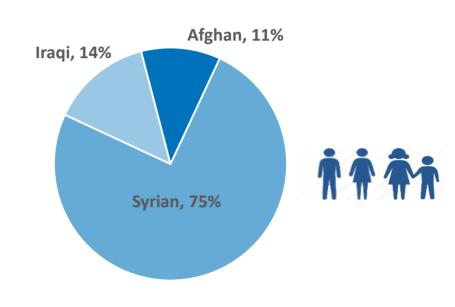
The UN Refugee Agency		Date last updated:	14/04/2016
	UNHCR Greece - Site Map	Lat: 37.991	Long: 23.7451
			4

Type of site:	Emergency reception site
Opening date:	24/02/2016
Current capacity: Source: Government/Authorities	2,500
# People in site:	2,281
Source: Government Authorities/Army/Police	
Current site	First Reception
management:	Service
Occupancy registration conducted by:	Hellenic Police
Electricity:	Available all day
Security provided by:	Hellenic Police
Coordination meeting conducted	Yes





## **Estimated Nationality Breakdown**



## SHELTER

For Accommodation:		Тс
# Tents:	145	🔵 # <sup>-</sup>
# Rub Halls:	0	🥚 Тс
# RHUs:	160	

# WATER, SANITATION & HYGIENE (WASH)

l ollets:	
🕨 # Toilets:	51
Toilets in separated area for women:	No

# Pre Fabs:	0
# people accommodated in buildings:	0

## Other use:

# Tents:	5
# Rub Halls:	2
# RHUs:	0
# Pre Fabs:	0

## FOOD

Frequency of meals:	4 times per day
% Population covered by food distributions:	100
Types of meals distributed:	Hot meals, Sandwiches
Nutritional screening available:	Yes

Separate facilities for breastfeeding available: No

## HEALTH

Distance to nearest health facility:	1-5km away
MoH psychosocial programmes available:	No
Other psychosocial programmes available:	Yes
24x7 referral service in place:	Yes

## PROTECTION

Safe spaces for children:	No
Restoring family link services:	Yes
Legal counselling/information provision:	Yes
Tensions between communities in site:	No

#### **Referral mechanism in place for:**

SGBV:	Yes	
UASC:	Yes	
Psychosocial support:	No	
Other referral mechanism:	No	

# Showers: 47 # Showers: 47 # Showers with hot water: 47 Showers in separated area for women: No Other WASH facilities: 47 # Water taps: 47

# Hygiene promoters:	2
Cleaning of wash facilities ensured:	Yes
Garbage disposal/waste management organised:	Yes

## **COMMUNICATION WITH COMMUNITIES**

Availability of internet:	No internet
# Charging plugs available:	75
Two way communication system operational:	Yes
Information provision on:	
Health Services:	Yes
Relocation Procedures:	Yes
Asylum Procedures:	Yes
Food distributions:	Yes
Shelter allocation:	Yes
Media/Newspapers:	Yes
Restoring family links services:	Yes
UNHCR's services:	Yes

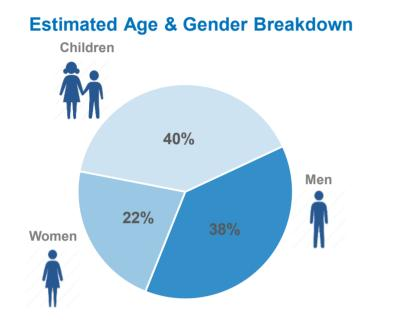
NGOs/Local Org services: Yes



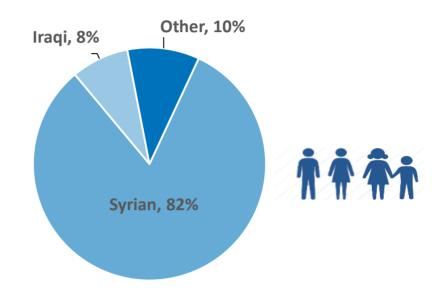


Type of site:	Informal site
Opening date:	Not available
Current capacity: Source: Government/Authorities	0
# People in site:	9,931
Source: Government Authorities/Army/Police	
Current site management:	MSF
Occupancy registration conducted by:	No registration
Occupancy registration conducted	No registration Available all day
Occupancy registration conducted by:	





## Estimated Nationality Breakdown



## SHELTER

For Accommodation:		
# Tents:	0	
# Rub Halls:	17	
# RHUs:	0	

# WATER, SANITATION & HYGIENE (WASH)

Toilets:	
# Toilets:	170
Toilets in separated area for women:	No

# Pre Fabs:	0
# people accommodated in buildings:	0

#### Other use:

# Tents:	12
# Rub Halls:	0
# RHUs:	4
# Pre Fabs:	49

## FOOD

Frequency of meals:	4 times or more
% Population covered by food distributions:	100
Types of meals distributed:	Dry food, Hot
	meals,
	Sandwiches
Nutritional screening available:	No
Separate facilities for breastfeeding available:	Yes

HEALTH

Distance to nearest health facility:	On site
MoH psychosocial programmes available:	No
Other psychosocial programmes available:	Yes
24x7 referral service in place:	Yes

## **PROTECTION**

Safe spaces for children:	Yes
Restoring family link services:	Yes
Legal counselling/information provision:	No
Tensions between communities in site:	Yes

## **Referral mechanism in place for:**

SGBV:	Yes
UASC:	Yes
Psychosocial support:	No
Other referral mechanism:	No

Showers:	
🧼 # Showers:	52
# Showers with hot water:	24
Showers in separated area for women:	Νο
Other WASH facilities:	
# Water taps:	130

# Hygiene promoters:	17
Cleaning of wash facilities ensured:	Yes
Garbage disposal/waste management organised:	Yes

## **COMMUNICATION WITH COMMUNITIES**

Availability of internet:	Wifi, 3G continuously
# Charging plugs available:	1100
Two way communication system operational:	Νο
Information provision on:	
Health Services:	Yes
Relocation Procedures:	Yes
Asylum Procedures:	Yes
Food distributions:	No
Shelter allocation:	No
Media/Newspapers:	Yes
Restoring family links services:	Yes
UNHCR's services:	Yes
NGOs/Local Org services:	Νο

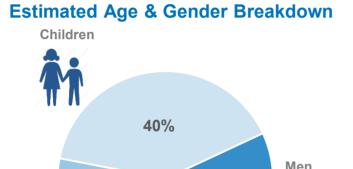


## Site Profile: EKO (gas station)

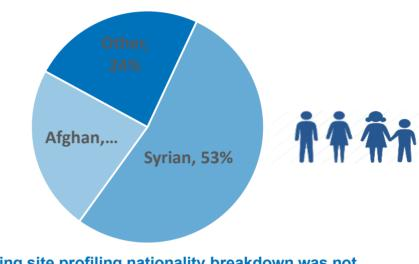


Type of site:	Informal site
Opening date:	Not available
Current capacity: Source: Government/Authorities	0
# People in site:	1,237
Source: Government Authorities/Army/Police	
Current site management:	Hellenic Police
Occupancy registration conducted by:	No registration
Electricity:	Available all day
Security provided by:	Hellenic Police
Coordination meeting conducted	Νο





**Estimated Nationality Breakdown** 



\*During site profiling nationality breakdown was not available. Above corresponding figures of total estimated arrivals during March, are presented.

## WATER, SANITATION & HYGIENE (WASH)

Toilets:	-	-
# Toilets:		17
Toilets in separated area for women:		Yes

Women 22% 38%

\*During site profiling age/gender breakdown was not available. Above corresponding figures of total estimated arrivals during March, are presented.

## SHELTER

For Accommodation:	mmodatio	n:
--------------------	----------	----

# Tents:	71
# Rub Halls:	0
# RHUs:	9
# Pre Fabs:	0
# people accommodated in buildings:	0

#### Other use:

3
0
0
0

## FOOD

Frequency of meals:	3 times per day
% Population covered by food distributions:	100
Types of meals distributed:	Hot meals, Sandwiches
Nutritional screening available:	Νο

Separate facilities for breastfeeding available: No

## HEALTH

Distance to nearest health facility:	1-5km away
MoH psychosocial programmes available:	No
Other psychosocial programmes available:	Yes
24x7 referral service in place:	Yes

## PROTECTION

Safe spaces for children:	Yes
Restoring family link services:	No
Legal counselling/information provision:	Yes
Tensions between communities in site:	No

#### **Referral mechanism in place for:**

SGBV:	No
UASC:	Yes
Psychosocial support:	Yes
Other referral mechanism:	No

Showers:	
🥏 # Showers:	9
# Showers with hot water:	0
Showers in separated area for women:	Yes
Other WASH facilities:	
🔵 # Water taps:	130
= # Uvaiono promotoro:	4

# Hygiene promoters:	1
Cleaning of wash facilities ensured:	Yes
Garbage disposal/waste management organised:	Yes

## **COMMUNICATION WITH COMMUNITIES**

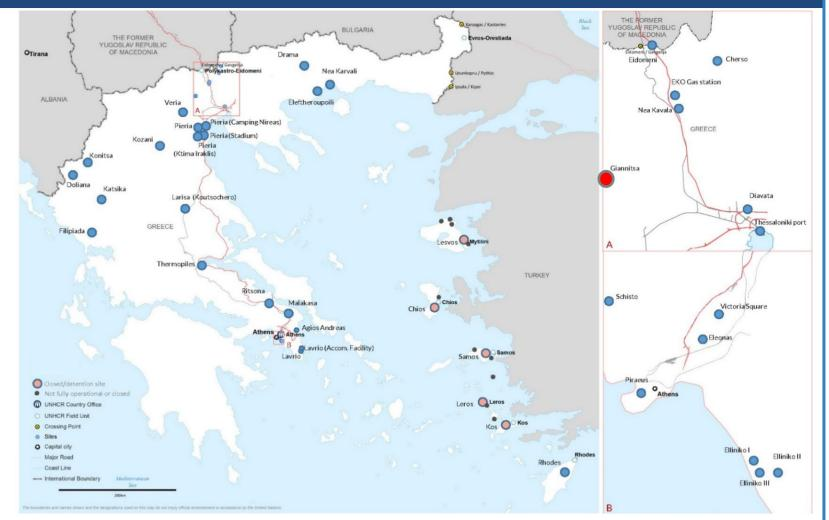
Availability of internet:	Wifi, 3G continuously
# Charging plugs available:	250
Two way communication system operational:	Νο
Information provision on:	
Health Services:	Yes
Relocation Procedures:	Yes
Asylum Procedures:	Yes
Food distributions:	Νο
Shelter allocation:	Νο
Media/Newspapers:	No
Restoring family links services:	Νο
UNHCR's services:	Yes
NGOs/Local Org services:	No



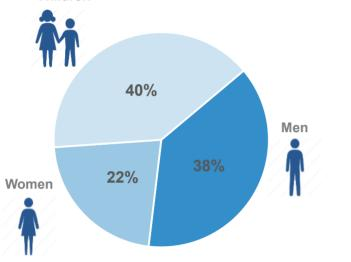
## Site Profile: Giannitsa

The UN Refugee Agency	Date last updated:	20-04-2016	5	
The ON Nelugee Agency	UNHCR Greece - Site Map	Lat: 40.764	Long:	22.4471

Type of site:	Emergency reception site
Opening date:	21-Mar-16
Current capacity: Source: Government/Authorities	900
# People in site:	794
Source: Government Authorities/Army/Police	
Current site management: Occupancy	Hellenic Army
registration conducted by:	Hellenic Army
Electricity:	Available all day
Security provided by:	Hellenic Police
Coordination meeting conducted	Yes





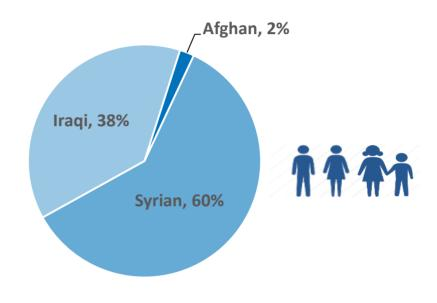


\*During site profiling age/gender breakdown was not available. Above corresponding figures of total estimated arrivals during March, are presented.

## **SHELTER**

# Tents:	127
# Rub Halls:	0
# RHUs:	0
# Pre Fabs:	0
# people accommodated in buildings:	0

**Estimated Nationality Breakdown** 



WATER, SANITATION	& HYGIENE (	WASH)
Toilote		

Tollets:	
# Toilets:	28
Toilets in separated area for women:	No

#### Other use:

# Tents:	4
# Rub Halls:	1
# RHUs:	3
# Pre Fabs:	0

## FOOD

Frequency of meals:	3 times per day
% Population covered by food distributions:	100
Types of meals distributed:	Dry food, Hot
	meals,
	Sandwiches
Nutritional screening available:	No
Separate facilities for breastfeeding available:	No

## HEALTH

Distance to nearest health facility:	1-5km away
MoH psychosocial programmes available:	No
Other psychosocial programmes available:	No
24x7 referral service in place:	Yes

## **PROTECTION**

Safe spaces for children:	Yes
Restoring family link services:	No
Legal counselling/information provision:	Yes
Tensions between communities in site:	Yes

#### **Referral mechanism in place for:**

SGBV:	Yes
UASC:	Yes
Psychosocial support:	Yes
Other referral mechanism:	No

#### Showers: # Showers: 20 # Showers with hot water: 20 Showers in separated area for women: No **Other WASH facilities: # Water taps:** 20

# Hygiene promoters:	0
Cleaning of wash facilities ensured:	Yes
Garbage disposal/waste management organised:	Yes

## **COMMUNICATION WITH COMMUNITIES**

Availability of internet:	Through 3G continuously
# Charging plugs available:	75
Two way communication system operational:	Νο
Information provision on:	
Health Services:	Νο
Relocation Procedures:	Yes
Asylum Procedures:	Yes
Food distributions:	Yes
Shelter allocation:	Yes
Media/Newspapers:	No
Restoring family links services:	Νο
UNHCR's services:	Yes
NGOs/Local Org services:	Yes

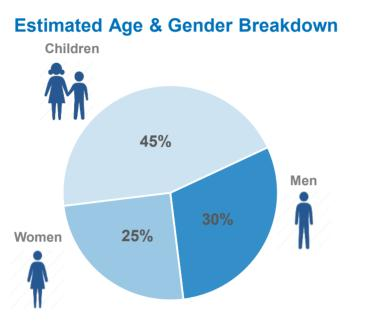


UNHCR Country Offi

The UN	Refugee Agency		Date last updated:	14/04/2016
	liele geer gelleg	UNHCR Greece - Site Map	Lat: 40.943	Long: 22.6394
Type of site:	Emergency reception site	OTirana THE FORMER YUGOSLAV REPUBLIC OF MACEDONIA Drama	Euragec/ Kastanies Evros-Orestiada	THE FORMER YUGOSLAV REPUBLIC OF MAGEDONIA Gdomeni Gravilja Eldomeni
Opening date:	28-Feb-16	ALBANIA Veria A LEANIA LEftheroupoili	Utunkopru / Pythio	EKO Gas station Nea Kavala
Current capacity: Source: Government/Authorities	2,500	Pieria Pieria (Camping Nireas) Rozani Pieria (Stadium) Pieria (Ktima Iraklis) Doliana Katsika		GREECE
# People in site:	3,970	Larisa (Koutsochero)	4	Diavata
Source: Government		Filipiada GREECE		Thessaloniki port

Authorities/Army/Police Current site **Hellenic Army** management: Occupancy registration conducted Hellenic Army by: **Electricity:** Available all day Security provided by: Hellenic Police Coordination

meeting conducted Yes



**Estimated Nationality Breakdown** 

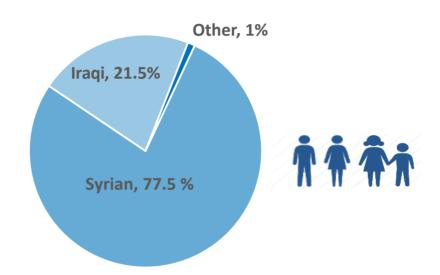
s Om

Samos Sar

Le

Kos O

Chios O



## SHELTER

		••••
For Accommodation:		Toilets:
# Tents:	611	🔵 # Toilets:
# Rub Halls:	0	🔵 Toilets in s
# RHUs:	0	

# WATER, SANITATION & HYGIENE (WASH)

Toneta.	
# Toilets:	60
Toilets in separated area for women:	Νο

Schiste

Elliniko II

00

# Pre Fabs:	0
# people accommodated in buildings:	0

#### Other use:

# Tents:	7
# Rub Halls:	4
# RHUs:	0
# Pre Fabs:	0

## FOOD

<ul> <li>Frequency of meals:</li> <li>% Population covered by food distributions: Types of meals distributed:</li> </ul>	3 times per day 100 Dry food, Hot meals,
Nutritional screening available:	Sandwiches No
Separate facilities for breastfeeding available:	No

## HEALTH

Distance to nearest health facility:	More than 5 km
MoH psychosocial programmes available:	No
Other psychosocial programmes available:	Yes
24x7 referral service in place:	Yes

## PROTECTION

Safe spaces for children:	Yes
Restoring family link services:	No
Legal counselling/information provision:	Yes
Tensions between communities in site:	Yes

#### **Referral mechanism in place for:**

SGBV:	No
UASC:	Yes
Psychosocial support:	Yes
Other referral mechanism:	No

Showers:	
🔵 # Showers:	30
# Showers with hot water:	15
Showers in separated area for women:	Νο
Other WASH facilities:	
# Water taps:	30
🔵 # Hygiene promoters:	1
Oleaning of wash facilities ensured:	Partially

Garbage disposal/waste management organised: Partially

## **COMMUNICATION WITH COMMUNITIES**

Availability of internet:	Wifi continuously
# Charging plugs available:	70
Two way communication system operational:	Νο
Information provision on:	
Health Services:	Yes
Relocation Procedures:	Yes
Asylum Procedures:	Yes
Food distributions:	Νο
Shelter allocation:	Νο
Media/Newspapers:	Νο
Restoring family links services:	Νο
UNHCR's services:	Yes
NGOs/Local Org services:	Yes



## Site Profile: Pieria (Petra Olympou)

UNHCR Greece - Site Map

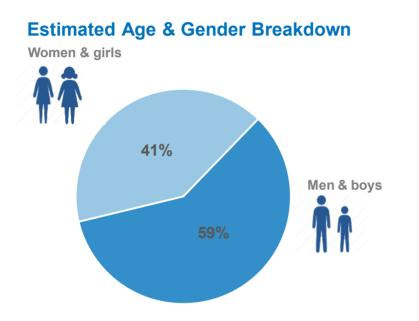
Date last updated: 14/04/2016

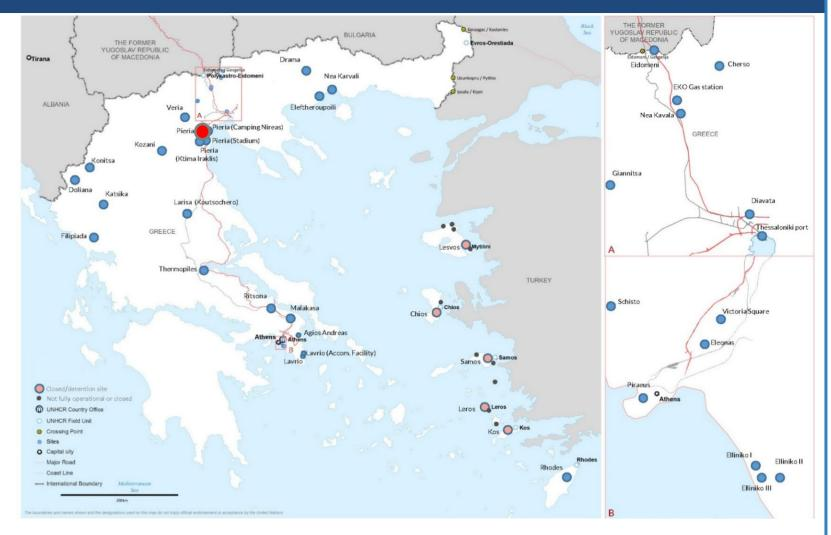
Long:

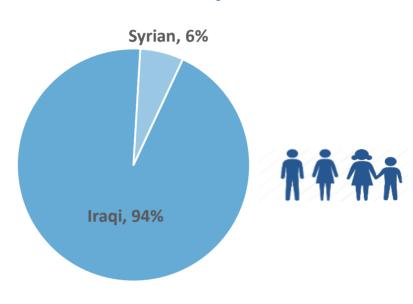
22.3211

Lat: 40.196

Type of site:	Emergency reception site
Opening date:	Not available
Current capacity: Source: Government/Authorities	1,100
# People in site:	972
Source: Government Authorities/Army/Police	
Current site management: Occupancy	Hellenic Army
registration conducted by:	Hellenic Army
Electricity:	Available all day
Security provided by:	Hellenic Police
Coordination meeting conducted	Νο







## SHELTER

For Accommodation:		Toilets:
# Tents:	200	🔵 # Toilets:
# Rub Halls:	0	🥚 Toilets in sej
# RHUs:	0	

# WATER, SANITATION & HYGIENE (WASH)

Toilets:	
# Toilets:	30
Toilets in separated area for women:	No

## Estimated Nationality Breakdown

# Pre Fabs:	0
# people accommodated in buildings:	0

#### Other use:

# Tents:	2
# Rub Halls:	0
# RHUs:	0
# Pre Fabs:	0

## FOOD

<ul> <li>Frequency of meals:</li> <li>% Population covered by food distributions: Types of meals distributed:</li> </ul>	3 times per day 100	
	Hot meals, Sandwiches	
Nutritional screening available:	No	
Separate facilities for breastfeeding available:	No	

## HEALTH

Distance to nearest health facility:	More than 5 km
MoH psychosocial programmes available:	No
Other psychosocial programmes available:	Unknown
24x7 referral service in place:	No

## PROTECTION

Safe spaces for children:	No
Restoring family link services:	No
Legal counselling/information provision:	No
Tensions between communities in site:	No

## **Referral mechanism in place for:**

SGBV:	No
UASC:	No
Psychosocial support:	No
Other referral mechanism:	No

Showers:	
# Showers:	20
# Showers with hot water:	20
Showers in separated area for women:	Yes
Other WASH facilities:	
🔵 # Water taps:	30
🔵 # Hygiene promoters:	0
Oleaning of wash facilities ensured:	Partially

Garbage disposal/waste management organised: Yes

## **COMMUNICATION WITH COMMUNITIES**

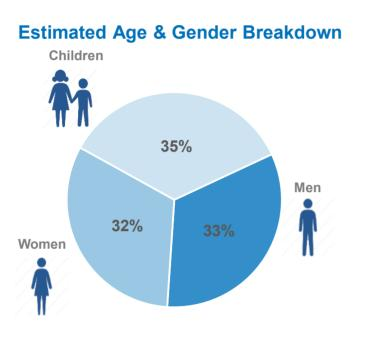
Availability of internet:	Through 3G continuously
# Charging plugs available:	42
Two way communication system operational:	Νο
Information provision on:	
Health Services:	Νο
Relocation Procedures:	Νο
Asylum Procedures:	Νο
Food distributions:	Νο
Shelter allocation:	No
Media/Newspapers:	No
Restoring family links services:	No
UNHCR's services:	Yes
NGOs/Local Org services:	Νο

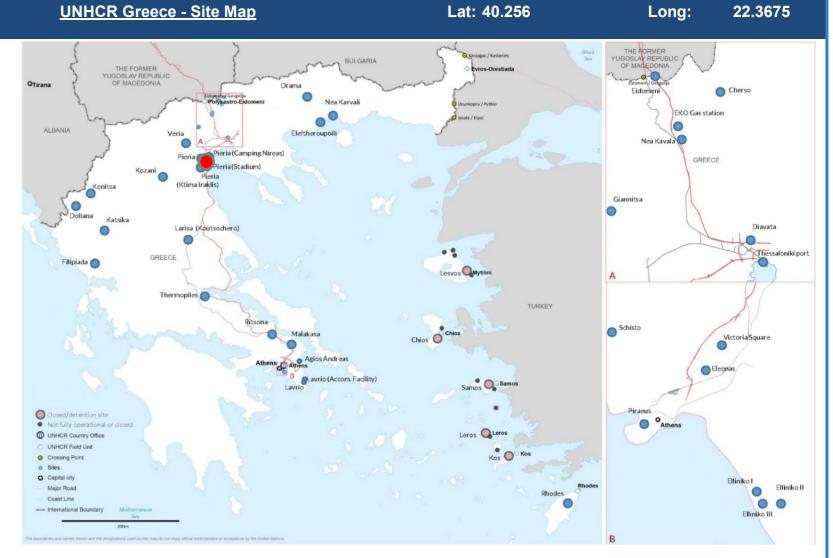


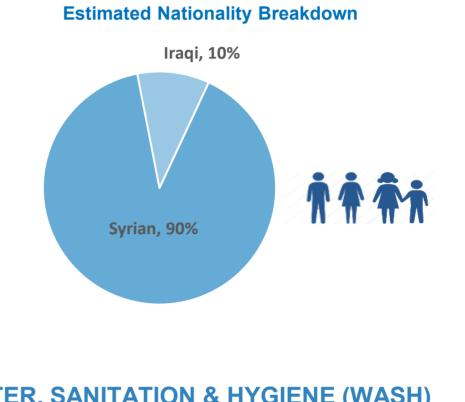
# Site Profile: Pieria (Ktima Iraklis)

Date last updated: 18-04-2016

Type of site:	Emergency reception site
Opening date:	14-Apr-16
Current capacity: Source: Government/Authorities	200
# People in site:	190
Source: Government Authorities/Army/Police	
Current site management:	Hellenic Air Force
Occupancy registration conducted by:	Hellenic Air Force
Electricity:	Available all day
Security provided by:	Hellenic Police
Coordination meeting conducted	Νο







WATER, SANITATION & HYGIENE	(WASH)
Toilets:	(,
# Toilets:	9
Toilets in separated area for women:	Yes

# SHELTER

UNELIEN	WATER, SANTATION & IT SIENE (WAS		
For Accommodation:		Toilets:	
# Tents:	45	🔵 # Toilets:	9
# Rub Halls:	0	Toilets in separated area for women:	Yes
# RHUs:	0		
# Pre Fabs:	0	Showers:	
# people accommodated in buildings:	20	# Showers:	8
(2 pavilions)		# Showers with hot water:	5
		Showers in separated area for women:	Yes
Other use:			
# Tents:	0	Other WASH facilities:	
# Rub Halls:	0	🔵 # Water taps:	6
# RHUs:	0	🔵 # Hygiene promoters:	0
# Pre Fabs:	0	Cleaning of wash facilities ensured:	Yes

## FOOD

Frequency of meals:	3 times per day
% Population covered by food distributions:	100
Types of meals distributed:	
	Hot meals

$\bigcirc$	Nutritional screening available:	No
$\bigcirc$	Separate facilities for breastfeeding available:	No

## HEALTH

ore than 5 km
)
)
•

## PROTECTION

Safe spaces for children:	No
Restoring family link services:	No
Legal counselling/information provision:	No
Tensions between communities in site:	Yes

## **Referral mechanism in place for:**

SGBV:	No
UASC:	No
Psychosocial support:	No
Other referral mechanism:	No

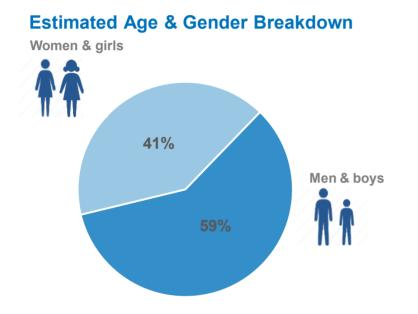
Garbage disposal/waste management organised: Yes

## **COMMUNICATION WITH COMMUNITIES**

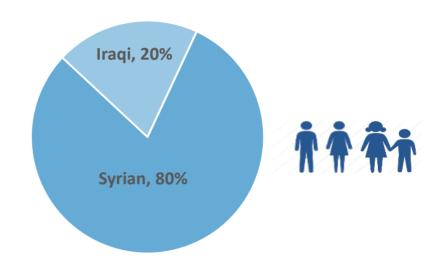
Availability of internet:	Wifi, 3G continuously
# Charging plugs available:	40
Two way communication system operational:	Νο
Information provision on:	
Health Services:	Yes
Relocation Procedures:	Yes
Asylum Procedures:	Yes
Food distributions:	Νο
Shelter allocation:	Νο
Media/Newspapers:	Νο
Restoring family links services:	Νο
UNHCR's services:	Yes
NGOs/Local Org services:	No



			Date last updated:	14/04/2016
	efugee Agency	UNHCR Greece - Site Map	Lat: 40.310	Long: 22.5413
Type of site:	Emergency reception site	OTIrana THE FORMER YUGOSLAV REPUBLIC OF MACEDONIA Drama Polyastro-Eidomeni Nea Karvali	Evros-Orestiada	THE FORMER YUGOSLAV REPUBLIC OF MAGEDONIA Editorem (Grantila Eldomeni (Grantila Eldomeni (Grantila
Opening date:	25-Mar-16	ALBANIA Veria	and spath / Epot	EKO Gas station
Current capacity: Source: Government/Authorities	400	Kozani Kozani Doliana Katsika		GREECE
# People in site: Source: Government Authorities/Army/Police	316	Filipiada GREECE	Lesvos	A Diavata
Current site management:	Hellenic Air Force	Ritsona Malakasa	Chios Chios	Schisto
Occupancy registration conducted by:	Hellenic Army	Athens Agios Andreas B Lavrio (Accom. Facility) Lavrio	Samos Samos	Piraeus <sup>o</sup> Athens
Electricity:	Available all day	UNHCR Country Office UNHCR Field Unit Crossing Point	Leros Leros	
Security provided by:	Hellenic Police	Sites     Capital city	Ros	Elliniko I
Coordination meeting conducted	Νο	Major Road Coast Line Modiferraneces Modiferraneces Sear Zotem The boundary to designations used on this may do not imply official endorsement or acceptance by the United Nations.	Rhodes	Elliniko II Elliniko III



## **Estimated Nationality Breakdown**



# SHELTER

SHELTER		WATER, SANITATION & HYGIENE (	(WASH)
For Accommodation:		Toilets:	
# Tents:	82	# Toilets:	20
# Rub Halls:	0	Toilets in separated area for women:	No
# RHUs:	0		

# Pre Fabs:	0
# people accommodated in buildings:	0

#### Other use:

# Tents:	4
# Rub Halls:	0
# RHUs:	0
# Pre Fabs:	0

## FOOD

Frequency of meals:	3 times per day
% Population covered by food distributions:	100
Types of meals distributed:	Hot meals, Sandwiches
Nutritional screening available:	Νο

Separate facilities for breastfeeding available: Yes

## HEALTH

Distance to nearest health facility:	1-5km away
MoH psychosocial programmes available:	Νο
Other psychosocial programmes available:	Νο
24x7 referral service in place:	No

## PROTECTION

Safe spaces for children:	No
Restoring family link services:	No
Legal counselling/information provision:	No
Tensions between communities in site:	No

#### **Referral mechanism in place for:**

SGBV:	No
UASC:	No
Psychosocial support:	No
Other referral mechanism:	No

#### Showers: # Showers: 10 # Showers with hot water: 10 Showers in separated area for women: No **Other WASH facilities:** # Water taps: 7

🔵 # Hygiene promoters:	0
Cleaning of wash facilities ensured:	Yes
Garbage disposal/waste management organised:	Yes

## **COMMUNICATION WITH COMMUNITIES**

Availability of internet:	Wifi, 3G continuously
# Charging plugs available:	26
Two way communication system operational:	Νο
Information provision on:	
Health Services:	Νο
Relocation Procedures:	Yes
Asylum Procedures:	Yes
Food distributions:	Νο
Shelter allocation:	Νο
Media/Newspapers:	Νο
Restoring family links services:	Νο
UNHCR's services:	Yes
NGOs/Local Org services:	No



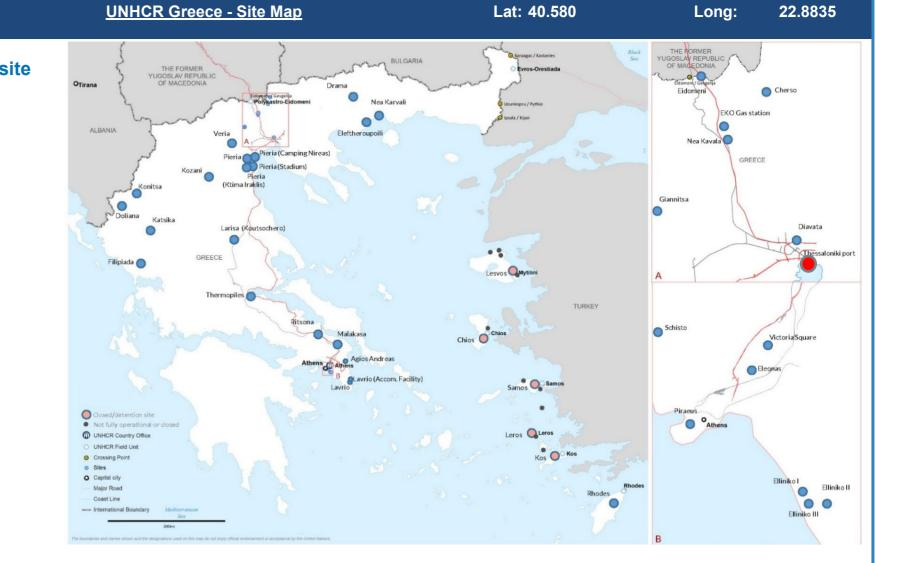
## Site Profile: Thessaloniki Port

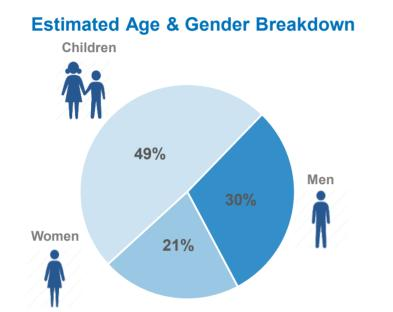


22.8835

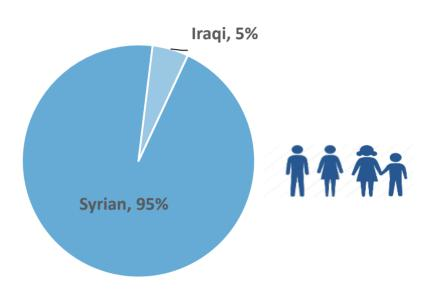
Lat: 40.580

Type of site:	Emergency reception s
Opening date:	17-Mar-16
Current capacity: Source: Government/Authorities	400
# People in site:	382
Source: Government Authorities/Army/Police	
Current site management: Occupancy	Municipality of Thessaloniki
registration conducted by:	Site Manager
Electricity:	Available all day
Security provided by:	Port authorities
Coordination meeting conducted	Νο





## Estimated Nationality Breakdown



SH	ΕL	.Т	Ε	R	

UNELIEN		
For Accommodation:		Toilets:
# Tents:	10	🔵 # Toilets:
# Rub Halls:	0	🔵 Toilets in sepa
# RHUs:	0	

# WATER, SANITATION & HYGIENE (WASH)

pilets:	26
ets in separated area for women:	Yes

NGOs/Local Org services:

# Pre Fabs:	0
# people accommodated in buildings:	400

#### Other use:

# Tents:	0
# Rub Halls:	0
# RHUs:	0
# Pre Fabs:	0

## FOOD

Frequency of meals:	3 times per day
% Population covered by food distributions:	100
Types of meals distributed:	Hot meals, Sandwiches
Nutritional screening available:	Νο

Separate facilities for breastfeeding available: No

## HEALTH

Distance to nearest health facility:	1-5km away
MoH psychosocial programmes available:	No
Other psychosocial programmes available:	No
24x7 referral service in place:	Yes

## PROTECTION

Safe spaces for children:	No
Restoring family link services:	No
Legal counselling/information provision:	Yes
Tensions between communities in site:	No

#### **Referral mechanism in place for:**

SGBV:	No
UASC:	No
Psychosocial support:	No
Other referral mechanism:	No

#### Showers: # Showers: 16 # Showers with hot water: 11 Showers in separated area for women: Yes **Other WASH facilities:** # Water taps: 18

# Hygiene promoters:	0
Cleaning of wash facilities ensured:	Yes
Garbage disposal/waste management organised:	Yes

## **COMMUNICATION WITH COMMUNITIES**

Availability of internet:	
	No internet
# Charging plugs available:	7
Two way communication system operational:	Νο
Information provision on:	
Health Services:	Νο
Relocation Procedures:	Yes
Asylum Procedures:	Yes
Food distributions:	Νο
Shelter allocation:	Νο
Media/Newspapers:	Νο
Restoring family links services:	Νο
UNHCR's services:	Yes

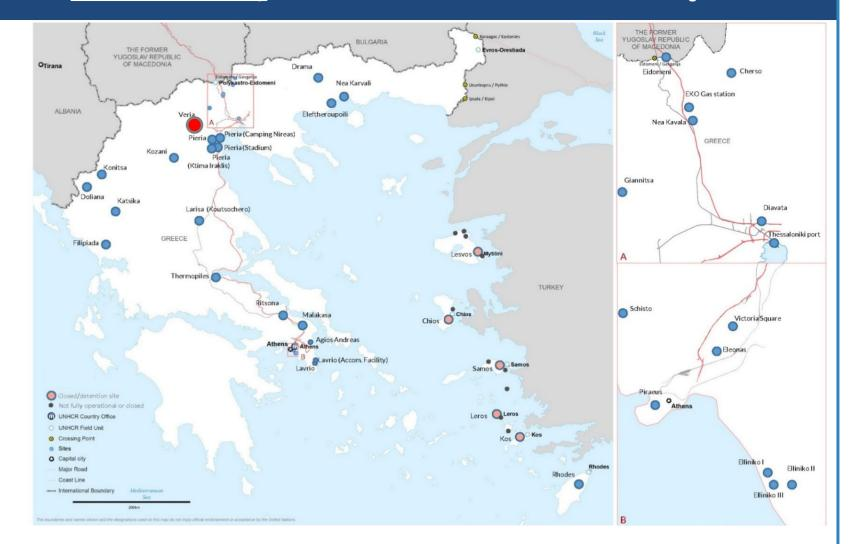
Yes



## Site Profile: Veria

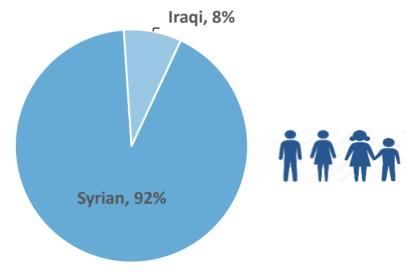


Type of site:	Emergency reception site
Opening date:	Not available
Current capacity: Source: Government/Authorities	400
# People in site:	400
Source: Government Authorities/Army/Police	
Current site management:	Hellenic Army
Occupancy registration conducted by:	Hellenic Army
Electricity:	Available all day
Security provided by:	Hellenic Police
Coordination meeting conducted	Yes





# **Estimated Nationality Breakdown**



Children		
	47% 25% Men	
Women	28%	

0 0

0

WATER,	<b>SANITATION</b>	&	HYGIENE	(WASH)
Toilote				

l'ollets:	
# Toilets:	12
Toilets in separated area for women:	No

## **SHELTER**

For Accommodation:	
# Tents:	
# Rub Halls:	

# Pre Fabs:	0
# people accommodated in buildings:	400

#### Other use:

# RHUs:

# Tents:	0
# Rub Halls:	0
# RHUs:	0
# Pre Fabs:	0

## FOOD

<ul> <li>Frequency of meals:</li> <li>% Population covered by food distributions: Types of meals distributed:</li> </ul>	3 times per day 100 Dry food, Hot meals,
Nutritional screening available:	Sandwiches No
Separate facilities for breastfeeding available:	No

## HEALTH

Distance to nearest health facility:	1-5km away
MoH psychosocial programmes available:	No
Other psychosocial programmes available:	No
24x7 referral service in place:	Yes

## PROTECTION

Safe spaces for children:	No
Restoring family link services:	No
Legal counselling/information provision:	Yes
Tensions between communities in site:	Yes

#### **Referral mechanism in place for:**

SGBV:	Yes
UASC:	Yes
Psychosocial support:	No
Other referral mechanism:	No

#### Showers: # Showers: 8 # Showers with hot water: 8 Showers in separated area for women: No **Other WASH facilities: # Water taps:** 18

# Hygiene promoters:	0
Cleaning of wash facilities ensured:	Yes
Garbage disposal/waste management organised:	Yes

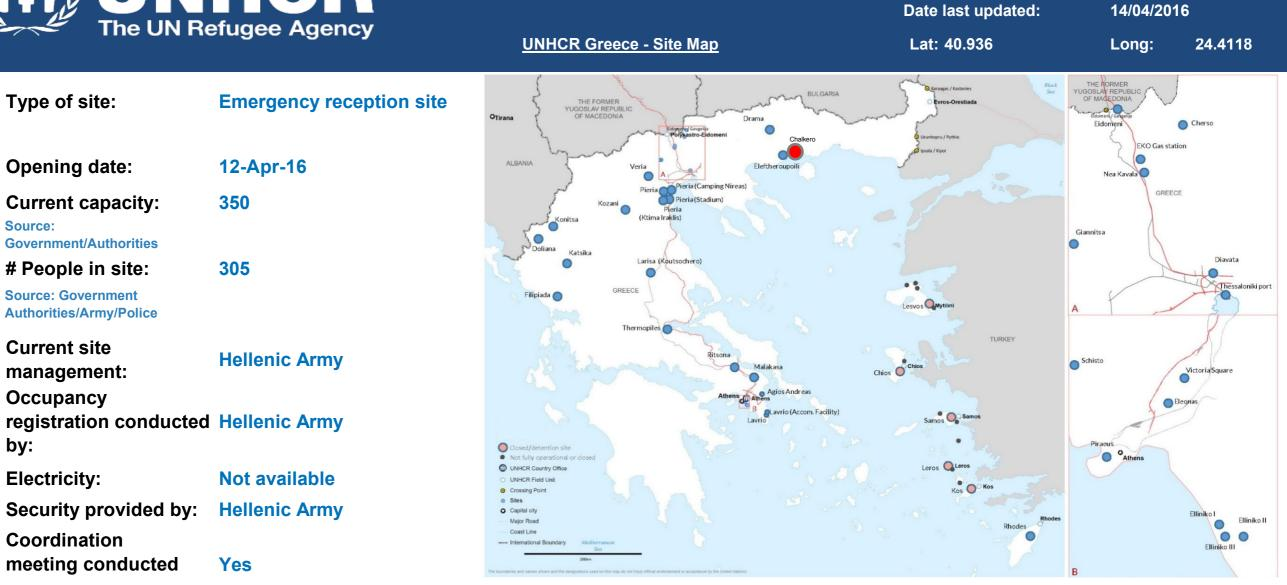
## **COMMUNICATION WITH COMMUNITIES**

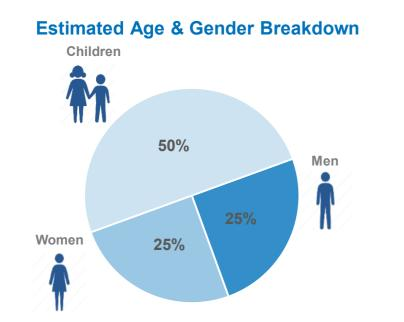
Through 3G continuously
112
Νο
Yes
No
No
Yes
Yes

Site profiles - Eastern Macedonia and Thrace



## Site Profile: Chalkero

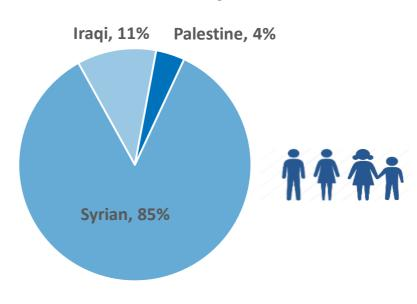




56 0

0

#### **Estimated Nationality Breakdown**



## SHELTER

For Accommodation:	
# Tents:	
# Rub Halls:	

## WATER, SANITATION & HYGIENE (WASH) Toilets:

# Toilets:	19
Toilets in separated area for women:	Yes

#### Showers: # Showers: 13 # Showers with hot water: 3 Showers in separated area for women: Yes

# Pre Fabs:	0
# people accommodated in buildings:	336

#### **Other use:**

# RHUs:

## FOOD

<ul> <li>Frequency of meals:</li> <li>% Population covered by food distributions: Types of meals distributed:</li> </ul>	3 times per day 100	
	Hot meals, Sandwiches	
Nutritional screening available:	Unknown No	

Separate facilities for breastfeeding available: No

## HEALTH

Distance to nearest health facility:	More than 5 km
MoH psychosocial programmes available:	No
Other psychosocial programmes available:	No
24x7 referral service in place:	Νο

## PROTECTION

Safe spaces for children:	No
Restoring family link services:	No
Legal counselling/information provision:	No
Tensions between communities in site:	No

#### **Referral mechanism in place for:**

SGBV:	No
UASC:	No
Psychosocial support:	No
Other referral mechanism:	No

## **Other WASH facilities:**

# Water taps:	10
# Hygiene promoters:	0
Cleaning of wash facilities ensured:	No
Garbage disposal/waste management organised:	Yes

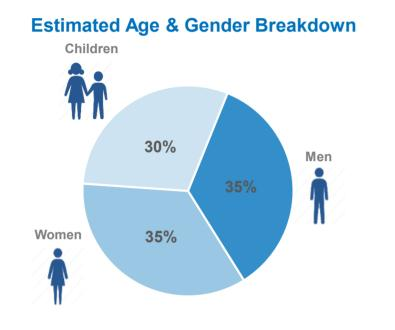
## **COMMUNICATION WITH COMMUNITIES**

Availability of internet:	
	No internet
# Charging plugs available:	45
Two way communication system operational:	Νο
Information provision on:	
Health Services:	No
Relocation Procedures:	Yes
Asylum Procedures:	Yes
Food distributions:	Yes
Shelter allocation:	Νο
Media/Newspapers:	Νο
Restoring family links services:	Νο
UNHCR's services:	Yes

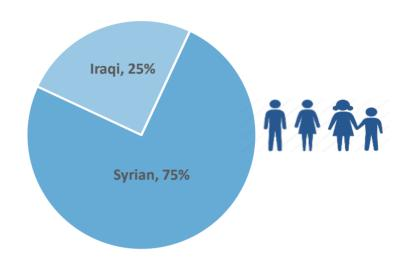
NGOs/Local Org services: No



	efugee Agency		Date last updated:	31/03/2016
	elugee Agency	UNHCR Greece - Site Map	Lat: 41.171	Long: 24.069
Type of site:	Emergency reception site	CTirana Drama Drama Nea Karvali	C Erraspec / Eastanies Evros-Orestiada	THE FORMER YUGOSLAY REPUBLIC OF MAREDONIA Eddomeni Granija Eddomeni Granija
Opening date:	03-Mar-16	ALBANIA Veria A Eleftheroupoili	poste / Kipot	EKO Gas station
Current capacity: Source: Government/Authorities	550	Kozani Pieria (Camping Nireas) Pieria (Stadium) Pieria (Ktima Iraklis) 200		GREECE
# People in site: Source: Government Authorities/Army/Police	479	Poliana Katsika Larisa (Koutsochero) Filipiada GREECE	Lesvos Mytlini	Alexandreia A
Current site management: Occupancy	Volunteers	Thermopiles Ritsona Andravidas Andravidas Athens Agios Andreas	TURKEY	Schisto VictoriaSquare
registration conducted	Volunteers	Andravidas Athens Athens B Lavrio (Accom, Facility) Lavrio	Samos Samos	Piraeus <sup>©</sup> <sup>o</sup> Athens
Electricity:	Available all day	Not fully operational or to be closed     UNHCR Country Office     UNHCR Field Unit	Calymnos • Cos	Athéns
Security provided by:	Hellenic Police	Crossing Point Sites C Capital city	Kos	Elliniko I
Coordination		Major Road     Coast Line     memational Boundary     Mediterranean	Rhodes	Elliniko II
meeting conducted:	Νο	Sea		В



## **Estimated Nationality Breakdown**



SHELTER		WATER, SANITATION & HYGIENE	(WASH)
For Accommodation:		Toilets:	
# Tents:	0	# Toilets:	24
# Rub Halls:	0	Toilets in separated area for women:	Yes
# RHUs:	0		

0

0

Showers:

	Yes

Partially

# people accommodated in buildings:	479
Other use:	
# Tents:	0
# Rub Halls:	0
# RHUs:	0

## FOOD

**# Pre Fabs:** 

# Pre Fabs:

Frequency of meals:	3 times per day
% Population covered by food distributions:	100
Types of meals distributed:	Dry food, Hot
<b>31</b>	Meals, Snacks,
	Sandwiches
Nutritional screening available:	Νο
Concrete facilities for breastfeeding overlights	Vee

Separate facilities for breastfeeding available: Yes

## HEALTH

Distance to nearest health facility:	More than 5 km
MoH psychosocial programmes available:	No
Other psychosocial programmes available:	No
24x7 referral service in place:	No

## **PROTECTION**

Safe spaces for children:	No
Restoring family link services:	No
Legal counselling/information provision:	No
Tensions between communities in site:	Unknown

#### **Referral mechanism in place for:**

SGBV:	No
UASC:	No
Psychosocial support:	No
Other referral mechanism:	No

# Showers:	10
# Showers with hot water:	10
Showers in separated area for women:	Yes
Other WASH facilities:	
# Water taps:	20
# Hygiene promoters:	0

Garbage disposal/waste management organised: Yes

Cleaning of wash facilities ensured:

## **COMMUNICATION WITH COMMUNITIES**

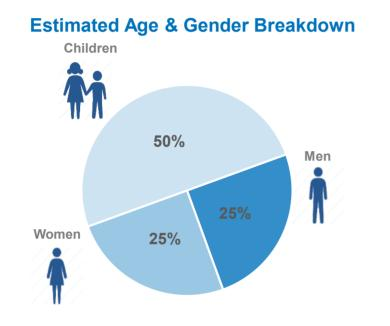
Availability of internet:	Through 3G continuously
# Charging plugs available:	25
Two way communication system operational:	Νο
Information provision on:	
Health Services:	Νο
Relocation Procedures:	Yes
Asylum Procedures:	Yes
Food distributions:	Νο
Shelter allocation:	Νο
Media/Newspapers:	Νο
Restoring family links services:	Νο
UNHCR's services:	Yes
NGOs/Local Org services:	Νο

Site profiles - Epirus

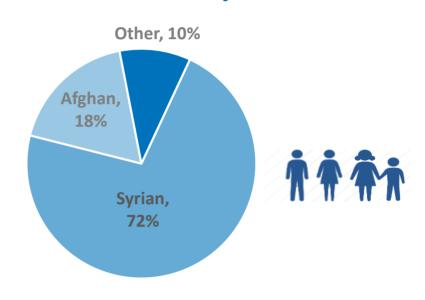


## Site Profile: Doliana





#### **Estimated Nationality Breakdown**



SHELTER		WATER, SANITATION & HYGIENE (	(WASH)
For Accommodation:		Toilets:	
# Tents:	5	# Toilets:	17
# Rub Halls:	0	Toilets in separated area for women:	No
# RHUs:	0	-	
# Pre Fabs:	0	Showers:	
# people accommodated in buildings:	197	# Showers:	19
		# Showers with hot water:	0
		Showers in separated area for women:	No
Other use:		·	
# Tents:	5	Other WASH facilities:	
# Rub Halls:	0	# Water taps:	35
# RHUs:	0	# Hygiene promoters:	0
# Pre Fabs:	0	Cleaning of wash facilities ensured:	Partially

## FOOD

by:

Frequency of meals: % Population covered by food distributions:	Once per day 100
Types of meals distributed:	Dry food, Hot Meals
Nutritional screening available:	No

No Separate facilities for breastfeeding available: Yes

## HEALTH

Distance to nearest health facility:	On site
MoH psychosocial programmes available:	No
Other psychosocial programmes available:	No
24x7 referral service in place:	Yes

## PROTECTION

Safe spaces for children:	Yes
Restoring family link services:	No
Legal counselling/information provision:	Yes
Tensions between communities in site:	No

#### **Referral mechanism in place for:**

SGBV:	No
UASC:	No
Psychosocial support:	No
Other referral mechanism:	No

Garbage disposal/waste management organised: Yes

## **COMMUNICATION WITH COMMUNITIES**

Availability of internet:	Occasional
	access
# Charging plugs available:	200
Two way communication system operational:	Νο
Information provision on:	

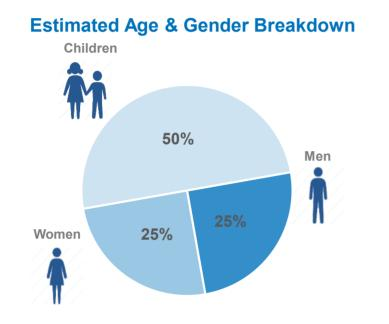
## information provision on:

Health Services:	No
Relocation Procedures:	Yes
Asylum Procedures:	Yes
Food distributions:	No
Shelter allocation:	No
Media/Newspapers:	No
Restoring family links services:	No
UNHCR's services:	Yes
NGOs/Local Org services:	No

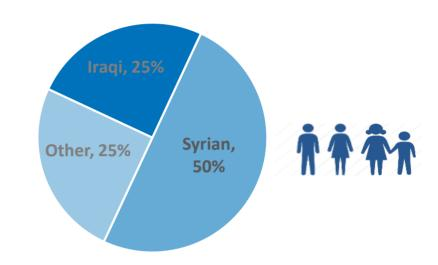


## Site Profile: Filipiada





**Estimated Nationality Breakdown** 



SHELTER		WATER, SANITATION & HYGIENE	(WASH)
For Accommodation:		Toilets:	
# Tents:	83	# Toilets:	60
# Rub Halls:	0	Toilets in separated area for women:	No
# RHUs:	0		
# Pre Fabs:	0	Showers:	
# people accommodated in buildings:	0	# Showers:	17

	· »anang	
	•	

#### Other use:

# Tents:	5
# Rub Halls:	1
# RHUs:	0
# Pre Fabs:	4

## FOOD

Frequency of meals:	3 times per day
% Population covered by food distributions:	100
Types of meals distributed:	Dry food, Hot meals,
Nutritional screening available:	Sandwiches No

Separate facilities for breastfeeding available: No

## **HEALTH**

Distance to nearest health facility:	On site
MoH psychosocial programmes available:	No
Other psychosocial programmes available:	No
24x7 referral service in place:	Yes

## PROTECTION

Safe spaces for children:	No
Restoring family link services:	No
Legal counselling/information provision:	No
Tensions between communities in site:	Yes

## **Referral mechanism in place for:**

SGBV:	No
O UASC:	No
Psychosocial support:	No
Other referral mechanism:	No

# Showers:	17
# Showers with hot water:	5
Showers in separated area for women:	No

## **Other WASH facilities:**

🔵 # Water taps:	15
# Hygiene promoters:	0
Cleaning of wash facilities ensured:	Yes
Garbage disposal/waste management organised:	Yes

## **COMMUNICATION WITH COMMUNITIES**

Availability of internet:	Wifi, 3G continuously
# Charging plugs available:	40
Two way communication system operational:	Νο
Information provision on:	
Health Services:	No
Relocation Procedures:	Νο
Asylum Procedures:	Νο
Food distributions:	Νο
Shelter allocation:	Νο
Media/Newspapers:	Νο

Media/Newspapers:	No
Restoring family links services:	No
UNHCR's services:	Yes
NGOs/Local Org services:	No



## Site Profile: Katsika loanninon

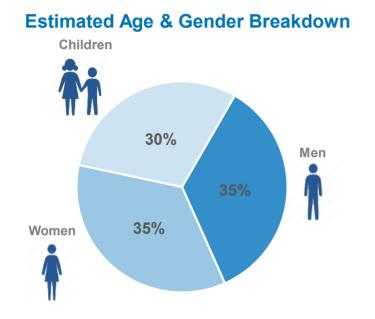


Type of site:	Emergency reception
Opening date:	17-Mar-16
Current capacity: Source: Government/Authorities	1500
# People in site:	1075
Source: Government Authorities/Army/Police	
Current site management:	Hellenic Army
Occupancy registration conducted by:	Hellenic Army, Hellenic Police
Electricity:	Available all day
Security provided by:	Hellenic Police
Coordination	

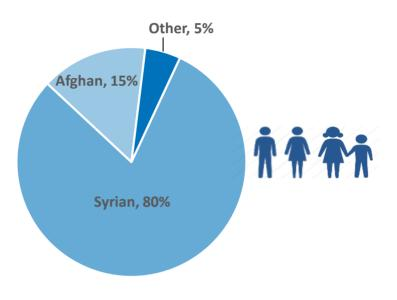
No

meeting conducted:





## **Estimated Nationality Breakdown**



SHELTER		WATER, SANITATION & HYGIENE	(WASH)
For Accommodation:		Toilets:	
# Tents:	223	🔵 # Toilets:	20
# Rub Halls:	0	Toilets in separated area for women:	No
# RHUs:	0		
# Pre Fabs:	0	Showers:	

0

# people	accommodated in buildings:	
----------	----------------------------	--

#### Other use:

# Pre Fabs:

# Tents:	28
# Rub Halls:	0
# RHUs:	0
# Pre Fabs:	0

## FOOD

Frequency of meals:	3 times per day
% Population covered by food distributions:	100
Types of meals distributed:	Dry food, Hot
21	Meals,
	Sandwiches
Nutritional screening available:	Νο

Separate facilities for breastfeeding available: Yes

## HEALTH

Distance to nearest health facility:	On site
MoH psychosocial programmes available:	No
Other psychosocial programmes available:	Yes
24x7 referral service in place:	Yes

## **PROTECTION**

Safe spaces for children:	No
Restoring family link services:	No
Legal counselling/information provision:	Yes
Tensions between communities in site:	No

## **Referral mechanism in place for:**

SGBV:	No
UASC:	No
Psychosocial support:	No
Other referral mechanism:	No

# Showers:	12
# Showers with hot water:	0
Showers in separated area for women:	Yes

## **Other WASH facilities:**

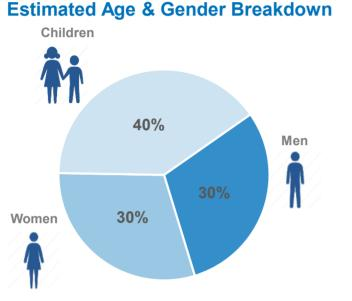
🔵 # Water taps:	28
# Hygiene promoters:	0
Cleaning of wash facilities ensured:	Yes
Garbage disposal/waste management organised:	Yes

## **COMMUNICATION WITH COMMUNITIES**

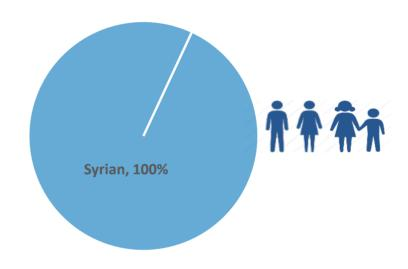
	LU
Availability of internet:	Through 3G continuously
# Charging plugs available:	120
Two way communication system operational:	Νο
Information provision on:	
Health Services:	Νο
Relocation Procedures:	Νο
Asylum Procedures:	Νο
Food distributions:	Νο
Shelter allocation:	Νο
Media/Newspapers:	Νο
Restoring family links services:	Νο
UNHCR's services:	Νο
NGOs/Local Org services:	No



The UN R	efugee Agency	<u>UNHCR Greece - Site Map</u>	Date last updated: Lat: 40.045	30/03/2016 Long: 20.745
Type of site:	Emergency reception site	CTirana	evros-Orestiada	THE HORMER FUGOSLAY REPUBLIC OF MASEDONIA Eldomeni Eidomeni Cherso
Opening date:	15-Mar-16	ALBANIA Veria	Uunitopru/Pythio	EKO Gas station Nea Kavala
Current capacity: Source: Government/Authorities	150	Pieria Konitsa Kozani Konitsa Pieria (Ktima Iraklis) 200	G	GREECE
# People in site: Source: Government Authorities/Army/Police	162	Doliana Katsika Larisa (Koutsochero) Filipiada GREECE	Lesvos Mytlini	Alexandreia Diavata
Current site management: Occupancy	Welfare Org. under Ministry of Labour	Andravidas Athens Athens	Chios	Schisto VictoriaSquare Elephas
registration conducted by:	d Volunteers	Gosed/detention site	Samos Camos	Piraeus
Electricity:	Available all day	Not fully operational or to be closed     UNHCR Country Office     UNHCR Field Unit	Leros Q Leros	Athens
Security provided by:	Hellenic Police	Crossing Point     Sites     Capital city	Kalymnos • o Kos Kos	Elliniko I
Coordination meeting conducted:	Νο	Major Road     Coast Line     International Boundary     Mediceraneum     Sea     206/n	Rhodes	Elliniko II



## **Estimated Nationality Breakdown**



SHELTER For Accommodation:		WATER, SANITATION & HYGIENE (WASH) Toilets:	
# Tents:	0	# Toilets:	25
# Rub Halls:	0	Toilets in separated area for women:	No
# RHUs:	0	- ·	
# Pre Fabs:	0	Showers:	
# people accommodated in buildings:	162	# Showers:	25

# people accommodated in buildings:	
-------------------------------------	--

#### Other use:

0
0
0
0

## FOOD

Frequency of meals:	3 times per day
% Population covered by food distributions:	100
Types of meals distributed:	Hot meals, Sandwiches
Nutritional screening available:	No

Separate facilities for breastfeeding available: Yes

## HEALTH

Distance to nearest health facility:	Less than 1km
MoH psychosocial programmes available:	No
Other psychosocial programmes available:	Yes
24x7 referral service in place:	Yes

## PROTECTION

Safe spaces for children:	Yes
Restoring family link services:	No
Legal counselling/information provision:	Yes
Tensions between communities in site:	No

#### **Referral mechanism in place for:**

SGBV:	No
UASC:	No
Psychosocial support:	Yes
Other referral mechanism:	No

	23
# Showers with hot water:	25
Showers in separated area for women:	No

#### **Other WASH facilities:**

🔵 # Water taps:	35
🔵 # Hygiene promoters:	0
Cleaning of wash facilities ensured:	Yes
Garbage disposal/waste management organised	d: Yes

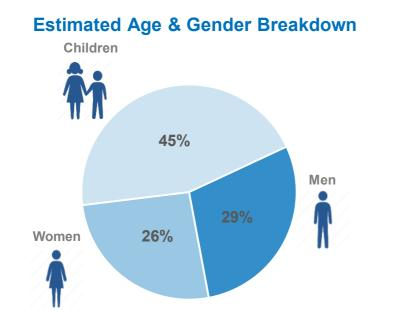
## **COMMUNICATION WITH COMMUNITIES**

Availability of internet:	Through 3G continuously
# Charging plugs available:	100
Two way communication system operational:	Νο
Information provision on:	
Health Services:	Νο
Relocation Procedures:	Νο
Asylum Procedures:	Νο
Food distributions:	Νο
Shelter allocation:	Νο
Media/Newspapers:	Νο
Restoring family links services:	Νο
UNHCR's services:	Νο
NGOs/Local Org services:	Νο



Site Profile: Tsepelovo	Site	Profile	e: Ts	epel	lovo
-------------------------	------	---------	-------	------	------

			Date last updated:	18-04-2016
	efugee Agency	UNHCR Greece - Site Map	Lat: 39.885	Long: 20.8003
Type of site:	Emergency reception site	CTIrana THE FORMER YUGOSLAV REPUBLIC OF MACEDONIA Drama Polysastro-Eldomeni Nea Karvali	e torasgac / Kastanies Evros-Orestiada	THE FORMER YUGOSLAV REPUBLIC OF MACEDONIA Eldomeni Eldomeni EKO Gas station
Opening date:	18-Apr-16	ALBANIA Veria A	Policiala / Epol	Nea Kavala
Current capacity: Source: Government/Authorities	200	Pieria (Camping Nireas) Kozani Pieria (Stadium) Pieria (Ktima Iraklis) Doliana Katsika		GREECE
# People in site:	170	Larisa (Koutsochero)		Diavata
Source: Government Authorities/Army/Police		Filipiada GREECE	Lesvos	A
Current site management:	Hellenic Army	Ritsona Malakasa Ch	TURKEY	Schisto VictoriaSquare
Occupancy		Athens Agios Andreas		Elegnas
registration conducted by:	Hellenic Army	Closed/detention site     Not fully operational or closed	Samos Samos	Piraeus <sup>9</sup> Athens
Electricity:	Available all day	UNHCR Country Office UNHCR Field Unit	Leros Leros	TURNS
Security provided by:	Hellenic Police	Crossing Point Sites Capital city	Kos Bhodes	Elliniko I
Coordination		Major Road Coast Line International Boundary Mediterraneous	Rhodes	Elliniko II
meeting conducted	No	Join     Join     The boundaries and names shown and the designations used on this map do not imply official endorsement or acceptance by the Unded Nations.		В

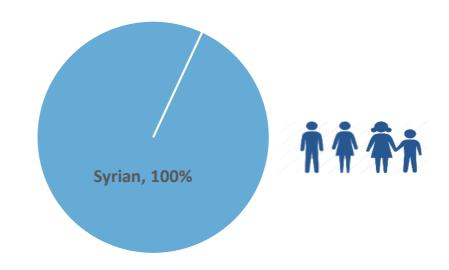


0

0

0

**Estimated Nationality Breakdown** 



WATER, SANITATION &	HYGIENE (WASH)
Toilets:	
# Toilets:	24

Toilets in separated area for women:	Yes
Tollets in separated area for women.	163

## **SHELTER**

For Accommodation	1:
-------------------	----

# Tents:	
# Rub Halls:	
# RHUs:	

# Pre Fabs:	0
# people accommodated in buildings:	170

#### Other use:

# Tents:	0
# Rub Halls:	0
# RHUs:	0
# Pre Fabs:	0

## FOOD

Frequency of meals: % Population covered by food distributions:	3 times per day 100
Types of meals distributed:	Hot meals, Sandwiches
Nutritional screening available:	No

Separate facilities for breastfeeding available: No

## HEALTH

Distance to nearest health facility:	On site
MoH psychosocial programmes available:	No
Other psychosocial programmes available:	No
24x7 referral service in place:	Yes

## **PROTECTION**

Safe spaces for children:	No
Restoring family link services:	No
Legal counselling/information provision:	No
Tensions between communities in site:	No

## **Referral mechanism in place for:**

SGBV:	No
UASC:	No
Psychosocial support:	No
Other referral mechanism:	No

## Showers:

# Showers:	20
# Showers with hot water:	20
Showers in separated area for women:	Yes
Other WASH facilities:	
# Water taps:	31
	•

- # Hygiene promoters: 0 Cleaning of wash facilities ensured: Yes
- Garbage disposal/waste management organised: Yes

## COMMUNICATION WITH COMMUNITIES

Availability of internet:	Through 3G continuously
# Charging plugs available:	50
Two way communication system operational:	Νο
Information provision on:	
Health Services:	Νο
Relocation Procedures:	Yes
Asylum Procedures:	Yes
Food distributions:	No
Shelter allocation:	No
Media/Newspapers:	No
Restoring family links services:	No
UNHCR's services:	Yes
NGOs/Local Org services:	No

Site profiles - Western Greece/Peloponnese

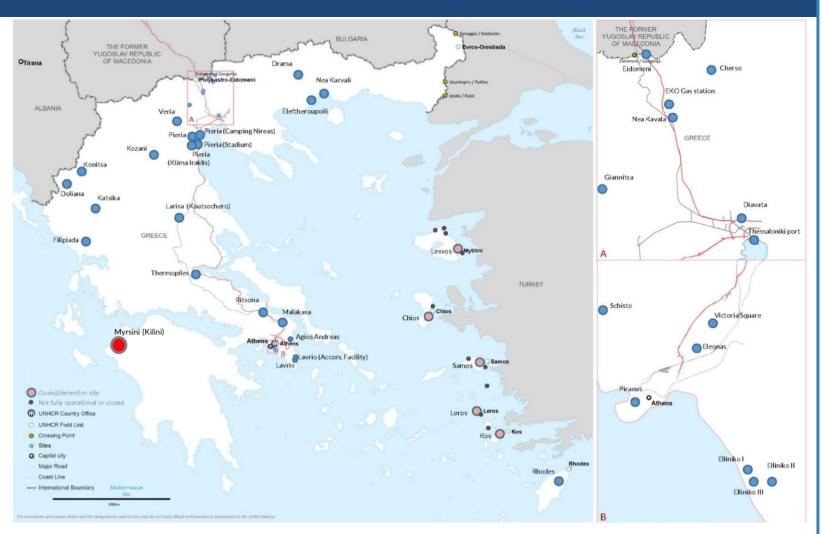


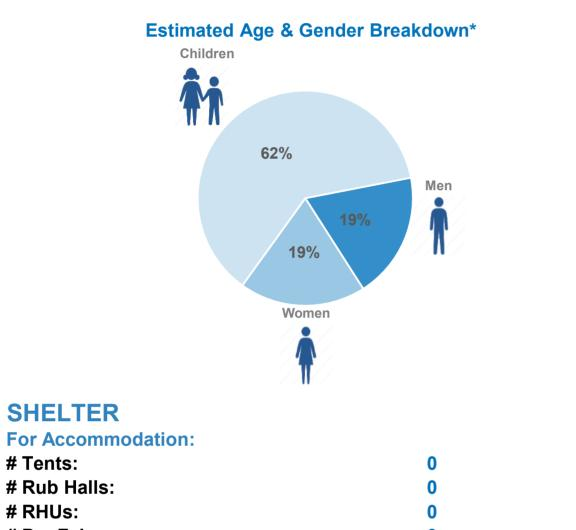
## Site Profile: Andravidas - Myrsini (Kilini)

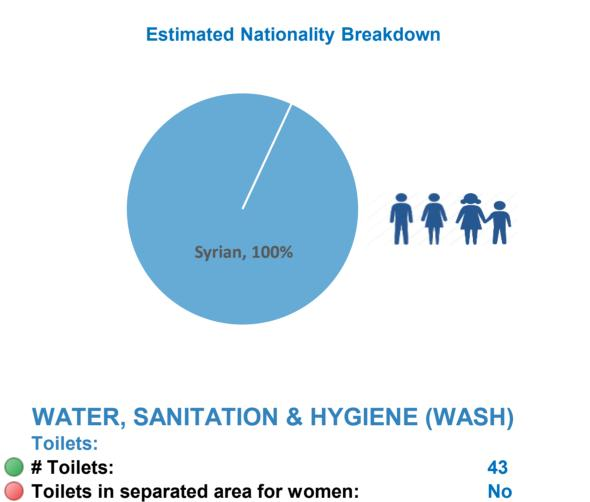
**UNHCR Greece - Site Map** 

Date last updated: 20-04-2016 Lat: 37.938 Long: 21.2069

Type of site:	Emergency reception site
Opening date:	31-Mar-16
Current capacity: Source: Government/Authorities	300
# People in site: Source: Government Authorities/Army/Police	350
Current site management:	Hellenic Army
Occupancy registration conducted by:	Hellenic Army
Electricity:	Available all day
Security provided by: Coordination	None
meeting conducted	Νο







# Pre Fabs:	0
# people accommodated in buildings:	350

#### Other use:

# Tents:

# RHUs:

# Tents:	0
# Rub Halls:	0
# RHUs:	0
# Pre Fabs:	0

## FOOD

Frequency of meals:	3 times per day
% Population covered by food distributions:	100
Types of meals distributed:	Hot meals, Sandwiches
Nutritional screening available:	Νο

Separate facilities for breastfeeding available: Yes

## HEALTH

Distance to nearest health facility:	On site
MoH psychosocial programmes available:	No
Other psychosocial programmes available:	No
24x7 referral service in place:	Yes

## PROTECTION

Safe spaces for children:	No
Restoring family link services:	No
Legal counselling/information provision:	No
Tensions between communities in site:	No

## **Referral mechanism in place for:**

SGBV:	No
UASC:	No
Psychosocial support:	No
Other referral mechanism:	No

Showers:	
# Showers:	38
# Showers with hot water:	0
Showers in separated area for women:	Yes
Other WASH facilities:	
# Water taps:	50
# Hygiene promoters:	0

Cleaning of wash facilities ensured: Yes

Garbage disposal/waste management organised: Yes

## **COMMUNICATION WITH COMMUNITIES**

Availability of internet:	Through 3G continuously
# Charging plugs available:	100
Two way communication system operational:	Νο
Information provision on:	
Health Services:	No
Relocation Procedures:	Yes
Asylum Procedures:	Yes
Food distributions:	No
Shelter allocation:	No
Media/Newspapers:	No
Restoring family links services:	No
UNHCR's services:	Yes
NGOs/Local Org services:	No

Site profiles - Western Macedonia



## Site Profile: Kozani (Leukovrisi Stadium)

**UNHCR Greece - Site Map** 

ALBANI

Filipiada 🌔

 $\bigcirc$ 

UNHCR Country Offic

Date last updated: 30

Lat: 40.299

BULGARI

Nea Karval

30/03/2016

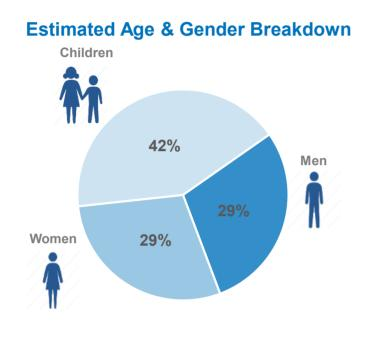
Long:

21.794

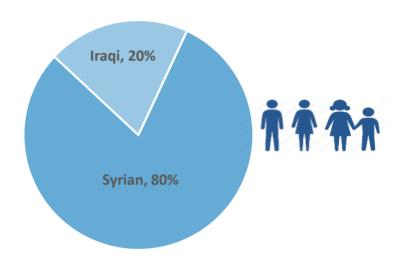
Chers

KO Gas station

Type of site:	Emergency reception site
Opening date:	22-Feb-16
Current capacity: Source: Government/Authorities	400
# People in site: Source: Government Authorities/Army/Police	215
Current site management:	Municipality
Occupancy registration conducted by:	d Volunteers
Electricity:	Available all day
Security provided by:	Hellenic Police
Coordination meeting conducted:	Νο



## Estimated Nationality Breakdown



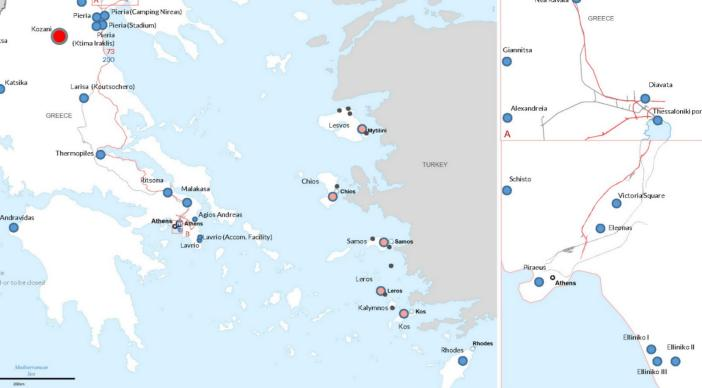
## WATER, SANITATION & HYGIENE (WASH) Toilets: # Toilets: 40 Toilets in separated area for women: No

# Showers: # Showers:

## SHELTER

For Accommodation:
--------------------

# Tents:	0
# Rub Halls:	0
# RHUs:	0
# Pre Fabs:	0
<pre># people accommodated in buildings:</pre>	215
Other use:	
# Tents:	0
# Rub Halls:	0
# RHUs:	0
# Pre Fabs:	0



## FOOD

Frequency of meals: 3 times per day
 % Population covered by food distributions: 100

% Population covered by food distributions: Types of meals distributed:

100 Hot Meals, Sandwiches

Unknown

Nutritional screening available:

Separate facilities for breastfeeding available: No

## HEALTH

Distance to nearest health facility:	On site
MoH psychosocial programmes available:	No
Other psychosocial programmes available:	Yes
24x7 referral service in place:	Yes

## PROTECTION

Safe spaces for children:	No
Restoring family link services:	No
Legal counselling/information provision:	Yes
Tensions between communities in site:	Yes

## **Referral mechanism in place for:**

SGBV:	No
UASC:	Yes
Psychosocial support:	Yes
Other referral mechanism:	No

🔵 # Showers:	15
# Showers with hot water:	0
Showers in separated area for women:	No

## **Other WASH facilities:**

🔵 # Water taps:	40
# Hygiene promoters:	0
Cleaning of wash facilities ensured:	Yes
Garbage disposal/waste management organised:	Yes

## **COMMUNICATION WITH COMMUNITIES**

Availability of internet:	Wifi, 3G continuously	
# Charging plugs available:	100	
Two way communication system operational:	Νο	
Information provision on:		
Health Services:	Yes	
Relocation Procedures:	Νο	
Asylum Procedures:	No	
Food distributions:	No	
Shelter allocation:	Νο	
Media/Newspapers:	No	
Restoring family links services:	No	
UNHCR's services:	Νο	
	No	

NGOs/Local Org services: No