FSMT Site Report: Arbat IDP

Date of Update: Latitude: 35.434 Longitude: 45.590574

GENERAL INFORMATION

Type of Site:

Governorate: Sulaymaniyah

(vide)

IQ0510-0001 Sub site ID:

Total HH: 440 Family ratio:

Total Individuals: 2.117

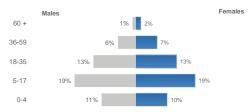
Employment, Food, Priority needs:

Summerization Kits

4.8

AGE & GENDER BREAKDOWN

Males: 0-4:	228	Females: 0-4:	210
Males: 5-17:	408	Females 5-17:	396
Males 18-35:	283	Females: 18-35	273
Males 36-59:	119	Females 36-59:	143
Males 60+:	22	Females 60+:	35



VULNERABLE POPULATION

Child Headed HH:	2.5%	Pregnant/ lactating	9.1%
Unaccompanied or	5.0%	mothers:	3.1 /0
Separated Children:	3.0%	Chronic Disease:	2.1%
Physical disability:	4.3%	Elderly at risk:	100.0%
Mental disability:	0.2%	Widows:	18.2%

SHELTER

Openair:

Occupied plots:	457
Not Occupied Plots:	0
Total Plots:	457
Extension plots planned:	Yes

% overcrowded family shelters	Less than 25%	
Shelter Types		
Tent cemented base:	416	
Tent on ground:	41	
Caravan:	0	
Improvised shelter:	0	
Single family unit:	0	
Communal shelter:	0	
Rubhall:	0	

0

NON-FOOD ITEMS

% site residents that have access to	
Blankets:	More than 75%
Mattress:	More than 75%
Water containers:	More than 75%
Ovens/Stoves:	More than 75%

Fuel for cooking: More than 75% Kitchen items: More than 75% Hygiene Items: More than 75%

Feminine hygiene items: Less than 25%

EDUCATION

school:

a rimary concer in camp or nearby a	Yes
accessible:	
Secondary school in camp or nearby &	Vaa
	Yes

accessible: Boys attending primary school: More than 75% Boys attending secondary school: More than 75% Girls attending primary school: More than 75% Girls attending secondary school:

Reasons not attending The child has to work

Non-formal Education for children in camp

Primary school in camp or nearby &

No or nearby & accessible: % Non-formal participation: (vide)

% Recreational activities participation: More than 75%

CAMP MANAGEMENT

Government or Local Authorities Camp Management Agency:

Camp Management Office Available:

Ratio of IDP HHs per CM staff: Camp Management No. of Male Staff:

Camp Management No. of Female Staff:

Population Tracking with: **Access Database**

Women Committee, Youth Committee, WASH Camp Committees Established:

Committee, Other Committee

73

PROTECTION

Security provider:	Local authorities
--------------------	-------------------

DEPARTURE FROM CAMP

Permanent departure allowed: Yes, with sponsor

Temporary for medical emergency allowed: Yes Temporary for other reasons: Yes

Phones allowed: Yes % camp residents missing identity documents: Less than 25%

UXOs inside or near camp: No **Tension with Host Community:** no

Access to Market Stalls within Camp: Yes **Protection Services Available:**

Child protection case management, GBV case management, Legal support, Early child medical care, Female doctors in nearby medical facilities, Psychosocial support and/or mental health care, Registration facilities for IDPs, Community center for women, Child friendly spaces,

FOOD

Sufficient & Reliable Access to Food:	Yes

Every month Food Assistance Frequency:

Food Assistance Types: Dry food ration

🦐 WATER, SANITATION, HYGIENE (WASH)

WATER

# litres per person/per day:	56
Main source drinking:	Water network
# Water points:	1
TOILETS	
# Total Latrines:	416

Segregated Male: 0 # Segregated Female: 0 SHOWERS # Total Showers: 416

Segregated Male: # Segregated Female: 0 Waste Management 416

Communal wastebins:

HEALTH

Primary Health Service (PHS): ves Female Health Workers in PHS: yes

Secondary Health Services: Yes Health Care Provider for

Pregnant/Lactacting Women: yes Ambulance 24/7:

Illnesses in site: Skin diseases (scabies, contagious rashes, etc.)?

Protection MoE, UNICEF Child Protection Qandil, UNHCR Education Qandil Shelter NFIs Water Qandil DoH Qandil Sanitation YAO Emergency

Waste Management Primary Health Care Zhvan Secondary Health Partners UNICEE MHPSS CDO Nutrition None Food None Acted

Social Cohesion Livelihood Communication **VRAI**

More than 75%

FSMT Site Report: Shariya

Date of Update: SUPPORTING DISPLACED COMMUNITIES Latitude: 36.797 Longitude: 42.96181

GENERAL INFORMATION

Type of Site: Dahuk Governorate: (vide)

Sub site ID: IQ0803-0006

Total HH: 3.156 Family ratio:

5.2 Total Individuals: 16.342

Employment, Psychosocial Priority needs:

Support, Summerization kits

AGE & GENDER BREAKDOWN

Males: 0-4: Females: 0-4: 1.012 1.005 Males: 5-17: 3,064 Females 5-17: 2,879 Males 18-35: 2.564 Females: 18-35 2.828 Males 36-59: Females 36-59: 1.099 1.134 Females 60+: Males 60+: 332 425

Females Males 60 4 36-59 18-35 16% 5-17 0-4

VULNERABLE POPULATION

Child Headed HH: Pregnant/ lactating 1.1% 4.2% Unaccompanied or mothers 0.7% Separated Children: Chronic Disease: 6.0% Physical disability: 1.9% Elderly at risk: 0.0% Mental disability: 0.0% Widows: 8.4%

SHELTER

Occupied plots: 4,000 Not Occupied Plots: 0 4.000 Total Plots: Extension plots planned: No

% overcrowded family shelters Less than 25% **Shelter Types** Tent cemented base: 4000 Tent on ground: 0 Caravan: 0 Improvised shelter:

Single family unit: 0 Communal shelter: Rubhall: Openair:

NON-FOOD ITEMS

% site residents that have access to

Blankets: More than 75% Mattress: More than 75% Water containers: **Between 50% and 75%**

Ovens/Stoves: **Between 50% and 75%** Fuel for cooking: More than 75% Kitchen items: Between 50% and 75%

Hygiene Items: Less than 25%

Less than 25% Feminine hygiene items:

EDUCATION

Primary school in camp or nearby & Yes accessible: Secondary school in camp or nearby & Yes accessible:

Boys attending primary school: More than 75% Boys attending secondary school: More than 75% Girls attending primary school: More than 75%

 Girls attending secondary school: The child has to work, Cannot afford to pay for tuition/cost Reasons not attending

school: (textbook, etc) Non-formal Education for children in camp

Yes or nearby & accessible: % Non-formal participation:

Between 25% and 50% (vide) % Recreational activities participation:

⋘ CAMP MANAGEMENT

B.R.H.A Camp Management Agency:

Camp Management Office Available: ves

Ratio of IDP HHs per CM staff: Camp Management No. of Male Staff:

Camp Management No. of Female Staff:

Population Tracking with: LMMS

Camp Management Committee, Distribution Camp Committees Established:

Committee, WASH Committee

yes

yes

243

PROTECTION

Security provider: Local authorities

DEPARTURE FROM CAMP

Permanent departure allowed: Yes, without sponsor

Temporary for medical emergency allowed: Yes Temporary for other reasons: Yes

Phones allowed:

% camp residents missing identity documents: Between 25% and 50%

UXOs inside or near camp: No **Tension with Host Community:**

Access to Market Stalls within Camp: Yes **Protection Services Available:**

Registration facilities for IDPs, Community center for women, Child friendly spaces

b FOOD

Sufficient & Reliable Access to Food: No

Food Assistance Frequency: Every month

Food Assistance Types: Dry food ration

WATER, SANITATION, HYGIENE (WASH)

WATER

litres per person/per day: Main source drinking: Water network # Water points: 75 TOILETS # Total Latrines: 426 # Segregated Male: 213 # Segregated Female: 213 SHOWERS

Total Showers: 441 # Segregated Male: 220 # Segregated Female: 221 Waste Management # Communal wastebins: 0

HEALTH

Primary Health Service (PHS): Female Health Workers in PHS:

Secondary Health Services: Yes Health Care Provider for No Pregnant/Lactacting Women:

yes Ambulance 24/7:

Illnesses in site: Do not Know

Mission Enfance Child Protection Education Save the Children, UNICER

Shelter NFIs Water Save the Children Save the Children None None Sanitation Waste Management

None

Secondary Health Partners None MHPSS None Nutrition None Food Social Cohesion

Primary Health Care

None Livelihood Communication **FAUX**

Information in the profile was gathered by Camp Managers using the Formal Site Monitoring Tool (FSMT). This is a monthly exercise at every camp and emergency site in Iraq The latest site profile can be found on the CCCM Iraq country page:

More than 75%

FSMT Site Report: Rwanga Community

42.618683

251

Date of Update:

GENERAL INFORMATION

Type of Site: **Collective Centre**

Dahuk Governorate: (vide)

IQ0803-0004 Sub site ID:

Total HH: 2.760 Family ratio:

5.3 Total Individuals: 14.733

Employment, Food Priority needs:

age & Gender Breakdown Males: 0-4: Females: 0-4: 754 831 Males: 5-17: 2,532 Females 5-17: 2,616 Males 18-35: 2.364 Females: 18-35 2.626 Males 36-59: Females 36-59: 1.113 1.193 Females 60+: Males 60+: 323 381

Fomales Males 60 4 36-59 16% 18-35 5-17 0-4

VULNERABLE POPULATION

Child Headed HH: Pregnant/ lactating 0.0% 5.0% Unaccompanied or mothers 5.8% Separated Children: Chronic Disease: 5.2% Physical disability: 0.9% Elderly at risk: 0.0% Mental disability: 0.9% Widows: 8.0%

SHELTER

Occupied plots: 3,004 Not Occupied Plots: 3.004 Total Plots: 6.008 Extension plots planned: No

% overcrowded family shelters Between 50% and 75%

Shelter Types Tent cemented base: 0 Tent on ground: 0 3,004 Caravan: Improvised shelter: Single family unit:

Communal shelter: Rubhall: 0 0 Openair:

NON-FOOD ITEMS

% site residents that have access to

Rlankets: Less than 25% Mattress: **Between 25% and 50%** Water containers: **Between 50% and 75%**

Ovens/Stoves: More than 75% Fuel for cooking: More than 75% Kitchen items: More than 75%

Between 25% and 50% Feminine hygiene items:

EDUCATION

Hygiene Items:

Primary school in camp or nearby & Yes accessible: Secondary school in camp or nearby & Yes

accessible: Boys attending primary school: Between 50% and 75% Boys attending secondary school: Between 50% and 75% Girls attending primary school: Between 50% and 75%

Reasons not attending Child is disabled, Child is disinterested school:

Non-formal Education for children in camp

Girls attending secondary school:

or nearby & accessible:

% Non-formal participation: **Between 25% and 50%** % Recreational activities participation: **Between 25% and 50%**

CAMP MANAGEMENT

Government Camp Management Agency:

Camp Management Office Available:

Ratio of IDP HHs per CM staff: Camp Management No. of Male Staff:

Camp Management No. of Female Staff:

Population Tracking with: Excel

Camp Management Committee, Wash Camp Committees Established:

Latitude: 37.060 Longitude

Committee

PROTECTION

Security provider: Local authorities

DEPARTURE FROM CAMP

Permanent departure allowed: Yes, with sponsor

Temporary for medical emergency allowed: Yes Temporary for other reasons: Yes

Phones allowed: % camp residents missing identity documents: **Between 50% and 75%**

UXOs inside or near camp: No Tension with Host Community:

Access to Market Stalls within Camp: Yes **Protection Services Available:**

Child protection case management, GBV case management, Legal support, Maternal healthcare, Early child medical care, Female doctors in nearby medical facilities, Other specialized services for women (OBGYN), Psychosocial support and/or mental health care, Registration facilities

FOOD

Sufficient & Reliable Access to Food: Yes

Food Assistance Frequency: Every month

Food Assistance Types: Dry food ration

WATER, SANITATION, HYGIENE (WASH)

WATER

litres per person/per day: 60 Main source drinking: **Borehole** # Water points: 3

TOILETS

Total Latrines: 3004 # Segregated Male: 3004 # Segregated Female: 3004 SHOWERS # Total Showers: 3004 3004 # Segregated Male: # Segregated Female: 3004 Waste Management

500

No

no

Communal wastebins:

HEALTH

Primary Health Service (PHS):

Female Health Workers in PHS:

Secondary Health Services: Yes Health Care Provider for ves Pregnant/Lactacting Women:

yes Ambulance 24/7:

Illnesses in site: Other

3W

Food

B.R.H.A. IOM nt, GIZ, Ministy of Education, UNICEF Child Protection

Education B.R.H.A. NCA Shelter NFIs Water Government DoH, Governm B.R.H.A, NCA Sanitation NCA DoH, Government

Waste Management Primary Health Care Secondary Health Partners MHPSS Nutrition

DoH, Government, Harikar None

None Harikar Government

Livelihood Communication

Social Cohesion

Information in the profile was gathered by Camp Managers using the Formal Site Monitoring Tool (FSMT). This is a monthly exercise at every camp and emergency site in Iraq The latest site profile can be found on the CCCM Iraq country page:

Between 25% and 50%

FSMT Site Report: Khanke

Date of Update:

Latitude: 36.779 Longitude: 42.77649

287

Governorate: Dahuk

Type of Site:

Governorate: Dahuk (vide)

Sub site ID: IQ0803-0005

Total HH: 2,868 Family ratio:

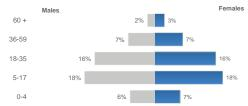
Total Individuals: 16.078

Priority needs: Civil documentation, Psychosocial

Support, Summerization kits

AGE & GENDER BREAKDOWN

Males: 0-4:	1,045	Females: 0-4:	1,067
Males: 5-17:	2,965	Females 5-17:	2,867
Males 18-35:	2,539	Females: 18-35	2,575
Males 36-59:	1,124	Females 36-59:	1,173
Males 60+:	312	Females 60+:	411



VULNERABLE POPULATION

Child Headed HH:	0.7%	Pregnant/ lactating	3.0%
Unaccompanied or	0.5%	mothers:	3.0 /0
Separated Children:	0.5%	Chronic Disease:	3.0%
Physical disability:	2.5%	Elderly at risk:	0.0%
Mental disability:	0.4%	Widows:	4.6%

SHELTER

Occupied plots:	3,120
Not Occupied Plots:	0
Total Plots:	3,120
Extension plots planned:	No

% overcrowded family shelters
 Between 50% and 75%

Shelter Types	
Tent cemented base:	3120
Tent on ground:	0
Caravan:	0
Improvised shelter:	0
Single family unit:	0
Communal shelter:	0
Rubhall:	0
Onemale	•

NON-FOOD ITEMS

% site residents that have access to

Between 50% and 75%
Between 50% and 75%
More than 75%
Between 50% and 75%
More than 75%

◯ Kitchen items:➡ Hygiene Items:Between 50% and 75%More than 75%

Feminine hygiene items: Between 50% and 75%

EDUCATION

Primary school in camp or nearby &	Yes	
accessible:	res	
Secondary school in camp or nearby &	Yes	
accessible:	100	
Boys attending primary school:	Between 50% and 75%	
Boys attending secondary school:	Between 50% and 75%	
Girls attending primary school:	Between 50% and 75%	

Reasons not attending School: The child has to work, Health reasons, Child is disabled

school:

Non-formal Education for children in camp or nearby & accessible:

Girls attending secondary school:

% Non-formal participation:

% Recreational activities participation:

Between 25% and 50%

Between 25% and 50%

Camp Management Agency:Camp Management Office Available:

Camp Management No. of Male Staff: 8 Ratio of IDP HHs per CM staff:

B.R.H.A

Camp Management No. of Female Staff:

Population Tracking with: LMMS

Camp Committees Established: Camp Management Committee

PROTECTION

Phones allowed:

Security provider:	ocal authorities

DEPARTURE FROM CAMP

Permanent departure allowed: Yes, without sponsor

Temporary for medical emergency allowed:
 Temporary for other reasons:

Yes

% camp residents missing identity documents:

Between 50% and 75%

UXOs inside or near camp:
Tension with Host Community:

Access to Market Stalls within Camp:

Access to Market Stalls within Camp:
Protection Services Available:

Child protection case management, Female doctors in nearby medical facilities, Psychosocial support and/or mental health care, Community center for women, Child friendly spaces, Recreational activities

🦫 FOOD

Sufficient & Reliable Access to Food:	Yes
Food Assistance Frequency:	Every month

Food Assistance Types:
Dry food ration

water, Sanitation, Hygiene (Wash)

WATER

WAIER	
# litres per person/per day:	0
Main source drinking:	Water network
# Water points:	3120
TOILETS	
# Total Latrines:	1561
# Segregated Male:	1561
# Segregated Female:	1561
SHOWERS	
# Total Showers:	894
# Segregated Male:	894
# Segregated Female:	894
Waste Management	

Communal wastebins:

Social Cohesion

Livelihood Communication

HEALTH

Primary Health Service (PHS):	yes
Female Health Workers in PHS:	yes
Secondary Health Services:	No
Health Care Provider for	No
Pregnant/Lactacting Women:	110

Ambulance 24/7:
Illnesses in site: Do not Know

B.R.H.A. UNFPA Protection Child Protection B.R.H.A, UNHCR Education B.R.H.A, Local Authorities Shelter NFIs Water B.R.H.A DoH B.R.H.A, UNICEF Sanitation UNICEF Waste Management Ammar Foundation, DoH, Zhyan Ammar Foundation, UNFPA Primary Health Care Secondary Health Partners World Vision MHPSS WFP, World Vision Nutrition B.R.H.A Food GIZ

B.R.H.A

FAUX

780

Information in the profile was gathered by Camp Managers using the Formal Site Monitoring Tool (FSMT). This is a monthly exercise at every camp and emergency site in Iraq.
The latest site profile can be found on the CCCM Iraq country page: www.iraq.cccmcluster.org

FSMT Site Report: Kabarto 2

Latitude: 36.793 Longitude 42.85833

Date of Update:

GENERAL INFORMATION

Type of Site:

Dahuk Governorate: (vide)

Sub site ID: IQ0803-0003

Total HH: 2.576 Family ratio:

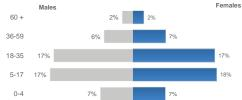
Total Individuals: 13.914

Employment, Food, Priority needs:

Summerization Kits

AGE & GENDER BREAKDOWN

Males: 0-4: Females: 0-4: 947 956 Males: 5-17: 2,415 Females 5-17: 2,450 Males 18-35: 2.311 Females: 18-35 2.399 Males 36-59: Females 36-59: 839 960 Females 60+: Males 60+: 310 327



VULNERABLE POPULATION

Child Headed HH: Pregnant/ lactating 0.7% 11.1% Unaccompanied or mothers 0.6% Separated Children: Chronic Disease: 3.2% Physical disability: 1.5% Elderly at risk: 0.0% Mental disability: 0.0% Widows: 9.2%

SHELTER.

Occupied plots: 3,000 Not Occupied Plots: 3.000 Total Plots: 6.000 Extension plots planned: No

% overcrowded family shelters Between 25% and 50% **Shelter Types**

Tent cemented base: 3000 0 Tent on ground: Caravan: 0 Improvised shelter: Single family unit: 0 Communal shelter: Rubhall: Openair:

NON-FOOD ITEMS

% site residents that have access to

Rlankets: Less than 25% Mattress: Less than 25% Water containers: Less than 25% Ovens/Stoves: Less than 25% Fuel for cooking: Less than 25% Kitchen items: Less than 25%

Between 50% and 75% Hygiene Items: **Between 50% and 75%** Feminine hygiene items:

EDUCATION

Primary school in camp or nearby & Yes accessible: Secondary school in camp or nearby & Yes accessible:

Boys attending primary school: Between 50% and 75% Boys attending secondary school: Between 50% and 75% Girls attending primary school: Between 25% and 50%

Reasons not attending No space in school, The child has to work school:

Non-formal Education for children in camp

Girls attending secondary school:

or nearby & accessible: % Non-formal participation: **Between 25% and 50%** (vide) % Recreational activities participation:

⋘ CAMP MANAGEMENT

B.R.H.A Camp Management Agency:

Camp Management Office Available:

Ratio of IDP HHs per CM staff: Camp Management No. of Male Staff:

Camp Management No. of Female Staff:

Population Tracking with: LMMS

Camp Management Committee, Women Camp Committees Established:

Committee, Youth Committee, Distribution Committee, Maintenance Committee, WASH

234

Committee, Other Committee

3000

No

PROTECTION

Security provider: Local authorities

DEPARTURE FROM CAMP

Permanent departure allowed: Yes, without sponsor

Temporary for medical emergency allowed: Yes Temporary for other reasons: Yes

Phones allowed: Yes

% camp residents missing identity documents: Less than 25%

UXOs inside or near camp: No Tension with Host Community: no

Access to Market Stalls within Camp: no **Protection Services Available:**

Child protection case management, GBV case management, Legal support, Maternal healthcare, Female doctors in nearby medical facilities, Other specialized services for women (OBGYN), Psychosocial support and/or mental health care, Registration facilities for IDPs, Community

FOOD

Sufficient & Reliable Access to Food: Yes

Food Assistance Frequency: Every month

Food Assistance Types: Dry food ration

WATER, SANITATION, HYGIENE (WASH)

WATER

litres per person/per day: 58 Main source drinking: Water network 3000 # Water points:

TOILETS # Total Latrines:

Segregated Male: 3000 # Segregated Female: 3000 SHOWERS # Total Showers: # Segregated Male: # Segregated Female: 3000

Waste Management # Communal wastebins: 360

HEALTH

Primary Health Service (PHS):

Female Health Workers in PHS: no Secondary Health Services: Yes

Health Care Provider for Pregnant/Lactacting Women: yes

Ambulance 24/7: Illnesses in site: Do not Know

Child Protection Education NCA Shelter NFIs Water NCA NCA Sanitation MoMD NCA Qandil Waste Management DoH, Harikar Primary Health Care World Vision

Secondary Health Partners MHPSS World Vision Nutrition Harika Food None Social Cohesion

Livelihood Communication **VRAI**

Information in the profile was gathered by Camp Managers using the Formal Site Monitoring Tool (FSMT). This is a monthly exercise at every camp and emergency site in Iraq. The latest site profile can be found on the CCCM Iraq country page:

Between 25% and 50%

FSMT Site Report: Kabarto 1

42.8549

Date of Update: SUPPORTING DISPLACED COMMUNITIES Latitude: 36.786 Longitude

GENERAL INFORMATION

Type of Site:

Dahuk Governorate:

(vide) Sub site ID: IQ0803-0002

Total HH: 2,498 Family ratio:

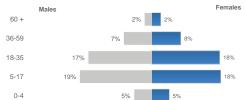
5.5 Total Individuals: 13.697

Psychosocial Support, Shelter Priority needs:

Support, Water

AGE & GENDER BREAKDOWN

Males: 0-4: Females: 0-4: 636 633 Males: 5-17: 2,588 Females 5-17: 2,475 Males 18-35: 2.282 Females: 18-35 2.444 Males 36-59: Females 36-59: 1.044 1.010 Females 60+: Males 60+: 260 325



VULNERABLE POPULATION

Child Headed HH: Pregnant/ lactating 0.8% 5.0% Unaccompanied or mothers 0.4% Separated Children: Chronic Disease: 2.7% Physical disability: Elderly at risk: 0.0% 1.6% Mental disability: 0.3% Widows: 5.8%

SHELTER.

Occupied plots: 3,000 Not Occupied Plots: 0 Total Plots: 3.000 Extension plots planned: Yes

% overcrowded family shelters Between 25% and 50%

Shelter Types Tent cemented base: 3000 Tent on ground: 0 Caravan: 0 Improvised shelter: Single family unit: 0 Communal shelter: Rubhall: Openair:

NON-FOOD ITEMS

% site residents that have access to

Rlankets: More than 75% Mattress: **Between 25% and 50%** Water containers: **Between 25% and 50%** Ovens/Stoves: Between 50% and 75% Fuel for cooking: Between 50% and 75% Between 50% and 75% Kitchen items:

Between 50% and 75% Hygiene Items:

Feminine hygiene items:

EDUCATION

school:

Primary school in camp or nearby & Yes accessible: Secondary school in camp or nearby & Yes

accessible: Between 25% and 50% Boys attending primary school: Boys attending secondary school: Between 50% and 75% Girls attending primary school: Between 50% and 75%

Girls attending secondary school: Between 50% and 75% Reasons not attending The child has to work. Child is disinterested

Non-formal Education for children in camp

or nearby & accessible:

% Non-formal participation: **Between 25% and 50%** (vide) % Recreational activities participation:

⋘ CAMP MANAGEMENT

B.R.H.A Camp Management Agency:

Camp Management Office Available:

Ratio of IDP HHs per CM staff: Camp Management No. of Male Staff:

Camp Management No. of Female Staff:

Population Tracking with: I MMS

Camp Management Committee, Women Camp Committees Established:

Committee, WASH Committee, Other Committee

250

PROTECTION

Security provider: Local authorities

DEPARTURE FROM CAMP

Permanent departure allowed: Yes, without sponsor

Temporary for medical emergency allowed: Yes Temporary for other reasons: Yes

Phones allowed:

% camp residents missing identity documents: Between 25% and 50%

UXOs inside or near camp: No **Tension with Host Community:** Yes

Access to Market Stalls within Camp: **Protection Services Available:**

Child protection case management, GBV case management, Legal support, Maternal healthcare, Early child medical care, Psychosocial support and/or mental health care, Registration facilities for IDPs, Community center for women, Child friendly spaces

FOOD

Sufficient & Reliable Access to Food: Yes

Food Assistance Frequency: Every month

Food Assistance Types: Dry food ration

WATER, SANITATION, HYGIENE (WASH)

WATER

litres per person/per day: 25

Main source drinking: Water network # Water points:

3000

ves

yes

000000

TOILETS # Total Latrines:

Segregated Male: 0 # Segregated Female: 0 SHOWERS # Total Showers: 3000

Segregated Male: # Segregated Female: 0 Waste Management

Communal wastebins: 300

HEALTH

Primary Health Service (PHS): Female Health Workers in PHS:

Secondary Health Services: Yes Health Care Provider for ves

Pregnant/Lactacting Women: yes Ambulance 24/7:

Illnesses in site: Other

3W

B.R.H.A. Government, IOM, Save the Children, Samaritan's Purse, UNHO B.R.H.A, Government, Save the Children, UNICEF B.R.H.A, Government, UNHCR Child Protection

Education B.R.H.A. Government, NCA, PWJ Shelter NFIs Water B.R.H.A, Government, IMC

Government B.R.H.A Sanitation Government, NCA Waste Management

Government, IMC, IOM
Government, IOM, Medair, War Child Primary Health Care Secondary Health Partners WFP World Vision

MHPSS WFP, World Vision Nutrition Government, Harikar, IOM, UNHCR

B.R.H.A, GIZ, Government, IOM, NCA, Save the Children, Samaritan's Po Food Social Cohesion UNHCR, Harikar, IOM

Livelihood

Communication

Information in the profile was gathered by Camp Managers using the Formal Site Monitoring Tool (FSMT). This is a monthly exercise at every camp and emergency site in Iraq The latest site profile can be found on the CCCM Iraq country page:

FSMT Site Report: Harshm

Date of Update: Latitude: 36.256 Longitude: 43.994913

GENERAL INFORMATION

Type of Site: Erbil Governorate: (vide)

Sub site ID: IQ1102-0002

Total HH: 292 Family ratio:

5.1 Total Individuals: 1,497

Food, Medical Care, Water Priority needs:

age & Gender Breakdown

Males: 0-4: Females: 0-4: 121 114 Males: 5-17: 299 Females 5-17: 288 Males 18-35: 196 Females: 18-35 216 Males 36-59: Females 36-59: 119 105 Females 60+: Males 60+: 14 25

nalas Males 60 4 36-59 18-35 5-17 0-4

VULNERABLE POPULATION

Child Headed HH: Pregnant/ lactating 0.0% 10.8% Unaccompanied or mothers 6.0% Separated Children: Chronic Disease: 4.3% Physical disability: Elderly at risk: 2.6% 1.1% Mental disability: 0.3% Widows: 9.5%

SHELTER

Openair:

Occupied plots: 299 Not Occupied Plots: 0 Total Plots: 299 Extension plots planned: No

% overcrowded family shelters More than 75% **Shelter Types** Tent cemented base: 0 Tent on ground: 0 Caravan: 299 Improvised shelter: Single family unit: Communal shelter: Rubhall: 0

0

NON-FOOD ITEMS

% site residents that have access to

Blankets: More than 75% Mattress More than 75% Water containers: More than 75% Ovens/Stoves: More than 75% Fuel for cooking: More than 75% Kitchen items: More than 75% Hygiene Items: More than 75% More than 75% Feminine hygiene items:

EDUCATION

Primary school in camp or nearby & Yes accessible: Secondary school in camp or nearby & Yes

accessible: Boys attending primary school: Between 50% and 75% Boys attending secondary school: Between 50% and 75%

Girls attending primary school: Between 50% and 75% Girls attending secondary school: Between 50% and 75%

Reasons not attending Child is disinterested school:

Non-formal Education for children in camp or nearby & accessible:

% Non-formal participation: **Between 50% and 75%** % Recreational activities participation: More than 75%

CAMP MANAGEMENT

BCF, ERC, UNHCR Camp Management Agency:

Camp Management Office Available:

Ratio of IDP HHs per CM staff: Camp Management No. of Male Staff:

24

Camp Management No. of Female Staff:

Population Tracking with: Excel None

PROTECTION

Security provider: Local authorities

DEPARTURE FROM CAMP

Camp Committees Established:

Permanent departure allowed: Yes, without sponsor

Temporary for medical emergency allowed: Yes Temporary for other reasons: Yes

Phones allowed: Yes % camp residents missing identity documents: Less than 25%

UXOs inside or near camp: No **Tension with Host Community:** no Yes

Access to Market Stalls within Camp: **Protection Services Available:**

Child protection case management, GBV case management, Legal support, Maternal healthcare, Early child medical care, Female doctors in nearby medical facilities, Registration facilities for IDPs, Child friendly spaces, Recreational activities

FOOD

Sufficient & Reliable Access to Food: Yes

Food Assistance Frequency: Every month

Food Assistance Types: Cash

WATER, SANITATION, HYGIENE (WASH)

WATER

litres per person/per day: 40 Main source drinking: Borehole # Water points: TOILETS # Total Latrines: 80 # Segregated Male: 0 # Segregated Female: 0 SHOWERS # Total Showers: 80 # Segregated Male: 0

Segregated Female: Waste Management # Communal wastebins: 20

HEALTH

Primary Health Service (PHS):

Female Health Workers in PHS: yes Secondary Health Services: No Health Care Provider for ves

yes

Pregnant/Lactacting Women: Ambulance 24/7: No

Illnesses in site: Diarrhoea, Other

MoE, UNICEF BCF, IOM, UNHCR Child Protection Education ERC. UNICEF Shelter NFIs Water ERC, UNICEF None ERC, UNICEF Sanitation UNHCR Waste Management Primary Health Care None Secondary Health Partners None

MHPSS BCF, MoMD, WFP, World Vision Nutrition BCF Food

Social Cohesion HPP Livelihood Communication **FAUX**

Information in the profile was gathered by Camp Managers using the Formal Site Monitoring Tool (FSMT). This is a monthly exercise at every camp and emergency site in Iraq. The latest site profile can be found on the CCCM Iraq country page:

FSMT Site Report: Debaga Stadium

10

Date of Update: Latitude: 35.870 Longitude: 43,813362



Total HH: 250 Family ratio:

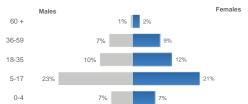
5.1 **Total Individuals:** 1.278

Food, Medical Care, Shelter Priority needs:

Support

AGE & GENDER BREAKDOWN

Males: 0-4:	87	Females: 0-4:	90
Males: 5-17:	299	Females 5-17:	270
Males 18-35:	132	Females: 18-35	158
Males 36-59:	95	Females 36-59:	110
Males 60+:	9	Females 60+:	28



VULNERABLE POPULATION

Child Headed HH:	0.0%	Pregnant/ lactating	1.5%
Unaccompanied or	2.3%	mothers:	1.5 /6
Separated Children:	2.3 /6	Chronic Disease:	4.9%
Physical disability:	2.5%	Elderly at risk:	75.7%
Mental disability:	0.2%	Widows:	8.1%

SHELTER

Occupied plots:	351
Not Occupied Plots:	0
Total Plots:	351
Extension plots planned:	No
% overcrowded family shelters	Less tha

W Overcrowded failing stielters	Less man 23/0
Shelter Types	
Tent cemented base:	0
Tent on ground:	351
Caravan:	0
Improvised shelter:	0
Single family unit:	0
Communal shelter:	0
Rubhall:	0

NON-FOOD ITEMS

% site residents that have access to

Openair:

70 Site residents that have access to	
Blankets:	More than 75%
Mattress:	More than 75%
Water containers:	More than 75%
Ovens/Stoves:	More than 75%
Fuel for cooking:	Less than 25%
Kitchen items:	More than 75%
Hygiene Items:	More than 75%
Feminine hygiene items:	Less than 25%

EDUCATION

Primary school in camp or nearby &	Yes
accessible:	100
Secondary school in camp or nearby &	No

accessible:

Boys attending primary school: More than 75% Boys attending secondary school:

Girls attending primary school: **Between 50% and 75%**

Girls attending secondary school: no

Reasons not attending The family needs the child to stay at home school:

Non-formal Education for children in camp No or nearby & accessible: % Non-formal participation: (vide)

% Recreational activities participation:

CAMP MANAGEMENT

BCF Camp Management Agency:

Camp Management Office Available:

Ratio of IDP HHs per CM staff: Camp Management No. of Male Staff: 20

Camp Management No. of Female Staff:

Population Tracking with: **Access Database**

Camp Management Committee, Youth Camp Committees Established:

Committee, WASH Committee, Other Committee

40

150

PROTECTION

Security provider:	Armed actors/forces
--------------------	---------------------

DEPARTURE FROM CAMP

Permanent departure allowed: Yes, with sponsor

Temporary for medical emergency allowed: Yes Temporary for other reasons: Yes

Phones allowed: % camp residents missing identity documents: Less than 25%

UXOs inside or near camp: No Tension with Host Community: no

Access to Market Stalls within Camp: Yes Protection Services Available:

GBV case management, Legal support, Registration facilities for IDPs, **Child friendly spaces**

FOOD

Sufficient & Reliable Access to Food:	Yes
Food Assistance Frequency:	Every month

Food Assistance Types: Dry food ration. Ready to eat box

WATER, SANITATION, HYGIENE (WASH)

WATER # litres per person/per day:

Main source drinking:	Water network
# Water points:	200
TOILETS	
# Total Latrines:	0
# Segregated Male:	82
# Segregated Female:	88
SHOWERS	
# Total Showers:	0
# Segregated Male:	74
# Segregated Female:	74
Waste Management	

Communal wastebins:

HEALTH

Primary Health Service (PHS):	No
Female Health Workers in PHS:	no
Secondary Health Services	No

Health Care Provider for Pregnant/Lactacting Women: Ambulance 24/7: No

Illnesses in site: Diarrhoea, Skin diseases (scabies, contagious rashes, etc.)?

Social Cohesion

Livelihood Communication

Protection MoE, UNICEF BCF, UNHCR Child Protection Education BCF, DRC Shelter NFIs Water BCF, ERC BCF Sanitation BCF. MoMD. UNHCR Waste Management Primary Health Care None Secondary Health Partners None MHPSS BCF, WFP, World Vision Nutrition Food None

FAUX

Information in the profile was gathered by Camp Managers using the Formal Site Monitoring Tool (FSMT). This is a monthly exercise at every camp and emergency site in Iraq.

(vide)

0

FSMT Site Report: Dawadia

Date of Update:

Latitude: 37.093 Longitude: 43.229453

88

GENERAL INFORMATION

Type of Site: Governorate: Dahuk

(vide)

IQ0801-0001 Sub site ID:

Total HH: 706 Family ratio:

5.3 Total Individuals: 3.765

Food, Medical Care, Water Priority needs:

CAMP MANAGEMENT

B.R.H.A Camp Management Agency:

Camp Management Office Available:

Ratio of IDP HHs per CM staff: Camp Management No. of Male Staff:

Camp Management No. of Female Staff:

Population Tracking with: LMMS

Camp Management Committee, Distribution Camp Committees Established:

Committee. Maintenance Committee

AGE & GENDER BREAKDOWN

Males: 0-4:	250	Females: 0-4:	260
Males: 5-17:	709	Females 5-17:	705
Males 18-35:	524	Females: 18-35	600
Males 36-59:	273	Females 36-59:	266
Males 60+:	74	Females 60+:	104

Fomales Males 60 + 36-59 18-35 5-17 0-4

VULNERABLE POPULATION

Child Headed HH:	1.0%	Pregnant/ lactating	20.4%
Unaccompanied or	0.6%	mothers:	20.470
Separated Children:	0.078	Chronic Disease:	3.0%
Physical disability:	4.0%	Elderly at risk:	20.2%
Mental disability:	0.6%	Widows:	7.7%

SHELTER

Occupied plots:	900
Not Occupied Plots:	900
Total Plots:	1,800
Extension plots planned:	No
% overcrowded family shelters	Less than 25%

Shelter Types Tent cemented base: 0 Tent on ground: 0 Caravan: 900 Improvised shelter: Single family unit: Communal shelter:

Rubhall: 0 Openair:

NON-FOOD ITEMS

% site residents that have access to

Blankets:	More than 75%
Mattress:	More than 75%
Water containers:	More than 75%
Ovens/Stoves:	More than 75%
Fuel for cooking:	More than 75%

More than 75% Kitchen items: Hygiene Items: **Between 25% and 50%**

Between 25% and 50% Feminine hygiene items:

PROTECTION

Security provider:	Local authorities
--------------------	-------------------

DEPARTURE FROM CAMP

Permanent departure allowed: Yes, without sponsor

Temporary for medical emergency allowed: Yes Temporary for other reasons: Yes

Phones allowed: % camp residents missing identity documents: Less than 25%

UXOs inside or near camp: Yes Tension with Host Community: Yes Access to Market Stalls within Camp: Yes

Protection Services Available:

Child protection case management, GBV case management, Legal support

FOOD

Sufficient & Reliable Access to Food:	Yes
	E

Food Assistance Frequency: Every month Food Assistance Types:

Dry food ration

water, Sanitation, Hygiene (Wash)

WATER

# litres per person/per day:	70
Main source drinking:	Borehole
# Water points:	5
TOILETS	
# Total Latrines:	900
# Segregated Male:	0
# Segregated Female:	0
SHOWERS	
# Total Showers:	0
# Segregated Male:	0

0 # Segregated Female: Waste Management

Communal wastebins:

HEALTH

3W Protection

Child Protection

Education

Food

Social Cohesion

Livelihood Communication

Primary Health Service (PHS): ves Female Health Workers in PHS: yes

Secondary Health Services: No Health Care Provider for

Pregnant/Lactacting Women: yes Ambulance 24/7:

Illnesses in site: Diarrhoea, Skin diseases (scabies, contagious rashes, etc.)?

50

EDUCATION

Primary school in camp or nearby &	Yes
accessible:	100
Secondary school in camp or nearby &	Voc

accessible: Boys attending primary school: Between 50% and 75% Boys attending secondary school: Between 50% and 75% Girls attending primary school: Between 50% and 75%

Reasons not attending The child has to work, Health reasons, Child is disinterested

school:

Non-formal Education for children in camp or nearby & accessible:

% Recreational activities participation:

Girls attending secondary school:

% Non-formal participation:

Between 50% and 75% (vide)

Between 50% and 75%

Shelter NFIs Water Sanitation Waste Management Primary Health Care Secondary Health Partners MHPSS Nutrition

FAUX

B.R.H.A, DoE, Government B.R.H.A, Government B.R.H.A. UNICEF amedy, B.R.H.A, LWF None LWF BCF World Vision DoH DoH, IOM **World Vision** R R.H.A. Government B.R.H.A, LWF UNHCR, B.R.H.A

B.R.H.A. VOP

Information in the profile was gathered by Camp Managers using the Formal Site Monitoring Tool (FSMT). This is a monthly exercise at every camp and emergency site in Irag. The latest site profile can be found on the CCCM Iraq country page:

FSMT Site Report: Darkar

Date of Update:

Latitude: 37.198 Longitude: 42.832349



79

GENERAL INFORMATION

Type of Site: Dahuk Governorate: (vide)

IQ0804-0290 Sub site ID:

Total HH: 707 Family ratio:

5.5 Total Individuals: 3.919

Civil documentation, Psychosocial Priority needs:

Support, Cloothing

AGE & GENDER BREAKDOWN

Males: 0-4: Females: 0-4: 263 280 Males: 5-17: 735 Females 5-17: 679 Males 18-35: 626 Females: 18-35 602 Males 36-59: Females 36-59: 271 290 Females 60+: Males 60+: 76 97

nalas Males 60 4 36-59 18-35 16% 5-17 0-4

VULNERABLE POPULATION

Child Headed HH: Pregnant/ lactating 1.0% 5.2% Unaccompanied or mothers 0.3% Separated Children: Chronic Disease: 5.1% Physical disability: 1.6% Elderly at risk: 0.0% Mental disability: 0.2% Widows: 9.3%

SHELTER

Openair:

Occupied plots: 801 Not Occupied Plots: 0 Total Plots: 801 Extension plots planned: Yes

% overcrowded family shelters Between 25% and 50%

Shelter Types Tent cemented base: 0 Tent on ground: 0 Caravan: 801 Improvised shelter: Single family unit: Communal shelter: Rubhall: 0

NON-FOOD ITEMS

% site residents that have access to Blankets: More than 75% Mattress More than 75% Water containers: More than 75% Ovens/Stoves: More than 75% Fuel for cooking: More than 75% Kitchen items: More than 75%

Hygiene Items: More than 75% More than 75% Feminine hygiene items:

EDUCATION

accessible:

Primary school in camp or nearby & Yes accessible: Secondary school in camp or nearby &

Boys attending primary school:

Boys attending secondary school: Girls attending primary school: Between 50% and 75%

Girls attending secondary school: no

Reasons not attending Child is disinterested school:

Non-formal Education for children in camp or nearby & accessible:

% Non-formal participation: Between 50% and 75%

% Recreational activities participation: (vide) **CAMP MANAGEMENT**

B.R.H.A Camp Management Agency:

Camp Management Office Available:

Ratio of IDP HHs per CM staff: Camp Management No. of Male Staff:

Yes

401

ves

Camp Management No. of Female Staff:

Population Tracking with: LMMS

None Camp Committees Established:

PROTECTION

Security provider: Local authorities

DEPARTURE FROM CAMP

Permanent departure allowed: Yes, with sponsor

Temporary for medical emergency allowed: Yes Temporary for other reasons: Yes

Phones allowed: % camp residents missing identity documents:

Less than 25% UXOs inside or near camp: No

Tension with Host Community: Access to Market Stalls within Camp: Yes

Protection Services Available:

b FOOD

Sufficient & Reliable Access to Food: Yes

Food Assistance Frequency: Every month

Food Assistance Types: Dry food ration, Voucher

WATER, SANITATION, HYGIENE (WASH)

WATER

litres per person/per day: 55

Main source drinking: Water network # Water points: 801

TOILETS

Total Latrines: 801 # Segregated Male: 801 # Segregated Female: 801 SHOWERS

Total Showers: 801 # Segregated Male: # Segregated Female: Waste Management

Communal wastebins:

HEALTH

Primary Health Service (PHS):

Female Health Workers in PHS: yes

Secondary Health Services: No Health Care Provider for ves

Pregnant/Lactacting Women: yes

Ambulance 24/7: Illnesses in site: Other

B.R.H.A nent, UNICEF Governn B.R.H.A Child Protection Education Government, Harika

Shelter NFIs Water Harikar None amedy Sanitation None Waste Management Other None

Primary Health Care Secondary Health Partners MHPSS

Nutrition Food

None ACF, WFP, World Vision B.R.H.A, Harikar B.R.H.A, Government B.R.H.A. Harika

Social Cohesion Livelihood Communication

Information in the profile was gathered by Camp Managers using the Formal Site Monitoring Tool (FSMT). This is a monthly exercise at every camp and emergency site in Iraq. The latest site profile can be found on the CCCM Iraq country page:

Between 50% and 75%

no

FSMT Site Report: Chamishku

42.670395

Date of Update: SUPPORTING DISPLACED COMMUNITIES Latitude: 37.206 Longitude:

Ă.	
Α.	GENERAL INFORMATION
_	CEITEITAE IIII CITIMATICIT

Type of Site: Dahuk Governorate:

Sub site ID: IQ0804-0003

Total HH: 4.874 Family ratio:

5.5 Total Individuals: 26.779

camp

(vide)

Documentation, Education, Shelter Priority needs:

support

AGE & GENDER BREAKDOWN

Males: 0-4: Females: 0-4: 1.590 1.706 Males: 5-17: 4,580 Females 5-17: 4,381 Males 18-35: 4.545 Females: 18-35 4.601 Males 36-59: Females 36-59: 2.062 2.009 Females 60+: Males 60+: 666 639

Fomales Males 60 4 36-59 18-35 5-17 0-4

VULNERABLE POPULATION

Child Headed HH: Pregnant/ lactating 0.3% 3.4% Unaccompanied or mothers 0.2% Separated Children: Chronic Disease: 1.7% Physical disability: 2.0% Elderly at risk: 0.0% Mental disability: 0.0% Widows: 8.1%

SHELTER.

Occupied plots: 5,000 Not Occupied Plots: 0 Total Plots: 5.000 Extension plots planned: No

% overcrowded family shelters Between 25% and 50%

Shelter Types Tent cemented base: 5000 Tent on ground: 0 Caravan: 0 Improvised shelter: Single family unit: 0 Communal shelter: Rubhall: Openair:

NON-FOOD ITEMS

% site residents that have access to Rlankets: **Between 25% and 50%** Mattress: Less than 25% Water containers: Less than 25% Ovens/Stoves: Less than 25% Fuel for cooking: Less than 25%

Kitchen items: Less than 25% Hygiene Items: More than 75%

Feminine hygiene items: Less than 25%

EDUCATION

Primary school in camp or nearby & Yes accessible: Secondary school in camp or nearby & accessible:

Boys attending primary school: Between 50% and 75% Boys attending secondary school: Between 50% and 75% Girls attending primary school: Between 25% and 50%

Reasons not attending Cannot afford to pay for tuition/cost (textbook, etc) school:

Non-formal Education for children in camp

Girls attending secondary school:

or nearby & accessible: % Non-formal participation:

Less than 25% % Recreational activities participation: (vide)

⋘ CAMP MANAGEMENT

B.R.H.A Camp Management Agency:

Camp Management Office Available:

Ratio of IDP HHs per CM staff: Camp Management No. of Male Staff:

406 Camp Management No. of Female Staff:

Population Tracking with: LMMS

Camp Management Committee, Youth Camp Committees Established:

Committee

PROTECTION

Security provider: Local authorities

DEPARTURE FROM CAMP

Permanent departure allowed: No Temporary for medical emergency allowed: Yes Temporary for other reasons: Yes

Phones allowed: % camp residents missing identity documents: Less than 25%

UXOs inside or near camp: No **Tension with Host Community:** Access to Market Stalls within Camp: Yes

Protection Services Available:

GBV case management, Legal support, Psychosocial support and/or mental health care, Child friendly spaces

b FOOD

Sufficient & Reliable Access to Food: Yes

Food Assistance Frequency: Every month Food Assistance Types:

Dry food ration, Voucher

WATER, SANITATION, HYGIENE (WASH)

WATER

litres per person/per day: 100 Main source drinking: **Borehole** # Water points: n TOILETS # Total Latrines: 0 # Segregated Male: 0 # Segregated Female: 0 SHOWERS # Total Showers: # Segregated Male: # Segregated Female: 0 Waste Management

HEALTH

Primary Health Service (PHS):

Communal wastebins:

yes Female Health Workers in PHS: yes

Secondary Health Services: Yes Health Care Provider for

Pregnant/Lactacting Women: Ambulance 24/7:

Illnesses in site: Skin diseases (scabies, contagious rashes, etc.)?

0

Government, Harika Government, UNICEF UNHCR Child Protection B.R.H.A. Harika Education Shelter NFIs Water Harika Sanitation UNHCR Waste Management DoH, MdM Primary Health Care None Secondary Health Partners None MHPSS ACF, WFP, World Vision Nutrition Non

Food None Social Cohesion Livelihood Communication **FAUX**

Information in the profile was gathered by Camp Managers using the Formal Site Monitoring Tool (FSMT). This is a monthly exercise at every camp and emergency site in Iraq. The latest site profile can be found on the CCCM Iraq country page:

Between 25% and 50%

FSMT Site Report: Berseve 2

42.86215

Date of Update: SUPPORTING DISPLACED COMMUNITIES Latitude: 37.179 Longitude:

nalas

GENERAL INFORMATION

Type of Site: camp Dahuk Governorate: (vide)

Sub site ID: IQ0804-0002

Total HH: 1.702 Family ratio:

5.5 Total Individuals: 9.343

Civil documentation, Food Priority needs:

Medical Care

AGE & GENDER BREAKDOWN

Males: 0-4: Females: 0-4: 656 619 Males: 5-17: 1,650 Females 5-17: 1,730 Males 18-35: 1.408 Females: 18-35 1.565 Males 36-59: Females 36-59: 635 680 Females 60+: Males 60+: 179 221

Males 60 4 36-59 18-35 5-17 0-4

VULNERABLE POPULATION

Child Headed HH: Pregnant/ lactating 0.8% 19.5% Unaccompanied or mothers: 0.5% Separated Children: Chronic Disease: 3.7% Physical disability: 2.4% Elderly at risk: 0.8% Mental disability: 0.3% Widows: 5.9%

SHELTER

Occupied plots: 1,820 Not Occupied Plots: 0 Total Plots: 1.820 Extension plots planned: No

% overcrowded family shelters Between 50% and 75%

Shelter Types Tent cemented base: 1820 Tent on ground: 0 Caravan: 0 Improvised shelter: Single family unit: 0 Communal shelter: Rubhall: Openair:

NON-FOOD ITEMS

% site residents that have access to

Rlankets: Less than 25% Mattress: Between 25% and 50%

Water containers: **Between 25% and 50%** Ovens/Stoves: Between 25% and 50% Fuel for cooking: Between 25% and 50% Kitchen items: Less than 25%

Hygiene Items: **Between 50% and 75%** Feminine hygiene items:

EDUCATION

Primary school in camp or nearby & Yes accessible: Secondary school in camp or nearby & Yes

accessible: Boys attending primary school: More than 75% Boys attending secondary school: More than 75% Girls attending primary school: More than 75% Girls attending secondary school:

Reasons not attending No school available, Cost of transportation school:

Non-formal Education for children in camp

or nearby & accessible:

% Non-formal participation: **Between 25% and 50%** % Recreational activities participation: **Between 50% and 75%** **⋘** CAMP MANAGEMENT

B.R.H.A Camp Management Agency:

Camp Management Office Available:

Ratio of IDP HHs per CM staff: Camp Management No. of Male Staff:

Camp Management No. of Female Staff:

Population Tracking with: LMMS

Camp Management Committee, Women Camp Committees Established:

Committee, WASH Committee

ves

213

PROTECTION

Security provider: Local authorities

DEPARTURE FROM CAMP

Permanent departure allowed: Yes, with sponsor

Temporary for medical emergency allowed: Yes Temporary for other reasons: Yes

Phones allowed: Yes

% camp residents missing identity documents: Less than 25%

UXOs inside or near camp: No **Tension with Host Community:** no Access to Market Stalls within Camp: no

Protection Services Available:

Child protection case management, GBV case management, Legal support, Community center for women, Child friendly spaces, Recreational activities

b FOOD

Sufficient & Reliable Access to Food: No

Food Assistance Frequency: Every month

Food Assistance Types: Dry food ration, Cash

WATER, SANITATION, HYGIENE (WASH)

WATER

litres per person/per day: 75 Main source drinking: Borehole # Water points: 1820 TOILETS

Total Latrines: 910 # Segregated Male: 0 # Segregated Female: 0 SHOWERS # Total Showers: # Segregated Male: # Segregated Female: 0

Waste Management # Communal wastebins: 700

HEALTH

Primary Health Service (PHS):

Female Health Workers in PHS: yes Secondary Health Services: Yes

Health Care Provider for No Pregnant/Lactacting Women: yes

Ambulance 24/7: Illnesses in site: Diarrhoea

B.R.H.A, Dary, Emma, World Vision Governmen UNHCR Child Protection

Dary, Maltesers, UNFPA

ACE WEP World Vision

Education UNICER Shelter NFIs Water UNICEF Government Government Sanitation UNHCR

Waste Management Primary Health Care Secondary Health Partners

MHPSS Nutrition

ACF, WFP, World Vision Food

B.R.H.A B.R.H.A, Government, UNHCR Social Cohesion

UNHCR, B.R.H.A Livelihood Communication

Information in the profile was gathered by Camp Managers using the Formal Site Monitoring Tool (FSMT). This is a monthly exercise at every camp and emergency site in Iraq. The latest site profile can be found on the CCCM Iraq country page:

More than 75%

More than 75%

FSMT Site Report: Berseve 1 Date of Update: Latitude: 37.181 Longitude: 42.85387

*		
GENERAL INF	ORMATION	
Type of Site:	camp	

Governorate: Dahuk (vide)

IQ0804-0001 Sub site ID:

Total HH: 1.941 Family ratio:

Total Individuals: 10.550

Civil documentation, Psychosocial Priority needs:

Support, Cloothing

CAMP MANAGEMENT

B.R.H.A Camp Management Agency:

Camp Management Office Available:

Ratio of IDP HHs per CM staff: Camp Management No. of Male Staff:

Camp Management No. of Female Staff:

Population Tracking with: LMMS

Women Committee, Youth Committee, Camp Committees Established:

Maintenance Committee

243

AGE & GENDER BREAKDOWN

Males: 0-4:	744	Females: 0-4:	736
Males: 5-17:	1,886	Females 5-17:	1,803
Males 18-35:	1,694	Females: 18-35	1,756
Males 36-59:	713	Females 36-59:	772
Males 60+:	193	Females 60+:	253

Fomales Males 60 + 36-59 16% 18-35 5-17 0-4

VULNERABLE POPULATION

Child Headed HH:	1.0%	Pregnant/ lactating	8.6%
Unaccompanied or	0.2%	mothers:	0.0 /6
Separated Children:	0.2%	Chronic Disease:	1.3%
Physical disability:	1.5%	Elderly at risk:	0.0%
Mental disability:	0.1%	Widows:	6.5%

○ SHELTER

Occupied plots:	2,492
Not Occupied Plots:	8
Total Plots:	2,500
Extension plots planned:	Yes
% overcrowded family shelters	Less than 25%

Shelter Types Tent cemented base: 2500 Tent on ground: 0 Caravan: Improvised shelter: 16 Single family unit: 0 Communal shelter: Rubhall: Openair:

NON-FOOD ITEMS

Plankata	More than 75%
% site residents that have access to	

Blankets:	More than 75%
Mattress:	More than 75%
Water containers:	More than 75%
Ovens/Stoves:	More than 75%
Fuel for cooking:	More than 75%
Kitchen items:	More than 75%
Hygiene Items:	More than 75%
Feminine hygiene items:	More than 75%

EDUCATION

Primary school in camp or nearby &	Yes
accessible:	100
Secondary school in camp or nearby &	

accessible: Boys attending primary school: Between 50% and 75% Boys attending secondary school: Between 50% and 75% Girls attending primary school: Between 50% and 75%

Reasons not attending Child is disinterested school:

Non-formal Education for children in camp

Girls attending secondary school:

or nearby & accessible: % Non-formal participation: **Between 50% and 75%** % Recreational activities participation: (vide)

Phones allowed:

Tension with Host Community: Access to Market Stalls within Camp:

Protection Services Available:

₩ PROTEC	TION	
Security pro	vider:	Local authorities

DEPARTURE FROM CAMP

Permanent departure allowed:	Yes, with sponsor
Temporary for medical emergency allowed:	Yes

Temporary for other reasons: Yes

% camp residents missing identity documents: Less than 25% UXOs inside or near camp: No

Yes

100

Child friendly spaces

FOOD

Sufficient & Reliable Access to Food:	Yes
Food Assistance Frequency:	Every month
Food Assistance Types:	

Dry food ration. Voucher

WATER, SANITATION, HYGIENE (WASH)

•	VAL /	١т	
	AAL	١,	ы

# littles per person/per day.	30
Main source drinking:	Water network
# Water points:	70
TOILETS	
# Total Latrines:	642
# Segregated Male:	288
# Segregated Female:	354
SHOWERS	
# Total Showers:	582
# Segregated Male:	240
# Segregated Female:	342

Waste Management # Communal wastebins:

HEALTH

Primary Health Service (PHS):	yes
Female Health Workers in PHS:	yes
Secondary Health Services:	Yes
Health Care Provider for	ves
Pregnant/Lactacting Women:	yes

Ambulance 24/7:

Illnesses in site: Other

B.R.H.A Government, UNICEF B.R.H.A Child Protection Education Government, Harikar Shelter NFIs Water Harikar asb, Government amedy Qandil UNHCR Sanitation Waste Management asb, Government Primary Health Care None

Secondary Health Partners None MHPSS Nutrition Food Social Cohesion

ACF, WFP, World Vision B.R.H.A, Harikar B.R.H.A, Government B.R.H.A, Harikar Livelihood Communication

VRAI

Information in the profile was gathered by Camp Managers using the Formal Site Monitoring Tool (FSMT). This is a monthly exercise at every camp and emergency site in Iraq. The latest site profile can be found on the CCCM Iraq country page:

FSMT Site Report: Barzinja

Date of Update:

Latitude: 35.533 Longitude: 45.690558



11

GENERAL INFORMATION

Type of Site:

Governorate: Sulaymaniyah

(vide)

IQ0501-0001 Sub site ID:

Total HH: 21 Family ratio:

4.9 **Total Individuals:** 103

Employment, Food, Priority needs:

Summerization Kits

CAMP MANAGEMENT

Government or Local Authorities Camp Management Agency:

Camp Management Office Available:

Ratio of IDP HHs per CM staff: Camp Management No. of Male Staff:

Yes

Every month

Camp Management No. of Female Staff:

Population Tracking with: **Access Database**

Camp Management Committee Camp Committees Established:

AGE & GENDER BREAKDOWN

Males: 0-4:	9	Females: 0-4:	9
Males: 5-17:	24	Females 5-17:	19
Males 18-35:	8	Females: 18-35	13
Males 36-59:	11	Females 36-59:	6
Males 60+:	2	Females 60+:	2

Fomales Males 60 + 36-59 18-35 5-17 0-4

PROTECTION

Security provider:	Choose not to answer
--------------------	----------------------

DEPARTURE FROM CAMP

Permanent departure allowed: Yes, with sponsor

Temporary for medical emergency allowed: Yes Temporary for other reasons: Yes

Phones allowed:

% camp residents missing identity documents: Less than 25%

UXOs inside or near camp: Yes Tension with Host Community: Access to Market Stalls within Camp: Yes

Protection Services Available: Child protection case management

Sufficient & Reliable Access to Food:

Food Assistance Frequency:

Food Assistance Types: Dry food ration

VULNERABLE POPULATION

Child Headed HH:	0.0%	Pregnant/ lactating	7.0%
Unaccompanied or	8.2%	mothers:	7.0 /0
Separated Children:	0.2%	Chronic Disease:	6.8%
Physical disability:	2.9%	Elderly at risk:	100.0%
Mental disability:	0.0%	Widows:	4.8%

SHELTER

Occupied plots:	22
Not Occupied Plots:	130
Total Plots:	152
Extension plots planned:	No
% overcrowded family shelters	Less than 25%

Shelter Types Tent cemented base: 0 Tent on ground: 0 152 Caravan: Improvised shelter: 0 Single family unit: Communal shelter: Rubhall: 0 Openair: 0

🦐 WATER, SANITATION, HYGIENE (WASH) WATER

b FOOD

# litres per person/per day:	56
Main source drinking:	Water network
# Water points:	152
TOILETS	
# Total Latrines:	152
# Segregated Male:	0
# Segregated Female:	0
SHOWERS	
# Total Showers:	152
# O M -	

Segregated Male: 0 # Segregated Female: Waste Management # Communal wastebins: n

NON-FOOD ITEMS

% site residents that have access to

Primary school in camp or nearby &

Blankets:	More than 75%
Mattress:	More than 75%
Water containers:	More than 75%
Ovens/Stoves:	More than 75%
Fuel for cooking:	More than 75%
Kitchen items:	More than 75%
Hygiene Items:	More than 75%
Feminine hygiene items:	Less than 25%

HEALTH

Primary Health Service (PHS):	yes
Female Health Workers in PHS:	yes
Secondary Health Services:	Yes
Health Care Provider for	ves
Pregnant/Lactacting Women:	yes
Ambulance 24/7:	VAS

Illnesses in site: Other

EDUCATION

i illiary solicor in camp or ficarby a	Yes
accessible:	
Secondary school in camp or nearby &	NI-
	No

accessible: Boys attending primary school: Between 50% and 75%

Boys attending secondary school: Girls attending primary school: **Between 50% and 75%** Girls attending secondary school: no

Reasons not attending Cost of transportation school:

Non-formal Education for children in camp or nearby & accessible:

No % Non-formal participation: (vide) % Recreational activities participation: (vide)

Communication

Protection	KSC
GBV	MoE
Child Protection	None
Education	Government
Shelter	Other
NFIs	World Vision
Water	Government
Sanitation	MoMD, YAO
Waste Management	Government
Primary Health Care	None
Secondary Health Partners	CDO, MoMD
MHPSS	CDO, MoMD
Nutrition	None
Food	None
Social Cohesion	None
Livelihood	VRAI

FAUX

Information in the profile was gathered by Camp Managers using the Formal Site Monitoring Tool (FSMT). This is a monthly exercise at every camp and emergency site in Iraq. The latest site profile can be found on the CCCM Iraq country page:

FSMT Site Report: Bajet Kandala

42,445256

149

Date of Update: Latitude: 37.055 Longitude:



Governorate: Dahuk (vide)

IQ0803-0001 Sub site ID:

Total HH: 2.090 Family ratio:

Total Individuals: 11,285

Registration Priority needs:

CAMP MANAGEMENT

B.R.H.A Camp Management Agency:

Camp Management Office Available:

Ratio of IDP HHs per CM staff: Camp Management No. of Male Staff: 14

Camp Management No. of Female Staff:

Population Tracking with: LMMS

Women Committee, Distribution Committee, Camp Committees Established:

WASH Committee

AGE & GENDER BREAKDOWN

Males: 0-4:	791	Females: 0-4:	746
Males: 5-17:	2,046	Females 5-17:	2,134
Males 18-35:	1,737	Females: 18-35	1,824
Males 36-59:	721	Females 36-59:	765
Males 60+:	235	Females 60+:	286

Fomales Males 60 + 36-59 15% 18-35 5-17 18% 0-4

PROTECTION

Security provider: Local authorities

DEPARTURE FROM CAMP

Permanent departure allowed: Yes, with sponsor

Temporary for medical emergency allowed: Yes Temporary for other reasons: Yes

Phones allowed:

% camp residents missing identity documents: Less than 25% UXOs inside or near camp: Does not know

Tension with Host Community:

Access to Market Stalls within Camp: Yes Protection Services Available:

Child protection case management, GBV case management, Child friendly spaces

VULNERABLE POPULATION

Child Headed HH:	0.7%	Pregnant/ lactating	8.7%
Unaccompanied or	0.0%	mothers:	0.1 /6
Separated Children:	0.0%	Chronic Disease:	1.9%
Physical disability:	0.3%	Elderly at risk:	0.0%
Mental disability:	2.8%	Widows:	7.7%

SHELTER

2,460
0
2,460
No
Less than 25%

Shelter Types Tent cemented base: 2460 Tent on ground: 0 Caravan: 0 Improvised shelter: 0 Single family unit: 0 Communal shelter: Rubhall: Openair:

b FOOD

Sufficient & Reliable Access to Food:	Yes
Food Assistance Frequency:	neve

Food Assistance Types: None

WATER, SANITATION, HYGIENE (WASH)

WATER

# litres per person/per day:	20
Main source drinking:	Water network
# Water points:	0
TOILETS	
# Total Latrines:	789
# Segregated Male:	395
# Segregated Female:	394
SHOWERS	
# Total Showers:	644

Segregated Male: 322 # Segregated Female: Waste Management # Communal wastebins: 450

> ves yes

NON-FOOD ITEMS

70 SILE	residents t	nat nave	access	.0
<u> </u>				

Blankets:	Between 50% and 75%
Mattress:	Between 50% and 75%
Water containers:	Between 50% and 75%
Ovens/Stoves:	More than 75%
Fuel for cooking:	Between 50% and 75%

Kitchen items: More than 75% Hygiene Items: More than 75%

Between 50% and 75% Feminine hygiene items:

HEALTH

Primary Health Service (PHS):
Female Health Workers in PHS:
Consulation Hankle Completes

Secondary Health Services: Yes Health Care Provider for yes Pregnant/Lactacting Women: Ambulance 24/7: ves

Illnesses in site: Do not Know

EDUCATION

Primary school in camp or nearby &	Yes
accessible:	103
Secondary school in camp or nearby &	Yes
accessible:	103

Boys attending primary school: More than 75% Boys attending secondary school: More than 75% Girls attending primary school: More than 75% Girls attending secondary school: More than 75%

Reasons not attending Health reasons, Child is disabled school:

Non-formal Education for children in camp

No or nearby & accessible: % Non-formal participation: (vide) % Recreational activities participation: (vide)

3W

Livelihood

Communication

B.R.H.A. UNHCR Protection Government, UNICEF B.R.H.A, Government, UNHCR Child Protection Education B.R.H.A. UNICEF Shelter NFIs Water B.R.H.A, UNICEF None B.R.H.A, Government Sanitation Waste Management None IOM, PUI, UNHCR Primary Health Care Secondary Health Partners None MHPSS None Nutrition B.R.H.A, GIZ Food Social Cohesion

FAUX

Information in the profile was gathered by Camp Managers using the Formal Site Monitoring Tool (FSMT). This is a monthly exercise at every camp and emergency site in Iraq. The latest site profile can be found on the CCCM Iraq country page:

FSMT Site Report: Baharka

Date of Update: Latitude: 36.294 Longitude: 43.992

GENERAL INFORMATION

Erbil Governorate: (vide)

Type of Site:

Sub site ID: IQ1102-0001

Total HH: 815 Family ratio:

4.9 Total Individuals: 4 016

Education for children, Food, Priority needs:

Medical Care

AGE & GENDER BREAKDOWN

Males: 0-4: Females: 0-4: 278 302 Males: 5-17: 805 Females 5-17: 767 Males 18-35: 568 Females: 18-35 531 Males 36-59: Females 36-59: 320 327 Females 60+: Males 60+: 46 72

nalas Males 60 4 36-59 18-35 5-17 0-4

VULNERABLE POPULATION

Child Headed HH: Pregnant/ lactating 0.0% 6.4% Unaccompanied or mothers 7.0% Separated Children: Chronic Disease: 1.0% Physical disability: 1.7% Elderly at risk: 11.9% Mental disability: 0.4% Widows: 10.1%

SHELTER

Occupied plots: 983 Not Occupied Plots: 15 Total Plots: 998 Extension plots planned: Yes

% overcrowded family shelters **Shelter Types** Tent cemented base: 692 Tent on ground: 0 Caravan: 306 Improvised shelter: Single family unit: 0 Communal shelter: Rubhall: 0 0 Openair:

NON-FOOD ITEMS

% site residents that have access to Rlankets: Less than 25% Mattress: Less than 25% Water containers: Less than 25% Ovens/Stoves: Less than 25% Fuel for cooking: Less than 25% Kitchen items: Less than 25% Hygiene Items: Less than 25% Feminine hygiene items: Less than 25%

EDUCATION

Primary school in camp or nearby & Yes accessible: Secondary school in camp or nearby &

accessible: Between 25% and 50% Boys attending primary school: Boys attending secondary school: Between 25% and 50%

Girls attending primary school: Less than 25% Girls attending secondary school: Less than 25%

Reasons not attending The child has to work school:

Non-formal Education for children in camp or nearby & accessible:

% Non-formal participation: Less than 25% (vide) % Recreational activities participation:

CAMP MANAGEMENT

BCF Camp Management Agency:

Camp Management Office Available:

Ratio of IDP HHs per CM staff: Camp Management No. of Male Staff: 14

Camp Management No. of Female Staff:

Population Tracking with: **Access Database**

Camp Management Committee, Other Camp Committees Established:

Committee

41

PROTECTION

Security provider: Local authorities

DEPARTURE FROM CAMP

Permanent departure allowed: Yes, with sponsor

Temporary for medical emergency allowed: Yes Temporary for other reasons: Yes

Phones allowed: Yes % camp residents missing identity documents: Less than 25%

UXOs inside or near camp: No Tension with Host Community: no

Access to Market Stalls within Camp: Yes **Protection Services Available:**

Child protection case management, GBV case management, Legal support, Female doctors in nearby medical facilities, Community center for women, Child friendly spaces

b FOOD

Sufficient & Reliable Access to Food: Yes

Food Assistance Frequency: Every month

Food Assistance Types: Dry food ration

WATER, SANITATION, HYGIENE (WASH)

WATER

litres per person/per day: 100 Main source drinking: Borehole # Water points: 125 TOILETS # Total Latrines: 998 # Segregated Male: 0 # Segregated Female:

0 SHOWERS # Total Showers: 998 # Segregated Male: # Segregated Female: 0

Waste Management # Communal wastebins: 83

Communication

HEALTH

Primary Health Service (PHS): yes Female Health Workers in PHS: no

Secondary Health Services: No Health Care Provider for

Pregnant/Lactacting Women: yes Ambulance 24/7:

Diarrhoea, Hepatitis A/E, Skin diseases (scabies, contagious Illnesses in site:

rashes, etc.)?, Other

3W PAO sco, UNICEF KRUDS Child Protection Education Shelter NFIs Water UNICEF Other Sanitation UNHCR Waste Management MoH Primary Health Care None Secondary Health Partners WFP MHPSS WFP Nutrition None Food InterSOS Social Cohesion HPP Livelihood

Information in the profile was gathered by Camp Managers using the Formal Site Monitoring Tool (FSMT). This is a monthly exercise at every camp and emergency site in Iraq The latest site profile can be found on the CCCM Iraq country page:

Less than 25%

FSMT Site Report: Ashti IDP Date of Update: Latitude: 35.418 Longitude 45.60593

GENERAL INFORMATION

Type of Site:

Sulaymaniyah Governorate:

(vide)

Sub site ID: IQ0510-0002

Total HH: 2.845 Family ratio:

Total Individuals: 13.595

Civil documentation, Food, Priority needs:

Summerization kits

4.8

AGE & GENDER BREAKDOWN

Males: 0-4: Females: 0-4: 1.272 1.176 Males: 5-17: 2,700 Females 5-17: 2,639 Males 18-35: 1.831 Females: 18-35 1.932 Males 36-59: Females 36-59: 719 976 Females 60+: Males 60+: 220 130

Females Males 60 4 36-59 13% 18-35 5-17 0-4

VULNERABLE POPULATION

Child Headed HH: Pregnant/ lactating 1.1% 1.2% Unaccompanied or mothers 8.7% Separated Children: Chronic Disease: 1.5% Physical disability: 0.6% Elderly at risk: 100.0% Mental disability: 0.1% Widows: 10.6%

SHELTER.

Occupied plots: 2.586 Not Occupied Plots: 44 Total Plots: 2.630 Extension plots planned: Yes

% overcrowded family shelters Between 25% and 50%

Shelter Types Tent cemented base: 2630 Tent on ground: 0 Caravan: 0 Improvised shelter: 0 Single family unit: 0 Communal shelter: Rubhall: Openair:

NON-FOOD ITEMS

% site residents that have access to

Blankets: More than 75% Mattress More than 75% Water containers: More than 75% Ovens/Stoves: More than 75% Fuel for cooking: More than 75% Kitchen items: More than 75% Between 25% and 50% Hygiene Items:

Less than 25% Feminine hygiene items:

EDUCATION

Primary school in camp or nearby & Yes accessible: Secondary school in camp or nearby & Yes accessible:

Boys attending primary school: Between 50% and 75% Boys attending secondary school: Between 50% and 75% Girls attending primary school: Between 50% and 75% Girls attending secondary school: Between 50% and 75%

Reasons not attending The child has to work school:

Non-formal Education for children in camp or nearby & accessible:

% Non-formal participation: Less than 25% % Recreational activities participation: More than 75%

⋘ CAMP MANAGEMENT

Government or Local Authorities Camp Management Agency:

Camp Management Office Available:

Ratio of IDP HHs per CM staff: Camp Management No. of Male Staff: 16

Camp Management No. of Female Staff:

Population Tracking with: **Access Database**

Camp Management Committee, Distribution Camp Committees Established: Committee, Maintenance Committee, Other

Committee

158

PROTECTION

Security provider: Local authorities

DEPARTURE FROM CAMP

Permanent departure allowed: Yes, with sponsor

Temporary for medical emergency allowed: Yes Temporary for other reasons: Yes

Phones allowed: % camp residents missing identity documents:

Between 25% and 50% UXOs inside or near camp: No

Tension with Host Community: Access to Market Stalls within Camp: Yes

Protection Services Available: Child protection case management, GBV case management, Legal

support, Maternal healthcare, Early child medical care, Female doctors in nearby medical facilities, Psychosocial support and/or mental health care, Registration facilities for IDPs, Community center for women, Child

FOOD

Sufficient & Reliable Access to Food: Yes

Food Assistance Frequency: Every month

Food Assistance Types: Dry food ration

WATER, SANITATION, HYGIENE (WASH)

WATER

litres per person/per day: 50 Main source drinking: Water network # Water points: 2630 TOILETS # Total Latrines: 2630 # Segregated Male: 0 # Segregated Female: 0 SHOWERS

Total Showers: 2630 # Segregated Male: # Segregated Female: 0 Waste Management # Communal wastebins: 0

HEALTH

Primary Health Service (PHS):

yes Female Health Workers in PHS: yes

Secondary Health Services: No Health Care Provider for Pregnant/Lactacting Women:

Ambulance 24/7: yes

Illnesses in site: Skin diseases (scabies, contagious rashes, etc.)?

3W

MoE, UNICEF Qandil, UNHCR Child Protection Government, QRC, UNICER Education Shelter NFIs Water MoMD, QRC, UNICEF DoH QRC Sanitation YAO

Waste Management Emergency MSF Primary Health Care UNICEE Secondary Health Partners MHPSS MoMD, WFP Nutrition IRC

Food UNHCR Social Cohesion Livelihood Communication FALIX

Information in the profile was gathered by Camp Managers using the Formal Site Monitoring Tool (FSMT). This is a monthly exercise at every camp and emergency site in Iraq The latest site profile can be found on the CCCM Iraq country page: