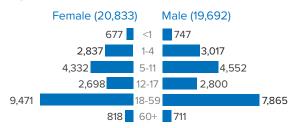
January-February 2019

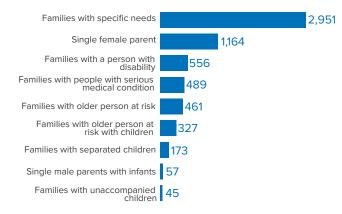
### Refugees (individuals) by age and gender breakdown (Source: RRRC/UNHCR)



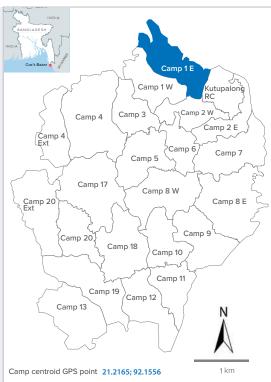
### Trend of new arrivals (individuals) in 2019 (Source: RRRC/UNHCR)



### Refugees (HHs) with specific needs (Source: RRRC/UNHCR)



### **Camp in Charge RRRC** Shamimul Haq Pavel paveladmin24@gmail.com; camp3rrrc@gmail.com +880 17 1331 4757/18 4746 6803 **SMS** Agency **BRAC** Roberts Sila Muthini rs.muthini@brac.net +880 18 4745 5995 Camp area 633,583 sq.m Total households 9,329 Total individuals 40,525 Population density 12 (sq.m per person) Children under 17 yrs. 21,660 2 Elephant watch towers Fire points 46 3 Information points 7 Distribution centers (all type) 0 Police posts 0 Refugees (individuals) relocated from the camp



## Site Management (SM) (Source: UNHCR/BRAC)

Camp coordination meeting	Weekly
■ Emergency response coordination meeting	Weekly
Presence of service monitoring agency	Yes
■ Feedback / complaint mechanism functioning	Yes
Safety Unit Volunteer (SUVs) functioning	Yes
No. of partners reached by CCCM trainings	22
No. of refugees committees	2

### No. of partners' presence by sector (38) Protection (Source: Protection Sector/BRAC)

Assessment

(Source: Sector/Sub-sector 4Ws, BRAC)				
<b>***</b>	Site Management	BRAC		
1	Protection	TAI		
*1	GBV	RTMI, CARE/COAST, TAI, IRC		
Y"	Child Protection	BRAC, RI, CODEC, BITA		
	Shelter/NFIs	BRAC, CCDB, SMEP, FAO, REACH, Tearfund		
<b>*</b>	WASH	BRAC, ACF, MUKTI, CARE/COAST, SHED, OXFAM, TdH, MoDMR, WVI, OBAT, DPHE, ICCO/ACT, CCDB		
<b>.</b>	Nutrition	TDH, BRAC, WFP/ACF, MI/GK		
***************************************	Health	BRAC, RTMI, Friendship, MI/GK		
	Education	CODEC, SCI, Sesame Street, SCI/YPSA, BRAC, Plan, DAM, MUKTI, COAST, RISDA		
<b>b</b>	Food Security	WFP, MUKTI		
N	Environment	IUCN		

HELVETAS/REACH, NPM/IOM


No. of child friendly spaces	20
No. of counselling centres	1
No. of mental health service centres (MHSC)	0
No. of health facility with GBV CM/PSS	0
No. of integrated community centres	0
No. of children benefitting from PSS activities	61
No. of individuals benefitting from life skills and	308
resilience programming	
No. of safe space for women and girls (SSWG)	5
No. of women led community centre (WLCC)	0

Camp Profile focused on the effective & efficient rolling out coordination and good governance at camp level, continuity and measuring of services & its minimum standard as being agreed by the respective sectors.

The data used in the camp profile have been extracted from secondary and tertiary sources such as ISCG/Sector/WGs,



January-February 2019



	Health (Source: Health Sector, UNHCR, Protection Sector, B	RAC) *
	No. of health facilities	9
	No. of children benefitted from psycho-social activities	205
	No. of outpatients for medical consultations from the existing total health facility	TBC
	No. of Community Health Workers (CHWs)	56
	Education (Source: Education Sector, BRAC)	
	No. of learning facilities established	116
	% of children aged 3-5 enrolled in learning spaces	16
	% of children aged 6-14 enrolled in learning spaces	27
•	% of children aged 15-17 enrolled in learning spaces	1
•	No. of teachers' received foundational teaching and content	278
	Food Security (Source: WFP) *	
	No. of HHs received general food distribution/e-vouchers	14,592

### Site management service monitoring

Secto	r	Indicator	Sector standard	December, 2018 achievement	February, 2019 achievement
<b>A</b>	Site Management	Presence of camp manager/administrator	Yes/No	Yes	Yes
	Protection	% of persons benefitted from community based protection	100%	159%	159%
	Shelter	Usable area per person (sq.m)	20	12	12
-	WASH	No. of persons per water point	250	50	50
		No. of persons per latrine	20	20	20
***	Health	No. of persons per health facility	6,000	5,777	4,503
	Education	% of children access to teaching & learning centre	100%	44%	44%
	Food Security	% of HHs received general food distribution/e-vouchers	100%	157%	156%



Less than 50%/minimum standard



50-80%/minimum standard



>80%/minimum standard reached

Note: ■ TBC (To Be Confirmed)

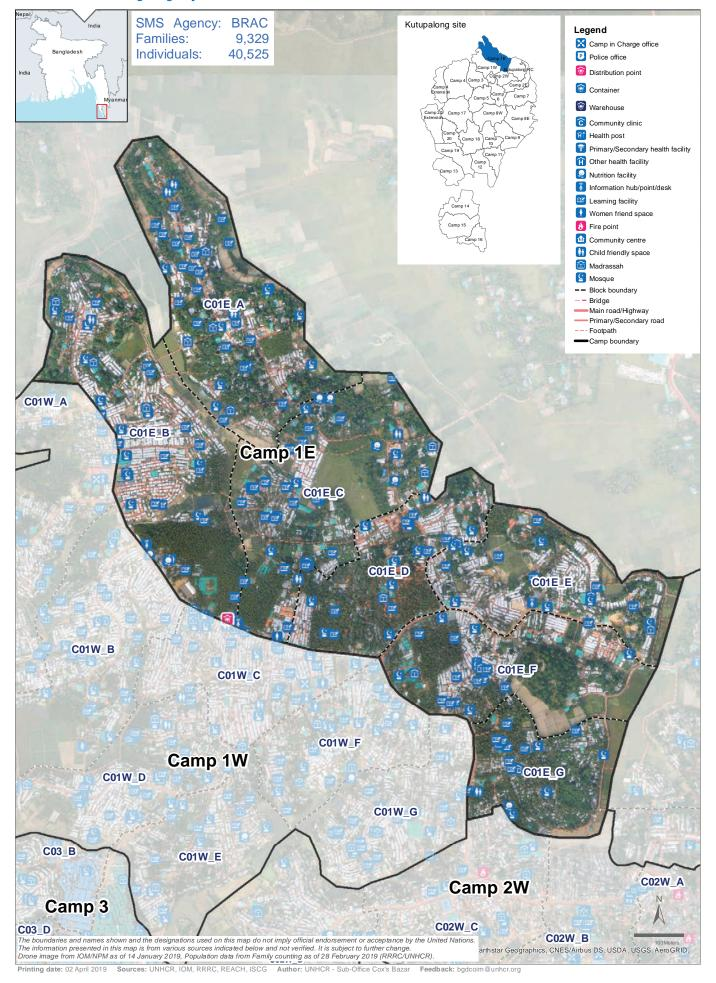
Cumulative data as of Feb 2019 unless specified

<sup>★</sup> Beneficiaries presented are estimated and may vary among camps due to change in zone system to camp boundaries during 2018.

All infrastructure reported are cumulative from previous year and beneficiaries reached for services are from January-February, 2019.



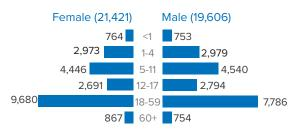





January-February 2019

Di wa akhi

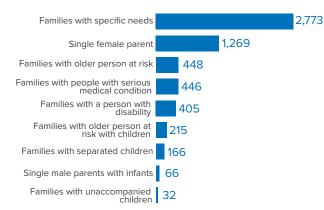
### Refugees (individuals) by age and gender breakdown (Source: RRRC/UNHCR)



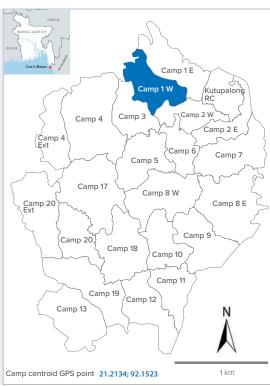
### Trend of new arrivals (individuals) in 2019 (Source: RRRC/UNHCR)



### Refugees (HHs) with specific needs (Source: RRRC/UNHCR)



### Camp in Charge **RRRC** Shamimul Haq Pavel paveladmin24@gmail.com; camp3rrrc@gmail.com +880 17 1331 4757/18 4746 6803 **SMS** Agency **ACTED** Mariga Joffe marija.joffe@acted.org +880 18 8089 7567 534,394 sq.m Camp area 9,470 Total households Total individuals 41,027 Population density 9 (sq.m per person) 21,940 Children under 17 yrs. Elephant watch towers Fire points 40 2 Information points Distribution centers (all type) 3 0 Police posts Refugees (individuals) relocated from the camp



# Site Management (SM) (Source: UNHCR/BRAC)

Camp coordination meeting	Bi-weekiy
Emergency response coordination meeting	Weekly
Presence of service monitoring agency	Yes
Feedback / complaint mechanism functioning	Yes
Safety Unit Volunteer (SUVs) functioning	Yes
No. of partners reached by CCCM trainings	22
No. of refugees committees	3

## No. of partners' presence by sector (39) Protection (Source: Protection Sector, UNHCR/BRAC)



No. of child friendly spaces	22
No. of counselling centres	0
No. of mental health service centres (MHSC)	1
No. of health facility with GBV CM/PSS	0
No. of integrated community centres	1
No. of children benefitting from PSS activities	104
No. of individuals benefitting from life skills and	123
resilience programming	
No. of safe space for women and girls (SSWG)	4
No. of women led community centre (WLCC)	0

Camp Profile focused on the effective & efficient rolling out coordination and good governance at camp level, continuity and measuring of services & its minimum standard as being agreed by the respective sectors.

The data used in the camp profile have been extracted from secondary and tertiary sources such as ISCG/Sector/WGs,



January-February 2019

	Shelter/Site Infrastructure/NFI (Source: Shelter Sector, UNHCR)	*	<del>De</del>	Health (Source: Health Sector, UNHCR, Protection Sector) *	
<b>-</b> %	of HHs received upgraded shelter kits	0	•	No. of health facilities	14
■ N	lo. of HHs received tie-down kits	0	•	No. of children benefitted from psycho-social activities	148
	lo. of HHs received LPG assistance (Stove+Cylinder)	7,457 0	•	No. of outpatients for medical consultations from the existing total health facility	TBC
■ N	lo. of street lights installed	115	•	No. of Community Health Workers (CHWs)	57
В	lo. of functional street lights ridge (including bamboo/culvert) construction (m.)	29 215		Education (Source: Education Sector)	
	etaining wall construction (running m.) ootpath/Pathway construction (running m.)	6,287 1557		No. of learning facilities established	135
	rainage construction (running m.) tair construction (running m.)	13,805 3,298	•	% of children aged 3-5 enrolled in learning spaces	14
<b>-</b>	WASH (Source: UNHCR)			% of children aged 6-14 enrolled in learning spaces	21
•	No. of water points	703	•	% of children aged 15-17 enrolled in learning spaces	1
	No. of functional water points	492	•	No. of teachers' received foundational	227
■ N	No. of latrines	1,496		teaching and content	
■ N	No. of functional latrines (chambers)	1,099		Food Security (Source: WFP) *	
<b>O</b> N	Nutrition (Source: Nutrition Sector, ACTED) *			No. of HHs received general food distribution/e-vouchers	7,590
N	lo. of nutritional facilities	3			
_	lo. of children treated with severe acute nalnutrition	82			

## Site management service monitoring

Secto	or	Indicator	Sector standard	November achievement	Current achievement	
	Site Management	Presence of camp manager/administrator	Yes/No	Yes	Yes	
	Protection	% of persons benefitted from community based protection	100%	147%	147%	)
	Shelter	Usable area per person (sq.m)	20	10	10	
-	WASH	No. of persons per water point	250	58	58	
		No. of persons per latrine	20	27	27	
	Health	No. of persons per health facility	6,000	3,724	2,931	
	Education	% of children access to teaching & learning centre	100%	37%	36%	)
	Food Security	% of HHs received general food distribution/e-vouchers	100%	98%	80%	



Less than 50%/minimum standard



50-80%/minimum standard

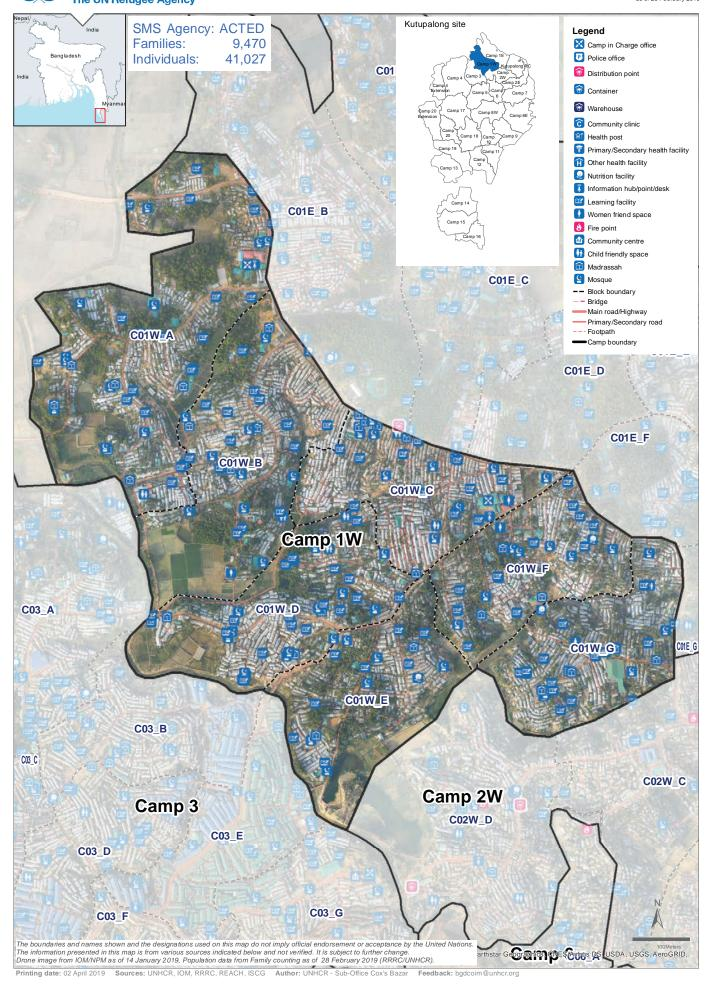


>80%/minimum standard reached

P-2/3

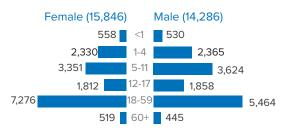


as of 28 February 2010

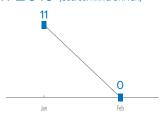


January-February 2019

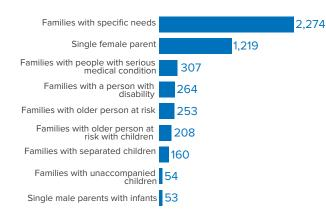
### Refugees (individuals) by age and gender breakdown (Source: RRRC/UNHCR)



### Trend of new arrivals (individuals) in 2019 (Source: RRRC/UNHCR)



### Refugees (HHs) with specific needs (Source: RRRC/UNHCR)



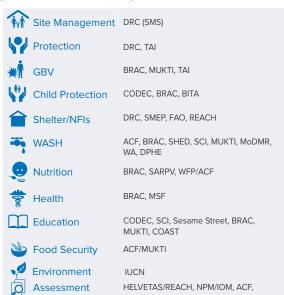
### **Camp in Charge RRRC** Md. Rezaul Karim camp2rrrc@gmail.com +880 18 1935 9953 **SMS** Agency DRC Fazlur Rahman fazlur.rahman@drc.ngo +880 18 6871 0443 389,322 sq.m Camp area 7,292 Total households Total individuals 30,132 Population density 9 (sq.m per person) 16,428 Children under 17 yrs. Elephant watch towers 0 Fire points 207 Information points 2 Distribution centers (all type) 0 Police posts 0 Refugees (individuals) relocated from the camp

# Kutupal Camp 4 Camp 4 Ext Camp 5 Camp 17 Camp 8 W Camp 8 E Camp 18 Camp 10 Camp 11 Camp 19 Camp 12 Camp centroid GPS point 21.2066; 92.1644

## Site Management (SM) (Source: UNHCR/DRC)

Camp coordination meeting	Bi-weekly
Emergency response coordination meeting	Bi-weekly
Presence of service monitoring agency	Yes
Feedback / complaint mechanism functioning	Yes
Safety Unit Volunteer (SUVs) functioning	Yes
No. of partners reached by CCCM trainings	17
No. of refugees committees	3

## No. of partners' presence by sector (26) Protection (Source: Protection Sector, UNHCR)



No. of child friendly spaces	5
No. of counselling centres	0
No. of mental health service centres (MHSC)	0
No. of health facility with GBV CM/PSS	0
No. of integrated community centres	0
No. of children benefitting from PSS activities	9
No. of individuals benefitting from life skills and resilience programming	90
No. of safe space for women and girls (SSWG)	0
No. of women led community centre (WLCC)	0

Camp Profile focused on the effective & efficient rolling out coordination and good governance at camp level, continuity and measuring of services & its minimum standard as being agreed by the respective sectors.

The data used in the camp profile have been extracted from secondary and tertiary sources such as ISCG/Sector/WGs,



January-February 2019

	nelter/Site Infrastructure/NFI *	,		Health (Source: Health Sector, UNHCR, Protection Sector) *	
■ % of I	HHs received upgraded shelter kits	0	•	No. of health facilities	1
No. o	f HHs received tie-down kits	0		No. of children benefitted from psycho-social activities	144
No. o	of HHs received LPG assistance (Stove+Cylinder)	7,103		No. of outpatients for medical consultations	TBC
No. o	of HHs received solar lamp	0		from the existing total health facility	
No. o	f street lights installed	68	•	No. of Community Health Workers (CHWs)	51
No. o	f functional street lights	55			
Bridg	e (including bamboo/culvert) construction (m.)	0	$\mathbf{m}$	Education (Source: Education Sector, DRC)	
Retai	ning wall construction (running m.)	154		Edd Gatt GTT (Source: Edd callon Sector, DNC)	
Footp	path/Pathway construction (running m.)	1,420		No. of learning facilities established	49
Drain	age construction (running m.)	2,804		% of children aged 3-5 enrolled in	7
Stair	construction (running m.)	1,795		learning spaces	•
₩ W	ASH (Source: UNHCR)		•	% of children aged 6-14 enrolled in learning spaces	17
■ No. o	of water points	462	•	% of children aged 15-17 enrolled in learning spaces	0
No. o	of functional water points	352		No. of teachers' received foundational	98
No. o	of latrines	889		teaching and content	
No. o	of functional latrines	788		Food Security (Source: WFP) *	
<b>₽</b> Nu	trition (Source: Nutrition Sector, DRC) *			No. of HHs received general food distribution/e-vouchers	5,882
■ No. c	of nutritional facilities	2			
	of children treated with severe acute utrition	85			

## Site management service monitoring

Secto	or	Indicator	Sector standard	December, 2018 achievement	3 February, 2019 achievement
	Site Management	Presence of camp manager/administrator	Yes/No	Yes	Yes
	Protection	% of persons benefitted from community based protection	100%	69%	68%
	Shelter	Usable area per person (sq.m)	20	10	10
-	WASH	No. of persons per water point	250	65	65
		No. of persons per latrine	20	34	34
	Health	No. of persons per health facility	6,000	29,918	30,132
	Education	% of children access to teaching & learning centre	100%	25%	24%
	Food Security	% of HHs received general food distribution/e-vouchers	100%	81%	81%



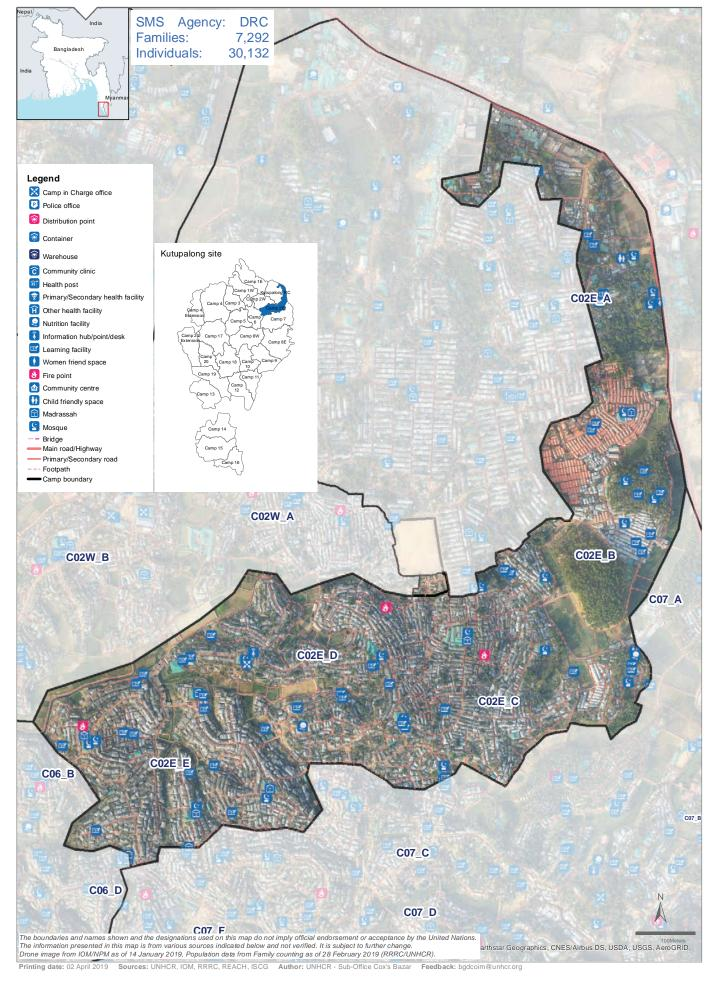
Less than 50%/minimum standard



50-80%/minimum standard



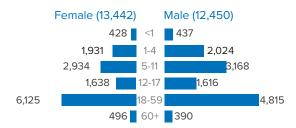






January-February 2019

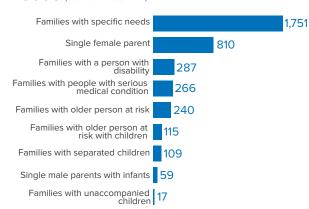
### Refugees (individuals) by age and gender breakdown (Source: RRRC/UNHCR)



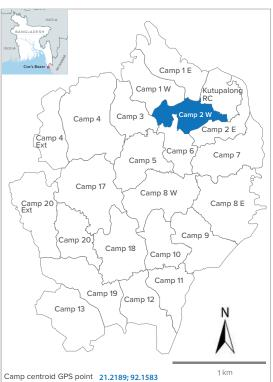
### Trend of new arrivals (individuals) in 2019 (Source: RRRC/UNHCR)



### Refugees (HHs) with specific needs (Source: RRRC/UNHCR)



### **Camp in Charge RRRC** Md. Rezaul Karim camp2rrrc@gmail.com +880 18 1935 9953 **SMS** Agency DRC **Lindsey Grimshaw** !lindsey.grimshaw@drc.ngo +880 18 8598 0242 398,445 sq.m Camp area Total households 5,965 Total individuals 26,002 Population density 10 (sq.m per person) 14,176 Children under 17 yrs. Elephant watch towers 0 Fire points 213 3 Information points Distribution centers (all type) 6 0 Police posts Refugees (individuals) relocated from the camp



# Site Management (SM) (Source: UNHCR/DRC)

Camp coordination meeting	Bi-weekly
Emergency response coordination meeting	N/A
Presence of service monitoring agency	Yes
Feedback / complaint mechanism functioning	Yes
Safety Unit Volunteer (SUVs) functioning	Yes
No. of partners reached by CCCM trainings	17
No. of refugees committees	4

## No. of partners' presence by sector (29)

(Source: Sector/Sub-sector 4Ws, DRC)

Site Mana	agement I	DRC (SMS)
Protectio	n (	DRC, TAI
<b>₩</b> GBV	I	BRAC, TAI, MUKTI, IRC
Child Pro	tection	CODEC, BRAC, BITA
Shelter/N	IFIs [	DRC, SMEP, FAO, REACH, CNRS, Nabolok
<b>WASH</b>		ACF, BRAC, SHED, MUKTI, MoDMR,WA, DPHE, ICCO/ACT, HYSAWA
Nutrition	,	ACF, BRAC
# Health	(	GK, RTMI, IRC
Education		CODEC, SCI, Sesame Street, MUKTI, COAST
Food Sec	curity <sup>1</sup>	MUKTI, WFP
Environi	ment	IUCN
Assessm		HELVETAS/REACH, NPM/IOM, SHED/IOM, ACF

Drotootion	
Protection	(Source: Protection Sector, UNHCR)

<ul><li>No. of child friendly spaces</li></ul>	4
No. of counselling centres	0
<ul><li>No. of mental health service centres (MHSC)</li></ul>	1
No. of health facility with GBV CM/PSS	0
No. of integrated community centres	1
No. of children benefitting from PSS activities	103
<ul> <li>No. of individuals benefitting from life skills and resilience programming</li> </ul>	99
<ul><li>No. of safe space for women and girls (SSWG)</li></ul>	2
No. of women led community centre (WLCC)	1

Camp Profile focused on the effective & efficient rolling out coordination and good governance at camp level, continuity and measuring of services & its minimum standard as being agreed by the respective sectors.

The data used in the camp profile have been extracted from secondary and tertiary sources such as ISCG/Sector/WGs,



January-February 2019

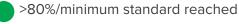
	Shelter/Site Infrastructure/NFI (Source: Shelter Sector, UNHCR)	*		Health (Source: Health Sector, UNHCR, Protection Secto	r, DRC) *
	% of HHs received upgraded shelter kits	0	•	No. of health facilities	9
	No. of HHs received tie-down kits	0	•	No. of children benefitted from psycho-social activities	113
	No. of HHs received LPG assistance (Stove+Cylinder)	3,207		No. of outpatients for medical consultations from the existing total health facility	ТВС
	No. of HHs received solar lamp	0	_	,	11
	No. of street lights installed	62	•	No. of Community Health Workers (CHWs)	"
	No. of functional street lights	42			
	Bridge (including bamboo/culvert) construction (m.)	52		Education (Source: Education Sector, DRC)	
	Retaining wall construction (running m.)	705			
	Road construction (Footpath/Pathway) (m.)	1,255	•	No. of learning facilities established	55
	Drainage construction (m.)	4,784		% of children aged 3-5 enrolled in	11
	Stair construction (m.)	2,065		learning spaces	
<b>=</b>	WASH (Source: UNHCR)			% of children aged 6-14 enrolled in learning spaces	32
•	No. of water points	414	•	% of children aged 15-17 enrolled in learning spaces	1
	No. of functional water points	299	•	No. of teachers' received foundational	74
	No. of latrines	942		teaching and content	
•	No. of functional latrines (chambers)	795		Food Security (Source: WFP) *	
<b>6</b>	Nutrition (Source: Nutrition Sector, DRC) *			No. of HHs received general food distribution/e-vouchers	6,652
	No. of nutritional facilities	5		<u> </u>	
•	No. of children treated with severe acute malnutrition	52			

### Site management service monitoring

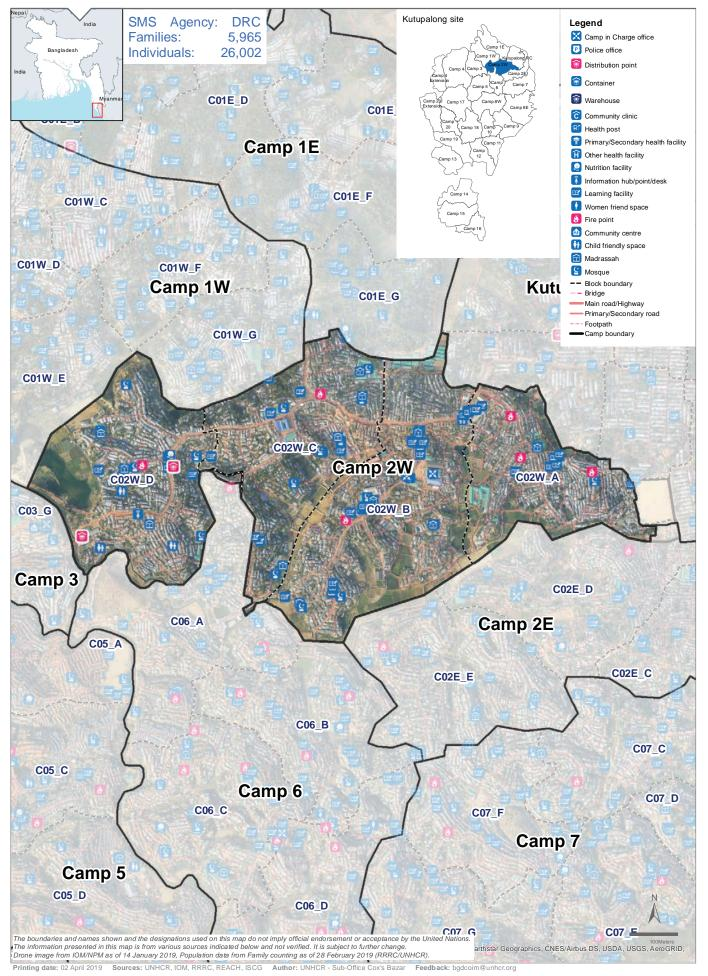
Secto	r	Indicator	Sector standard	December,2018 achievement	February,2019 achievement
<b>AND</b>	Site Management	Presence of camp manager/administrator	Yes/No	Yes	Yes
	Protection	% of persons benefitted from community based protection	100%	200%	168%
	Shelter	Usable area per person (sq.m)	20	11	11
-	WASH	No. of persons per water point	250	62	63
		No. of persons per latrine	20	27	28
	Health	No. of persons per health facility	6,000	2,867	2,889
	Education	% of children access to teaching & learning centre	100%	50%	43%
	Food Security	% of HHs received general food distribution/e-vouchers	100%	112%	112%





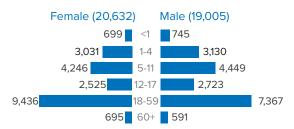






January-February 2019

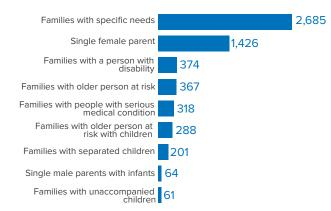
### Refugees (individuals) by age and gender breakdown (Source: RRRC/UNHCR)



### Trend of new arrivals (individuals) in 2019 (Source: RRRC/UNHCR)



### Refugees (HHs) with specific needs (Source: RRRC/UNHCR)





**RRRC** 



# Site Management (SM) (Source: UNHCR/ACTED)

Camp coordination meeting	weekly
Emergency response coordination meeting	Bi-weekly
Presence of service monitoring agency	Yes
Feedback / complaint mechanism functioning	Yes
Safety Unit Volunteer (SUVs) functioning	Yes
No. of partners reached by CCCM trainings	2
No. of refugees committees	3

## No. of partners' presence by sector (34)

Assessment

(Source: Sector/Sub-sector 4Ws, ACTED)				
	Site Management	HELVETAS/ACTED (SMS)		
1	Protection	BNWLA, BRAC		
*1	GBV	BNWLA, BRAC, RI, RTMI		
<b>Sil</b>	Child Protection	RI, BRAC, BITA		
	Shelter/NFIs	BRAC, Caritas, OXFAM, SCI, SMEP, FAO, REACH, IUCN, CNRS, Compassion		
*	WASH	"OXFAM, ACF, BRAC, Caritas, SCI, WVI, MUKTI, MoDMR, WA, Plan, OBAT, DPHE, WA		
	Nutrition	ACF, TDH, SARPV, WC		
***************************************	Health	RI, RTMI, PHD, Friendship		
	Education	CODEC, SCI, Sesame Street, BRAC, Plan, MUKTI		
*	Food Security	OXFAM		
.0	Environment	IUCN, CNRS		

HELVETAS/REACH, NPM/IOM

101	Duntantina	
	Protection	(Source: Protection Sector, UNHCR/ACTED)

No. of child friendly spaces	33
No. of counselling centres	0
No. of mental health service centres (MHSC)	1
No. of health facility with GBV CM/PSS	0
No. of integrated community centres	1
No. of children benefitting from PSS activities	108
No. of individuals benefitting from life skills and resilience programming	87
No. of safe space for women and girls (SSWG)	5
No. of women led community centre (WLCC)	0

Camp Profile focused on the effective & efficient rolling out coordination and good governance at camp level, continuity and measuring of services & its minimum standard as being agreed by the respective sectors.

The data used in the camp profile have been extracted from secondary and tertiary sources such as ISCG/Sector/WGs,

January-February 2019

	<b>V</b>			
	Shelter/Site Infrastructure/NFI * (Source: Shelter Sector, UNHCR)	r	Health (Source: Health Sector, UNHCR, Protection Sector) *	
	% of HHs received upgraded shelter kits	0	No. of health facilities	11
•	No. of HHs received tie-down kits	0	<ul> <li>No. of children benefitted from psycho-social activities</li> </ul>	240
	No. of HHs received LPG assistance (Stove+Cylinder)	3,085	No. of outpatients for medical consultations	TBC
	No. of HHs received solar lamp	0	from the existing total health facility	F2
	No. of street lights installed	505	<ul><li>No. of Community Health Workers (CHWs)</li></ul>	52
	No. of functional street lights	147		
	Bridge (including bamboo/culvert) construction (m.)	335	Education (Source: Education Sector)	
	Retaining wall construction (running m.)	2,958		
	Footpath/Pathway construction (running m.)	918	<ul> <li>No. of learning facilities established</li> </ul>	141
	Drainage construction (running m.)	6,715	% of children aged 3-5 enrolled in	13
	Stair construction (running m.)	2,597	learning spaces	
-	WASH (Source: UNHCR)		<ul> <li>% of children aged 6-14 enrolled in learning spaces</li> <li>% of children aged 15-17 enrolled in learning spaces</li> </ul>	0
	No. of water points	779		
	No. of functional water points	587	<ul> <li>No. of teachers' received foundational teaching and content</li> </ul>	246
	No. of latrines	2,171		
•	No. of functional latrines (chambers)	1,645	Food Security (Source: WFP) *	
	Nutrition (Source: Nutrition Sector, ACTED) *		<ul> <li>No. of HHs received general food distribution/e-vouchers</li> </ul>	8,287
	No. of nutritional facilities	6		
	No. of children treated with severe acute malnutrition	28		

## Site management service monitoring

Sector		Indicator	Sector standard	December, 2018 achievement	February, 2019 achievement
	Site Management	Presence of camp manager/administrator	Yes/No	Yes	Yes
	Protection	% of persons benefitted from community based protection	100%	92%	92%
	Shelter	Usable area per person (sq.m)	20	10	10
-	WASH	No. of persons per water point	250	51	51
		No. of persons per latrine	20	18	18
	Health	No. of persons per health facility	6,000	4,956	3,603
	Education	% of children access to teaching & learning centre	100%	34%	34%
	Food Security	% of HHs received general food distribution/e-vouchers	100%	82%	90%

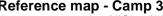


Less than 50%/minimum standard

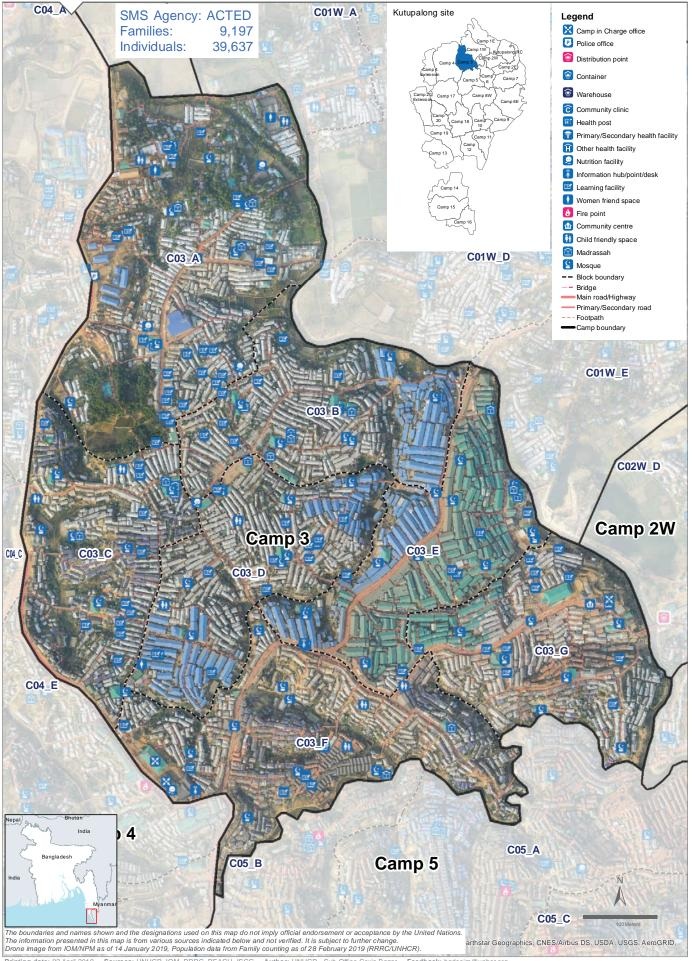


50-80%/minimum standard







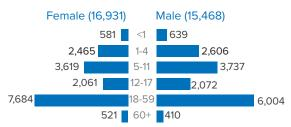


Printing date: 02 April 2019 Sources: UNHCR, IOM, RRRC, REACH, ISCG Author: UNHCR - Sub-Office Cox's Bazar Feedback: bgdcoim@unhcr.org



January-February 2019

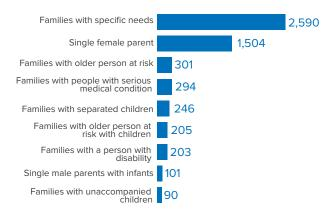
### Refugees (individuals) by age and gender breakdown (Source: RRRC/UNHCR)



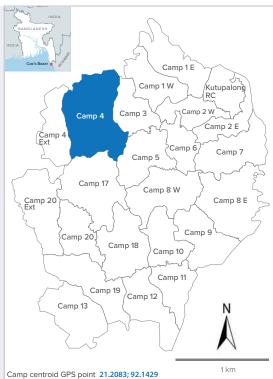
### Trend of new arrivals (individuals) in 2019 (Source: RRRC/UNHCR)



### Refugees (HHs) with specific needs (Source: RRRC/UNHCR)



### **Camp in Charge RRRC** Shamimul Haq Pavel paveladmin24@gmail.com; camp3rrrc@gmail.com +880 17 1331 4757/18 4746 6803 **SMS** Agency **ACTED** Kathryn Newberg kathryn.newberg@acted.org +880 16 4815 4819 1,155,140 sq.m Camp area Total households 7,948 Total individuals 32,399 Population density 25 (sq.m per person) Children under 17 yrs. 17,780 Elephant watch towers Fire points 7 8 Information points 7 Distribution centers (all type) 0 Police posts 0 Refugees (individuals) relocated from the camp



# Site Management (SM) (Source: UNHCR/ACTED)

<ul><li>Camp coordination meeting</li></ul>	Bi-weekly
■ Emergency response coordination meeting	ng <b>Bi-weekly</b>
■ Presence of service monitoring agency	Yes
■ Feedback / complaint mechanism function	ning Yes
Safety Unit Volunteer (SUVs) functioning	Yes
No. of partners reached by CCCM training	js 1
No. of refugees committees	3

## No. of partners' presence by sector (40) Protection (Source: Protection Sector, UNHCR/ACTED)

<b>AN</b>	Site Management	HELVETAS/ACTED (SMS)
	Protection	BNWLA, BRAC
*1	GBV	BNWLA, BRAC, RTMI, MUKTI, DCA, IRC, AAB
<b>S</b>	Child Protection	SCI, TDH, CODEC, BITA
	Shelter/NFIs	CARITAS, OXFAM, SCI, ACTED, SMEP, FAO REACH, IUCN, CNRS, ESDO
7	WASH	OXFAM, ACF, BRAC, SCI, MUKTI, WVI, MoDMR, OBAT, MSF, DPHE, SKB
	Nutrition	SCI, TDH, ACF, SARPV
*	Health	GK, RTMI, SCI, PHD, OBAT, BDRCS, HF
	Education	CODEC, SCI, Sesame Street, SCI/YPSA, DAM, MUKTI, OBAT/Prantic
de	Food Security	OXFAM
	Environment	IUCN, CNRS
a	Assessment	HELVETAS/REACH, NPM/IOM,

No. of child friendly spaces	57
No. of counselling centres	2
No. of mental health service centres (MHSC)	1
No. of health facility with GBV CM/PSS	0
No. of integrated community centres	1
No. of children benefitting from PSS activities	304
No. of individuals benefitting from life skills and	2,741
resilience programming	
No. of safe space for women and girls (SSWG)	9
No. of women led community centre (WLCC)	0

Camp Profile focused on the effective & efficient rolling out coordination and good governance at camp level, continuity and measuring of services & its minimum standard as being agreed by the respective sectors.

The data used in the camp profile have been extracted from secondary and tertiary sources such as ISCG/Sector/WGs,



January-February 2019

	Shelter/Site Infrastructure/NFI (Source: Shelter Sector, UNHCR)	*		Health (Source: Health Sector, UNHCR, Protection Sector) *	
	% of HHs received upgraded shelter kits	0	•	No. of health facilities	11
	No. of HHs received tie-down kits	0	•	No. of children benefitted from psycho-social activities	992
	No. of HHs received LPG assistance (Stove+Cylinder)	1,443		No. of outpatients for medical consultations	ТВС
	No. of HHs received solar lamp	0		from the existing total health facility	
	No. of street lights installed	577	•	No. of Community Health Workers (CHWs)	123
	No. of functional street lights	130			
	Bridge (including bamboo/culvert) construction (m.)	568	$\square$	Education (Source: Education Sector)	
	Retaining wall construction (running m.)	45,240			
	Footpath/Pathway construction (running m.)	9,373	•	No. of learning facilities established	62
	Drainage construction (running m.)	35,454		% of children aged 3-5 enrolled in	15
	Stair construction (running m.)	10,864		learning spaces	
			•	% of children aged 6-14 enrolled in learning spaces	40
-	WASH (Source: UNHCR)		•	% of children aged 15-17 enrolled in learning spaces	3
•	No. of water points	919	•	No. of teachers' received foundational teaching and content	214
	No. of functional water points	677			
	No. of latrines	2,447		Food Security (Source: WFP) *	
	No. of functional latrines (chambers)	1,991		Source. WPP)	
	Nutrition (Source: Nutrition Sector, ACTED) *			No. of HHs received general food distribution/e-vouchers	7,142
	No. of nutritional facilities	13			
	No. of children treated with severe acute malnutrition	105			

## Site management service monitoring

Sector		Indicator	Sector standard	December, 2018 achievement	3 February, 2019 achievement
<b>AND</b>	Site Management	Presence of camp manager/administrator	Yes/No	Yes	Yes
	Protection	% of persons benefitted from community based protection	100%	89%	88%
	Shelter	Usable area per person (sq.m)	20	26	25
-	WASH	No. of persons per water point	250	35	35
		No. of persons per latrine	20	13	13
	Health	No. of persons per health facility	6,000	4,588	2,945
	Education	% of children access to teaching & learning centre	100%	57%	57%
	Food Security	% of HHs received general food distribution/e-vouchers	100%	112%	90%



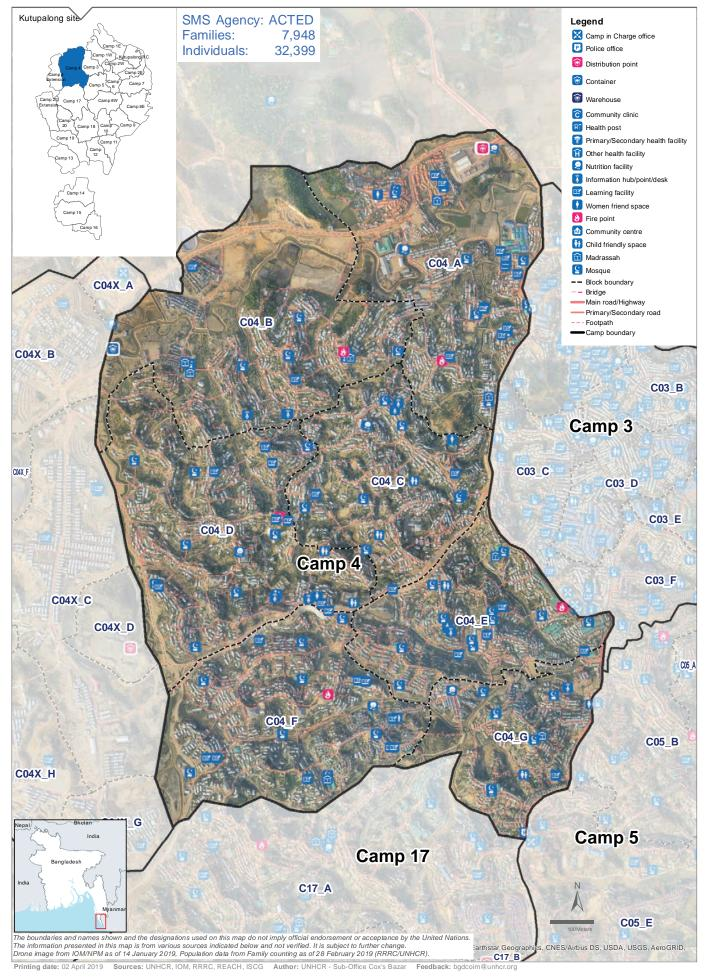
Less than 50%/minimum standard 50-80%/minimum standard









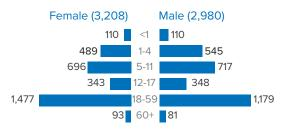




### Monthly camp profile: Camp 4 Extension

January-February 2019

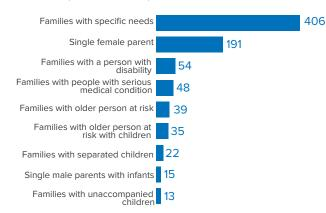
### Refugees (individuals) by age and gender breakdown (Source: RRRC/UNHCR)



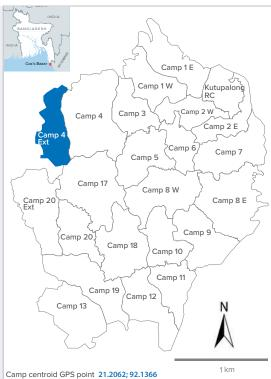
### Trend of new arrivals (individuals) in 2019 (Source: RRRC/UNHCR)



### Refugees (HHs) with specific needs (Source: RRRC/UNHCR)



### **Camp in Charge RRRC** Shamimul Haq Pavel paveladmin24@gmail.com; camp3rrrc@gmail.com +880 17 1331 4757/18 4746 6803 **SMS** Agency **ACTED Lawcence Trey** lawcence.trey-johnson@acted.org +880 18 8089 7567 497,476 sq.m Camp area Total households 1,495 Total individuals 6,188 Population density 79 (sq.m per person) Children under 17 yrs. 3,358 Elephant watch towers 7 Fire points 0 Information points 1 4 Distribution centers (all type) 0 Police posts 0 Refugees (individuals) relocated from the camp



# Site Management (SM) (Source: UNHCR/ACTED)

Camp coordination meeting	Bi-weekly
Emergency response coordination meeting	Bi-weekly
Presence of service monitoring agency	Yes
Feedback / complaint mechanism functioning	Yes
Safety Unit Volunteer (SUVs) functioning	Yes
No. of partners reached by CCCM trainings	2
No. of refugees committees	2

<b>A</b>	Site Management	HELVETAS/ACTED (SMS)
4	Protection	BRAC
*1	GBV	BRAC
	Shelter/NFIs	BRAC, CARITAS, CA, SCI, DRC, ACTED, SMEP, FAO, REACH, IUCN, CNRS
=	WASH	BRAC, IFRC/BDRCS, OXFAM
	Nutrition	ACF
***	Health	GK, BRAC
	Education	BRAC, SCI, Sesame Street
	Food Security	OXFAM
· 19	Environment	CARITAS, IUCN, WFP
Ō	Assessment	HELVETAS/REACH, NPM/IOM

# No. of partners' presence by sector (23) Protection (Source: Protection Sector, UNHCR/ACTED)

<ul><li>No. of child friendly spaces</li></ul>	12
No. of counselling centres	0
<ul> <li>No. of mental health service centres (MHSC)</li> </ul>	0
No. of health facility with GBV CM/PSS	0
<ul> <li>No. of integrated community centres</li> </ul>	0
No. of children benefitting from PSS activities	0
<ul> <li>No. of individuals benefitting from life skills and resilience programming</li> </ul>	0
<ul><li>No. of safe space for women and girls (SSWG)</li></ul>	2
No. of women led community centre (WLCC)	0

Camp Profile focused on the effective & efficient rolling out coordination and good governance at camp level, continuity and measuring of services & its minimum standard as being agreed by the respective sectors.

The data used in the camp profile have been extracted from secondary and tertiary sources such as ISCG/Sector/WGs,



### Monthly camp profile: Camp 4 Extension

January-February 2019

Shelter/Site Infrastructure/NFI (Source: Shelter Sector, UNHCR, ACTED)	*	Health (Source: Health Sector, UNHCR, Protection Sector) *	
% of HHs received upgraded shelter kits	0	No. of health facilities	2
No. of HHs received tie-down kits	0	<ul> <li>No. of children benefitted from psycho-social activities</li> </ul>	ВС
No. of HHs received LPG assistance (Stove+Cylinder)	1,131		ВС
No. of HHs received solar lamp	0	from the existing total health facility	
No. of street lights installed	124	<ul><li>No. of Community Health Workers (CHWs)</li></ul>	8
No. of functional street lights	TBC		
Bridge (including bamboo/culvert) construction (m.)	106	Education (Source: Education Sector, ACTED)	
Retaining wall construction (running m.)	TBC		
Footpath/Pathway construction (running m.)	1,970	No. of learning facilities established	8
Drainage construction (running m.)	3,165	% of children aged 3-5 enrolled in	27
Stair construction (running m.)	TBC	learning spaces	
WASH (Source: UNHCR)		<ul><li>% of children aged 6-14 enrolled in learning spaces</li><li>% of children aged 15-17 enrolled in</li></ul>	41 0
No. of water points	49	learning spaces	
No. of functional water points	47	<ul> <li>No. of teachers' received foundational teaching and content</li> </ul>	46
No. of latrines	423		
No. of functional latrines (chambers)	410	Food Security (Source: WFP) *	
Nutrition (Source: Nutrition Sector, ACTED) *		No. of HHs received general food distribution/e-vouchers	323
No. of nutritional facilities	2		
No. of children treated with severe acute malnutrition	8		

## Site management service monitoring

Sector		Indicator	Sector standard	December, 2018 achievement	3 February, 2019 achievement
	Site Management	Presence of camp manager/administrator	Yes/No	Yes	Yes
	Protection	% of persons benefitted from community based protection	100%	19%	18%
	Shelter	Usable area per person (sq.m)	20	84	79
-	WASH	No. of persons per water point	250	120	126
		No. of persons per latrine	20	16	17
	Health	No. of persons per health facility	6,000	5,863	3,094
	Education	% of children access to teaching & learning centre	100%	61%	64%
	Food Security	% of HHs received general food distribution/e-vouchers	100%	95%	88%



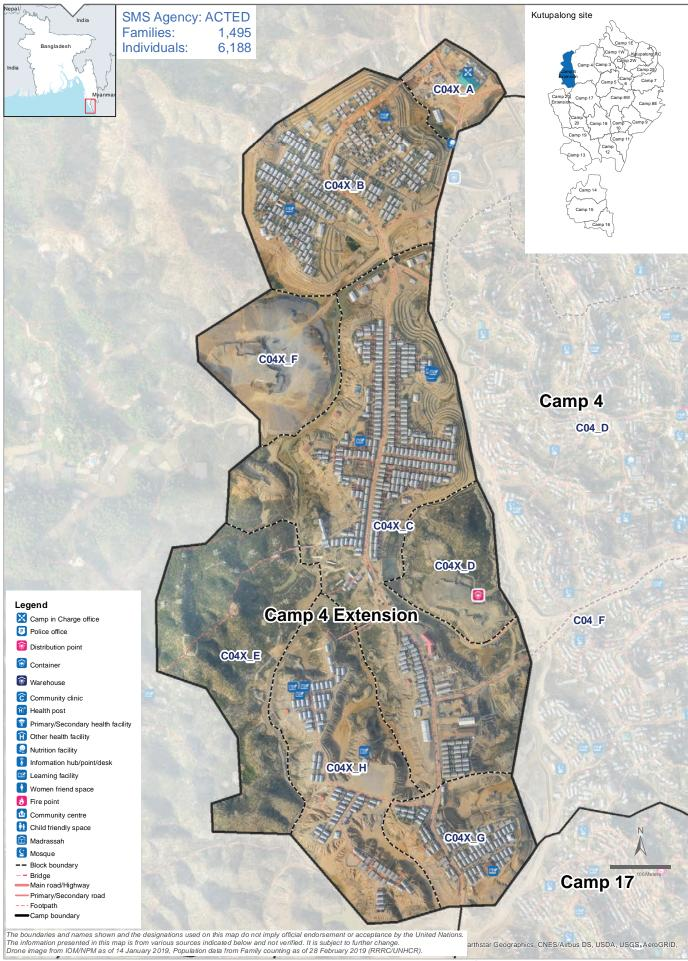
Less than 50%/minimum standard



50-80%/minimum standard



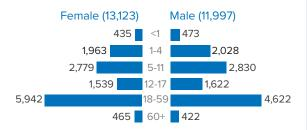






January-February 2019

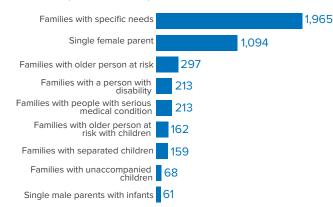
### Refugees (individuals) by age and gender breakdown (Source: RRRC/UNHCR)



### Trend of new arrivals (individuals) in 2019 (Source: RRRC/UNHCR)



### Refugees (HHs) with specific needs (Source: RRRC/UNHCR)



### Abu Saleh Md. Obaidullah obaidollah@gmail.com; camp5rrrc@gmail.com +880 17 3129 1855/18 4746 6805 **SMS** Agency DRC Ali Saleh ali.saleh@drc.ngo +880 18 8002 9822 Camp area 615,297 sq.m Total households 6,047 Total individuals 25,120 Population density 16 (sq.m per person) 13,669 Children under 17 yrs. Elephant watch towers 0 218 Fire points 2 Information points 2 Distribution centers (all type) 1 Police posts 19 Refugees (individuals) relocated from the camp

**RRRC** 

**Camp in Charge** 



# Site Management (SM) (Source: UNHCR/DRC)

<ul><li>Camp coordination meeting</li></ul>	Bi-weekly
■ Emergency response coordination meeting	Ad-hoc
Presence of service monitoring agency	Yes
■ Feedback / complaint mechanism functioning	Yes
Safety Unit Volunteer (SUVs) functioning	Yes
No. of partners reached by CCCM trainings	11
No. of refugees committees	4

Assessment

(Source.	Bource. Section 300 Section 4443, Bit Cy					
	Site Management	DRC				
	Protection	DRC, HI, TAI, BRAC				
*	GBV	BRAC, TAI				
<b>S</b> il	Child Protection	TDH, BRAC, SCI				
	Shelter/NFIs	DRC, Caritas, SMEP, FAO, REACH, IUCN, CNRS,				
7	WASH	NGOF, ACF, BRAC, OXFAM, SCI, MoDMR, WA, OBAT, MSF, DPHE, GRC/BDRCS				
	Nutrition	CWW				
***************************************	Health	BRAC, FH/MTI, FH, MTI, RTMI				
	Education	CODEC, SCI, Sesame Street, BRAC, Friendship, DAM, MUKTI, RISDA, JCF, OBAT				
<b>&amp;</b>	Food Security	WFP				
· 19	Environment	IUCN				

HELVETAS/REACH NPM/IOM

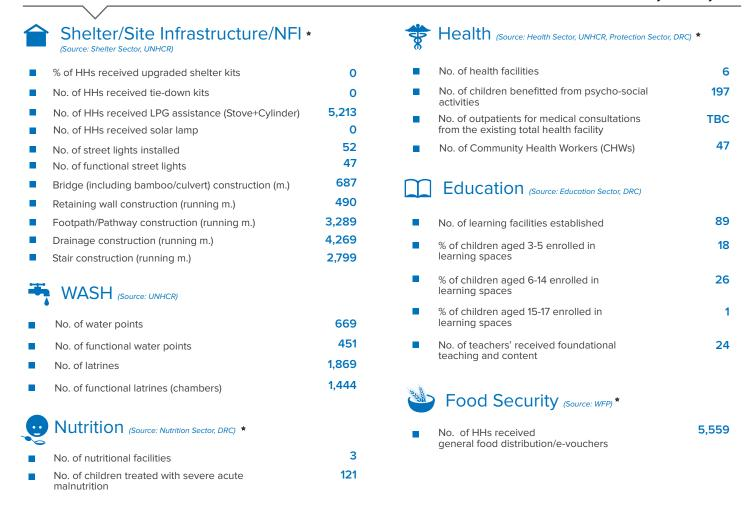
# No. of partners' presence by sector (39) Protection (Source: Protection Sector, UNHCR/DRC)

No. of child friendly spaces	12
No. of counselling centres	1
<ul><li>No. of mental health service centres (MHSC)</li></ul>	1
<ul><li>No. of health facility with GBV CM/PSS</li></ul>	1
<ul> <li>No. of integrated community centres</li> </ul>	2
No. of children benefitting from PSS activities	80
<ul> <li>No. of individuals benefitting from life skills and resilience programming</li> </ul>	110
■ No. of safe space for women and girls (SSWG)	2
No. of women led community centre (WLCC)	0

Camp Profile focused on the effective & efficient rolling out coordination and good governance at camp level, continuity and measuring of services & its minimum standard as being agreed by the respective sectors.

The data used in the camp profile have been extracted from secondary and tertiary sources such as ISCG/Sector/WGs,

January-February 2019



### Site management service monitoring

Secto	r	Indicator	Sector standard	December, 2018 achievement	February, 2019 achievement
	Site Management	Presence of camp manager/administrator	Yes/No	Yes	Yes
	Protection	% of persons benefitted from community based protection	100%	217%	217%
	Shelter	Usable area per person (sq.m)	20	16	16
-	WASH	No. of persons per water point	250	38	38
		No. of persons per latrine	20	13	13
	Health	No. of persons per health facility	6,000	5,023	4,187
	Education	% of children access to teaching & learning centre	100%	44%	45%
	Food Security	% of HHs received general food distribution/e-vouchers	100%	91%	92%



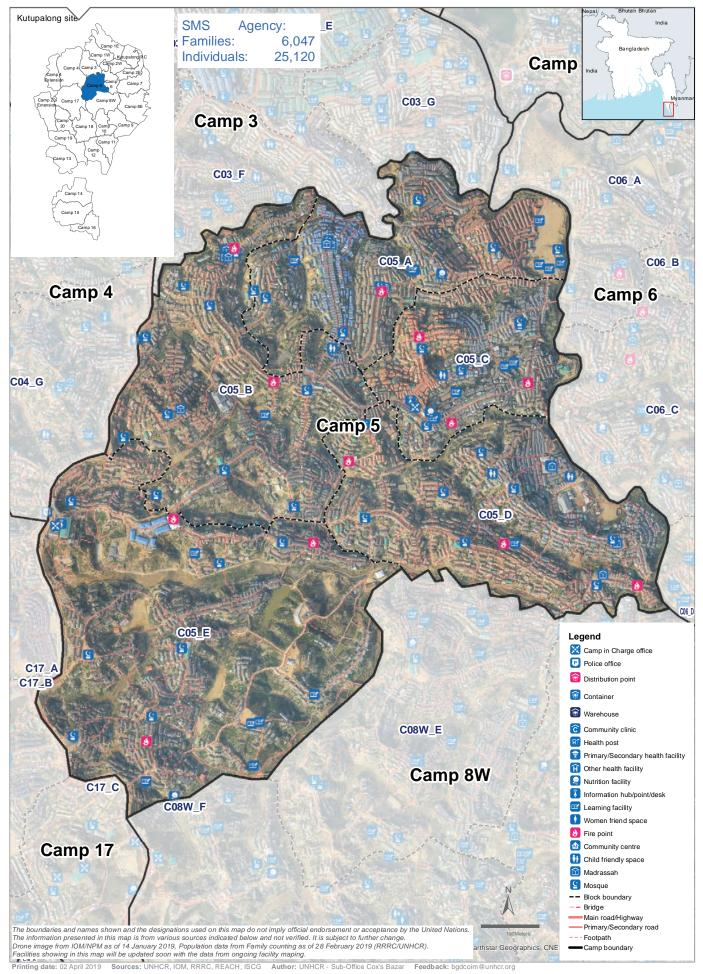
Less than 50%/minimum standard



50-80%/minimum standard

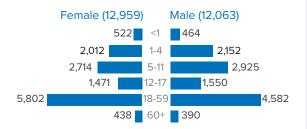




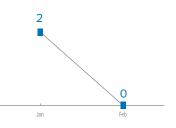


January-February 2019

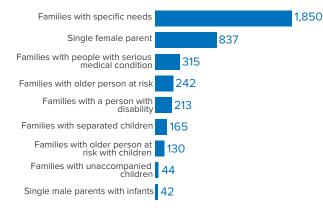
### Refugees (individuals) by age and gender breakdown (Source: RRRC/UNHCR)



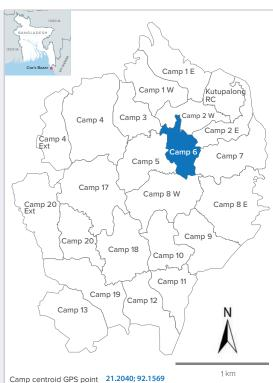
### Trend of new arrivals (individuals) in 2019 (Source: RRRC/UNHCR)



### Refugees (HHs) with specific needs (Source: RRRC/UNHCR)



### **Camp in Charge RRRC** Md. AtiquI Islam atiqpostcueb@gmail.com +880 17 3101 1964 **SMS** Agency DRC Md. Shabbir Mortuja shabbir.mortuja@drc.ngo +880 17 7750 0746 Camp area 362,014 sq.m Total households 5,826 Total individuals 25,022 Population density 10 (sq.m per person) 13.810 Children under 17 yrs. Elephant watch towers 0 180 Fire points Information points 0 Distribution centers (all type) 0 Police posts Refugees (individuals) relocated from the camp



# Site Management (SM) (Source: UNHCR/DRC)

Camp coordination meeting	Monthly
■ Emergency response coordination meeting	Monthly
Presence of service monitoring agency	Yes
■ Feedback / complaint mechanism functioning	Yes
Safety Unit Volunteer (SUVs) functioning	Yes
<ul> <li>No. of partners reached by CCCM trainings</li> </ul>	17
No. of refugees committees	3

## No. of partners' presence by sector (36) Protection (Source: Protection Sector, UNHCR/DRC)

Source	. Sector/Sub-Sector 4vvs, L	orc)
<b>AND</b>	Site Management	DRC (SMS)
4	Protection	BNWLA, DRC, HI, HELVETAS/SCI/PIN, BRAC
*1	GBV	BNWLA, BRAC, IRC
<b>S</b> il	Child Protection	CODEC
	Shelter/NFIs	DRC, SMEP, FAO, REACH, CNRS, Nabolok
<b>*</b>	WASH	ACF, BRAC, Friendship, OXFAM, MUKTI, MoDMR, WA, Plan, DPHE, GRC/BDRCS
<b>6</b>	Nutrition	ACF, BRAC, SHED, SARPV, WC
***	Health	BRAC, FH/MTI, GK, RTMI, MTI
	Education	CODEC, SCI, Sesame Street, BRAC, Plan, MUKTI
<b>a</b>	Food Security	WFP
	Environment	IUCN
	Assessment	HELVETAS/REACH, NPM/IOM

No. of child friendly spaces	4
No. of counselling centres	0
No. of mental health service centres (MHSC)	1
No. of health facility with GBV CM/PSS	0
No. of integrated community centres	1
No. of children benefitting from PSS activities	0
No. of individuals benefitting from life skills and	0
resilience programming	
No. of safe space for women and girls (SSWG)	1
No. of women led community centre (WLCC)	0

Camp Profile focused on the effective & efficient rolling out coordination and good governance at camp level, continuity and measuring of services & its minimum standard as being agreed by the respective sectors.

The data used in the camp profile have been extracted from secondary and tertiary sources such as ISCG/Sector/WGs,



January-February 2019

	Shelter/Site Infrastructure/NFI (Source: Shelter Sector, UNHCR)	*		Health (Source: Health Sector, UNHCR, Protection Sector, DR	PC) *
	% of HHs received upgraded shelter kits	0	•	No. of health facilities	4
	No. of HHs received tie-down kits	0	•	No. of children benefitted from psycho-social activities	TBC
	No. of HHs received LPG assistance (Stove+Cylinder)	5,562		No. of outpatients for medical consultations	ТВС
	No. of HHs received solar lamp	0		from the existing total health facility	
	No. of street lights installed	27		No. of Community Health Workers (CHWs)	37
	No. of functional street lights	16			
	Bridge (including bamboo/culvert) construction (m.)	84	$\bigcap$	Education (Source: Education Sector, DRC)	
	Retaining wall construction (running m.)	363		,,,,,,,,,,,,,,,,,,,,,,,,,,,,,,,,,,,,,,,	
	Footpath/Pathway construction (running m.)	829	•	No. of learning facilities established	216
	Drainage construction (running m.)	5,721		% of children aged 3-5 enrolled in	14
	Stair construction (running m.)	2,825		learning spaces	
7	WASH (Source: REACH-9)		•	% of children aged 6-14 enrolled in learning spaces	25
	No. of water points	478	•	% of children aged 15-17 enrolled in learning spaces	1
	No. of functional water points	359	•	No. of teachers' received foundational	423
	No. of latrines	925		teaching and content	
•	No. of functional latrines (chambers)	727		Food Security (Source: WFP.) *	
<b>9</b>	Nutrition (Source: Nutrition Sector, DRC) *			No. of HHs received	7,670
	No. of nutritional facilities	6		general food distribution/e-vouchers	
	No. of children treated with severe acute malnutrition	98			

### Site management service monitoring

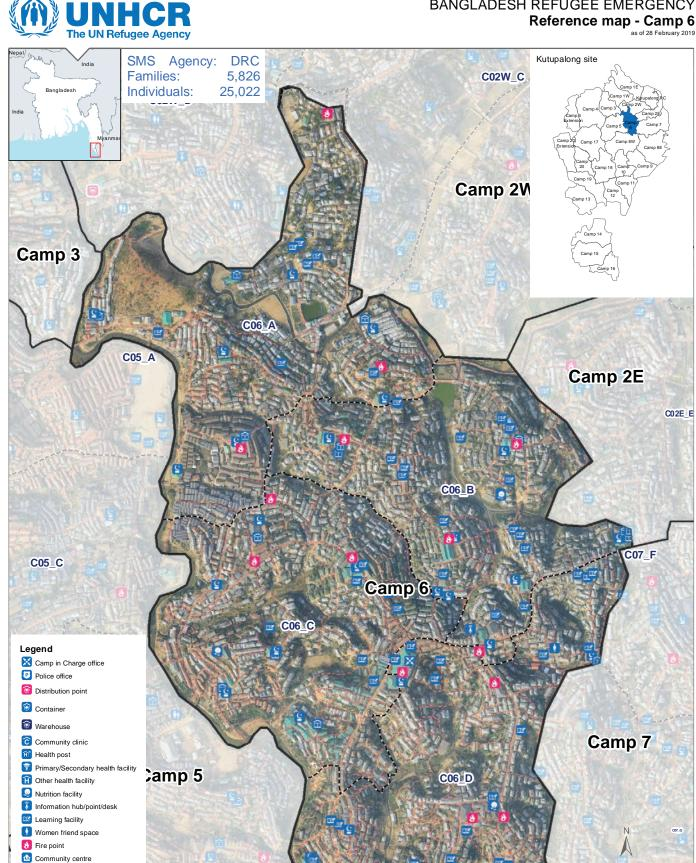
Secto	or	Indicator	Sector standard	December, 2018 achievement	February, 2019 achievement
<b>I</b>	Site Management	Presence of camp manager/administrator	Yes/No	Yes	Yes
	Protection	% of persons benefitted from community based protection	100%	15%	15%
	Shelter	Usable area per person (sq.m)	20	11	11
-	WASH	No. of persons per water point	250	52	52
		No. of persons per latrine	20	27	27
***************************************	Health	No. of persons per health facility	6,000	4,998	6,256
	Education	% of children access to teaching & learning centre	100%	40%	40%
	Food Security	% of HHs received general food distribution/e-vouchers	100%	131%	132%

Less than 50%/minimum standard 50-80%/minimum standard









The boundaries and names shown and the designations used on this map do not imply official endorsement or acceptance by the United Nations. The information presented in this map is from various sources indicated below and not verified. It is subject to further change. Drone image from IOM/NPM as of 14 January 2019, Population data from Family counting as of 28 February 2019 (RRRC/UNHCR). Printing date: 02 April 2019 Sources: UNHCR, IOM, RRRC, REACH, ISCG Author: UNHCR - Sub-Office Cox's Bazar Feedback: bgdcoim@unhcr.org

Camp 8W

iii Child friendly space Madrassah Mosque -- Block boundary -- Bridge
--- Main road/Highway

Primary/Secondary road

--- Footpath Camp boundary C08E\_B

arthstar Geographics, CNES/Airbus DS, USDA, USGS, AeroGRID,

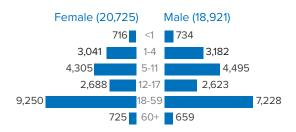
C08W\_A

Camp 8E

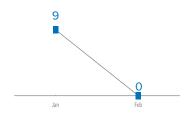


January-February 2019

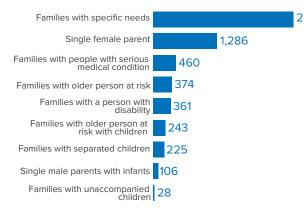
### Refugees (individuals) by age and gender breakdown (Source: RRRC/UNHCR)



### Trend of new arrivals (individuals) in 2019 (Source: RRRC/UNHCR)



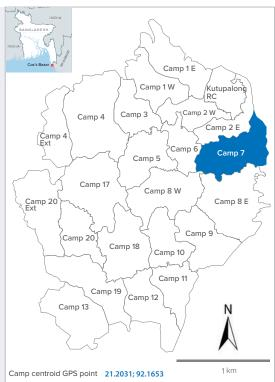
### Refugees (HHs) with specific needs (Source: RRRC/UNHCR)



### Md. Muzahid camp7@rrrc.gov.bd +01316 984 612 **SMS** Agency BRAC Roberts Sila Muthini rs.muthini@brac.net +880 18 4745 5995 Camp area 714,085 sq.m Total households 9,411 Total individuals 39,646 Population density 11 (sq.m per person) 21.784 Children under 17 yrs. Elephant watch towers 2 135 Fire points Information points Distribution centers (all type) 6 Police posts 0 Refugees (individuals) relocated from the camp

**RRRC** 

**Camp in Charge** 



## Site Management (SM) (Source: UNHCR/DRC)

Camp coordination meeting	Bi-weekly
Emergency response coordination meeting	Ad-hoc
Presence of service monitoring agency	Yes
Feedback / complaint mechanism functioning	Yes
Safety Unit Volunteer (SUVs) functioning	Yes
No. of partners reached by CCCM trainings	TBC
No. of refugees committees	5

## No. of partners' presence by sector (35) Protection (Source: Protection Sector, UNHCR/DRC)

Assessment

(Source: Sector/Sub-	sector 4Ws, BRAC	")
Site Man	agement BR	AC
Protection	on BN	WLA, DRC, HELVETAS/SCI/PIN
<b>₩</b> GBV	BN	WLA, PULSE, MUKTI, BRAC
Child Pro	otection CC	DEC
Shelter/N	NFIs BR	AC, Friendship, DRC, SMEP, FAO, ACH, IUCN, CNRS
<b>WASH</b>	Mo	F, BRAC, MUKTI, WVI, TdH, NGOF, DMR, PA, Friendship, Plan, OBAT, MSF, HE, IHH/SKB
Nutrition	AC	F, BRAC, SHED
# Health	BR	AC, Friendship
Educatio		DEC, SCI, Sesame Street, ACF, BRAC, n, DAM, MUKTI, JCF, Friendship, SKB,
Food Se	curity AC	F/MUKTI
Environm	ent IUC	N

HELVETAS/REACH, NPM/IOM

<ul><li>No. of child friendly spaces</li></ul>	9
No. of counselling centres	1
<ul><li>No. of mental health service centres (MHSC)</li></ul>	1
No. of health facility with GBV CM/PSS	0
<ul> <li>No. of integrated community centres</li> </ul>	0
No. of children benefitting from PSS activities	0
<ul> <li>No. of individuals benefitting from life skills and</li> </ul>	25
resilience programming	
No. of safe space for women and girls (SSWG)	2
No. of women led community centre (WLCC)	0

Camp Profile focused on the effective & efficient rolling out coordination and good governance at camp level, continuity and measuring of services & its minimum standard as being agreed by the respective sectors.

The data used in the camp profile have been extracted from secondary and tertiary sources such as ISCG/Sector/WGs,

January-February 2019

Shelter/Site Infrastructure/NFI (Source: Shelter Sector, UNHCR)	*	Health (Source: Health Sector, UNHCR, Protection Sector) *	
% of HHs received upgraded shelter kits	0	No. of health facilities	14
No. of HHs received tie-down kits	0	<ul> <li>No. of children benefitted from psycho-social activities</li> </ul>	TBC
No. of HHs received LPG assistance (Stove+Cylinder)	.,	<ul> <li>No. of outpatients for medical consultations from the existing total health facility</li> </ul>	ТВС
<ul> <li>No. of HHs received solar lamp</li> <li>No. of street lights installed</li> <li>No. of functional street lights</li> </ul>	0 138 121	No. of Community Health Workers (CHWs)	58
<ul><li>Bridge (including bamboo/culvert) construction (m.)</li><li>Retaining wall construction (running m.)</li></ul>	571 2,097	Education (Source: Education Sector)	
■ Footpath/Pathway construciton (running m.)	5,045	No. of learning facilities established	240
<ul><li>Drainage construction (running m.)</li><li>Stair construction (running m.)</li></ul>	5,405 2,684	% of children aged 3-5 enrolled in learning spaces	21
WASH (Source: UNHCR)		% of children aged 6-14 enrolled in learning spaces	37
No. of water points	825	% of children aged 15-17 enrolled in learning spaces	1
No. of functional water points	629	No. of teachers' received foundational	378
No. of latrines	1,507	teaching and content	
No. of functional latrines (chambers)	1,301	Food Security (Source: WFP) *	
Nutrition (Source: Nutrition Sector) *		<ul> <li>No. of HHs received general food distribution/e-vouchers</li> </ul>	9,110
No. of nutritional facilities	9	general lood distribution/e-vouchers	
<ul> <li>No. of children treated with severe acute malnutrition</li> </ul>	250		

## Site management service monitoring

Secto	or	Indicator	Sector standard	December, 2018 achievement	February, 2019 achievement
	Site Management	Presence of camp manager/administrator	Yes/No	Yes	Yes
	Protection	% of persons benefitted from community based protection	100%	90%	90%
	Shelter	Usable area per person (sq.m)	20	12	12
-	WASH	No. of persons per water point	250	48	48
		No. of persons per latrine	20	26	26
	Health	No. of persons per health facility	6,000	3,947	2,832
	Education	% of children access to teaching & learning centre	100%	59%	59%
	Food Security	% of HHs received general food distribution/e-vouchers	100%	76%	97%



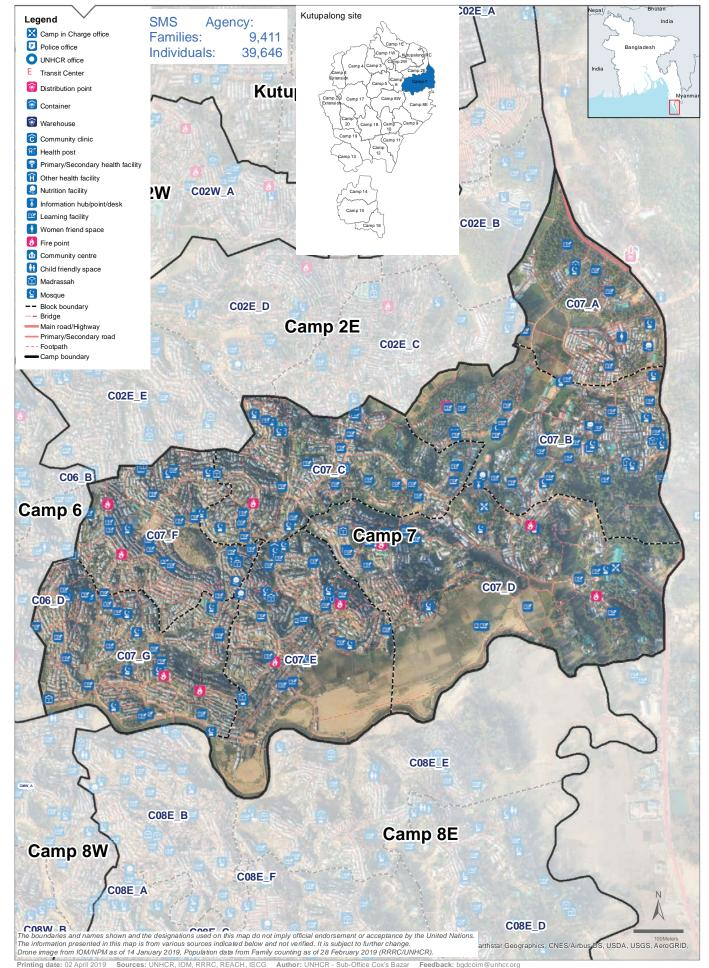
Less than 50%/minimum standard



50-80%/minimum standard

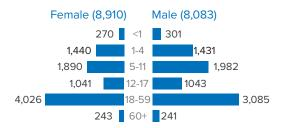






January-February 2019

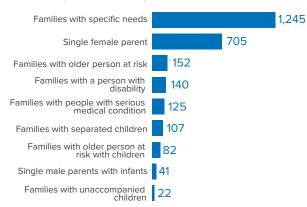
### Refugees (individuals) by age and gender breakdown (Source: RRRC/UNHCR)



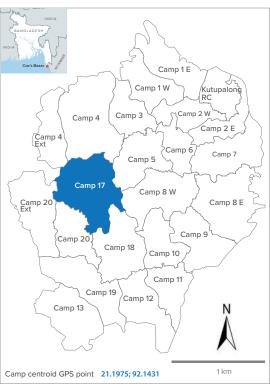
### Trend of new arrivals (individuals) in 2019 (Source: RRRC/UNHCR)



### Refugees (HHs) with specific needs (Source: RRRC/UNHCR)



### **Camp in Charge RRRC** Abu Saleh Md. Obaidullah obaidollah@gmail.com; camp5rrrc@gmail.com +880 17 3129 1855/18 4746 6805 **SMS** Agency **ACTED Ewa Gheeraert** ewa.gheeraert@acted.org +880 18 8917 0267 Camp area 954,134 sq.m Total households 4,020 Total individuals 16,993 Population density 42 (sq.m per person) Children under 17 yrs. 9,398 Elephant watch towers 0 Fire points 0 Information points 1 3 Distribution centers (all type) 0 Police posts 88 Refugees (individuals) relocated from the camp



# Site Management (SM) (Source: UNHCR/ACTED)

Camp coordination meeting	Monthly
Emergency response coordination meeting	Bi-weekly
Presence of service monitoring agency	Yes
Feedback / complaint mechanism functioning	Yes
Safety Unit Volunteer (SUVs) functioning	Yes
No. of partners reached by CCCM trainings	4
No. of refugees committees	2

### No. of partners' presence by sector (41)

(Source: Sector/Sub-sector 4Ws, ACTED)					
	Site Management	HELVETAS/ACTED			
	Protection	BRAC, YPSA, BNWLA			
*	GBV	BRAC, RI, PULSE, DCA			
<b>S</b>	Child Protection	RI, SCI, BRAC, BITA, Plan, TDH, AMURT/SKUS			
	Shelter/NFIs	BRAC, Caritas, SCI, ACTED, SMEP, FAO, REACH, IUCN, CNRS, Nabolok, ESDO, SKUS, TF			
-	WASH	NGOF, BRAC, Caritas, Friendship, SCI, OBAT, MSF, DSK, BDRCS, SPACE			
<b>6</b>	Nutrition	SCI, CWW			
*	Health	BRAC, RI, SCI, RTMI			
	Education	BRAC, SCI, Sesame Street, YPSA, JCF Friendship, DAM, MUKTI, AMURT/SKUS			
<b>3</b>	Food Security	WFP			
	Environment	IUCN, AF, SSS			
	Assessment	HELVETAS/REACH, NPM/IOM			

# Protection (Source: Protection Sector, UNHCR/ACTED)

No. of child friendly spaces	11
No. of counselling centres	0
No. of mental health service centres (MHSC)	0
No. of health facility with GBV CM/PSS	0
No. of integrated community centres	1
No. of children benefitting from PSS activities	154
No. of individuals benefitting from life skills and	1,035
resilience programming	
No. of safe space for women and girls (SSWG)	12
No. of women led community centre (WLCC)	0

Camp Profile focused on the effective & efficient rolling out coordination and good governance at camp level, continuity and measuring of services & its minimum standard as being agreed by the respective sectors.

The data used in the camp profile have been extracted from secondary and tertiary sources such as ISCG/Sector/WGs,



January-February 2019

	Shelter/Site Infrastructure/NFI (Source: Shelter Sector, UNHCR, ACTED)	*		Health (Source: Health Sector, UNHCR, Protection Sector) *	
	% of HHs received upgraded shelter kits	0		No. of health facilities	8
	No. of HHs received tie-down kits	0		No. of children benefitted from psycho-social activities	2,343
	No. of HHs received LPG assistance (Stove+Cylinder)	3,127		No. of outpatients for medical consultations	TBC
	No. of HHs received solar lamp	0	_	from the existing total health facility	150
	No. of street lights installed	304	•	No. of Community Health Workers (CHWs)	72
	No. of functional street lights	192			
	Bridge (including bamboo/culvert) construction (m.)	622	$\square$	Education (Source: Education Sector)	
	Retaining wall construction (running m.)	12,565			
	Footpath/Pathway construction (running m.)	3,806	•	No. of learning facilities established	77
	Drainage construction (running m.)	28,542	•	% of children aged 3-5 enrolled in	30
	Stair construction (running m.)	17,796		learning spaces	
=	WASH (Source: UNHCR)		•	% of children aged 6-14 enrolled in learning spaces	40
	No. of water points	625	•	% of children aged 15-17 enrolled in learning spaces	0
	No. of functional water points	445		No. of teachers' received foundational	149
	No. of latrines	1,532		teaching and content	
	No. of functional latrines (chambers)	1,359			
	,			Food Security (Source: WFP) ★	
<b>6</b>	Nutrition (Source: Nutrition Sector) *			No. of HHs received general food distribution/e-vouchers	3,504
	No. of nutritional facilities	5		general lood distribution/e-vouchers	
•	No. of children treated with severe acute malnutrition	76			

## Site management service monitoring

Secto	r	Indicator	Sector standard	December, 2018 achievement	February, 2019 achievement
<b>PAT</b>	Site Management	Presence of camp manager/administrator	Yes/No	Yes	Yes
	Protection	% of persons benefitted from community based protection	100%	98%	98%
	Shelter	Usable area per person (sq.m)	20	42	42
-	WASH	No. of persons per water point	250	27	27
		No. of persons per latrine	20	11	11
<b>1</b>	Health	No. of persons per health facility	6,000	2,117	2,124
	Education	% of children access to teaching & learning centre	100%	69%	70%
	Food Security	% of HHs received general food distribution/e-vouchers	100%	107%	87%



Less than 50%/minimum standard

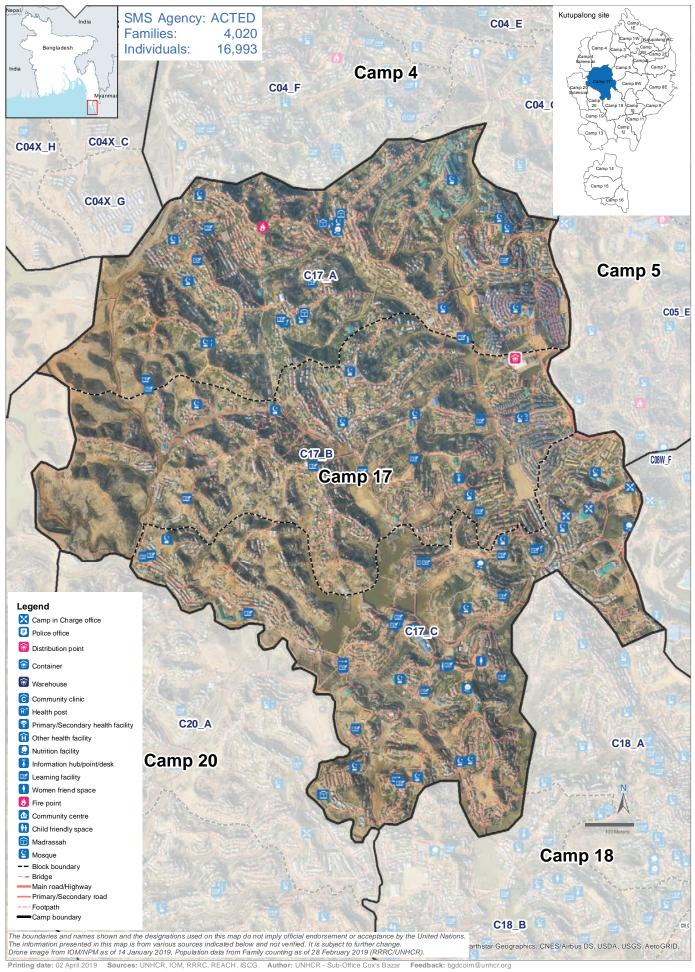


50-80%/minimum standard





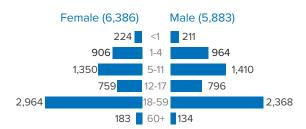




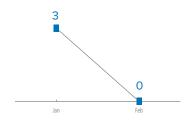
P-3/3

January-February 2019

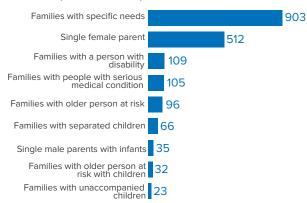
### Refugees (individuals) by age and gender breakdown (Source: RRRC/UNHCR)



### Trend of new arrivals (individuals) in 2019 (Source: RRRC/UNHCR)



### Refugees (HHs) with specific needs (Source: RRRC/UNHCR)

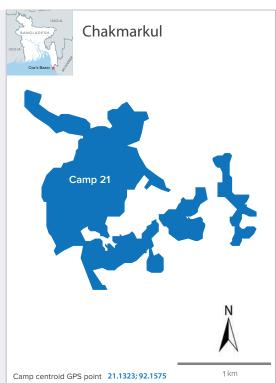


## No. of partners' presence by sector (24) Protection (Source: Protection Sector, UNHCR/ADRA)

(Source: Sector/Sub-sector 4Ws, ADRA)



Camp in Charge	RRRC			
Kazi Faruk Ahmed				
kazifarukdae@gmail.com				
+880 17 1102 1107				
SMS Agency	ADRA			
Md Rafiqul Islam				
rofiq@adrabd.org				
+880 17 1802 7690				
Camp area <b>404,10</b>	3 sq.m			
Total households	3,017			
Total individuals	12,269			
Population density	21			
(sq.m per person)				
Children under 17 yrs.	6,620			
Elephant watch towers	6			
Fire points	60			
Information points	2			
Distribution centers (all ty	pe) <b>3</b>			
Police posts	0			
Refugees (individuals)	4			
relocated from the camp				



# Site Management (SM) (Source: UNHCR/ADRA)

Camp coordination meeting	Bi-weekly
Emergency response coordination meeting	Bi-weekly
Presence of service monitoring agency	Yes
Feedback / complaint mechanism functioning	Yes
Safety Unit Volunteer (SUVs) functioning	Yes
No. of partners reached by CCCM trainings	0
No. of refugees committees	0

No. of child friendly spaces	21
No. of counselling centres	1
No. of mental health service centres (MHSC)	0
No. of health facility with GBV CM/PSS	0
No. of integrated community centres	1
No. of children benefitting from PSS activities	0
No. of individuals benefitting from life skills and	0
resilience programming	
No. of safe space for women and girls (SSWG)	1
No. of women led community centre (WLCC)	0

Camp Profile focused on the effective & efficient rolling out coordination and good governance at camp level, continuity and measuring of services & its minimum standard as being agreed by the respective sectors.

The data used in the camp profile have been extracted from secondary and tertiary sources such as ISCG/Sector/WGs,



January-February 2019

Shelter/Site Infrastructure/NFI (Source: Shelter Sector, UNHCR)	*	Health (Source: Health Sector, UNHCR, Protection Sector) ★	
% of HHs received upgraded shelter kits	0	No. of health facilities	5
■ No. of HHs received tie-down kits	0	<ul> <li>No. of children benefitted from psycho-social activities</li> </ul>	TBC
<ul><li>No. of HHs received LPG assistance (Stove+Cylinder)</li><li>No. of HHs received solar lamp</li></ul>	3,033	<ul> <li>No. of outpatients for medical consultations from the existing total health facility</li> </ul>	твс
<ul><li>No. of street lights installed</li><li>No. of functional street lights</li></ul>	207 TBC	No. of Community Health Workers (CHWs)	30
Bridge (including bamboo/culvert) construction (m.)      Retaining wall construction (running m.)	969 3,238	Education (Source: Education Sector, ADRA)	
Footpath/Pathway construction (running m.)	8,239	<ul> <li>No. of learning facilities established</li> </ul>	85
<ul><li>Drainage construction (running m.)</li><li>Stair construction (running m.)</li></ul>	4,652 2,527	% of children aged 3-5 enrolled in learning spaces	21
WASH (Source: UNHCR)		% of children aged 6-14 enrolled in learning spaces	40
No. of water points	251	% of children aged 15-17 enrolled in learning spaces	3
No. of functional water points	170	No. of teachers' received foundational	164
No. of latrines	680	teaching and content	
No. of functional latrines (chambers)	606	Food Security *	
Nutrition (Source: Nutrition Sector, ADRA) *		No. of HHs received general food distribution/e-vouchers	3,288
No. of nutritional facilities	No. of nutritional facilities 2		
No. of children treated with severe acute malnutrition	41		

### Site management service monitoring

Secto	r	Indicator	Sector standard	December, 2018 achievement	February, 2019 achievement
	Site Management	Presence of camp manager/administrator	Yes/No	Yes	Yes
	Protection	% of persons benefitted from community based protection	100%	139%	139%
	Shelter	Usable area per person (sq.m)	20	33	33
-	WASH	No. of persons per water point	250	49	49
		No. of persons per latrine	20	18	18
	Health	No. of persons per health facility	6,000	3,065	2,454
	Education	% of children access to teaching & learning centre	100%	66%	64%
	Food Security	% of HHs received general food distribution/e-vouchers	100%	104%	109%



Less than 50%/minimum standard

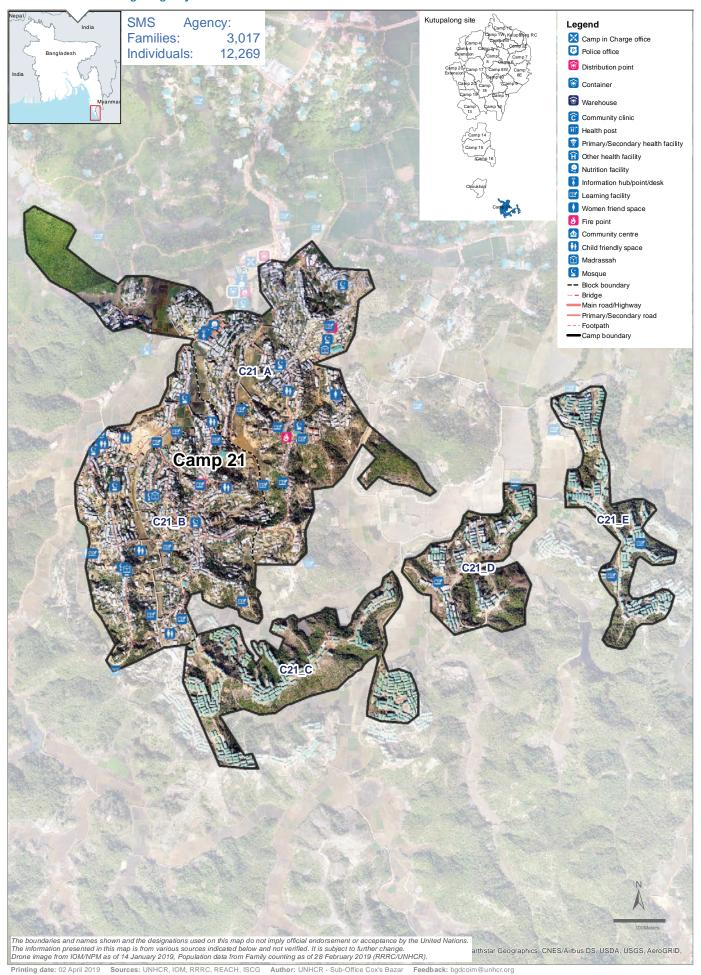


50-80%/minimum standard





## BANGLADESH REFUGEE EMERGENCY Reference map - Camp 21 as of 28 February 2019

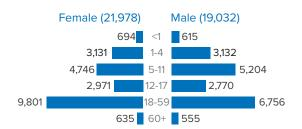




#### Monthly camp profile: Camp 26 (NYP EXT)

January-February 2019

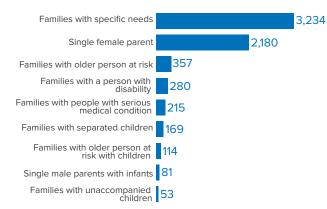
## Refugees (individuals) by age and gender breakdown (Source: RRRC/UNHCR)



#### Trend of new arrivals (individuals) in 2019 (Source: RRRC/UNHCR)



### Refugees (HHs) with specific needs (Source: RRRC/UNHCR)



#### **Camp in Charge RRRC** Md. Abdul Hannan cicnayapara@gmail.com +880 18 1852 3324 **SMS** Agency **ADRA** Camp 25 Anwar Hossen anwarhossen@adrabd.org Camp 24 +880 18 1537 4842 Nayapara RC Camp area 1,720,942 sq.m 9,393 Total households Total individuals 41,010 Population density 38 (sq.m per person) Children under 17 yrs. 23.263 Elephant watch towers 11 63 Fire points Information points 1 11 Distribution centers (all type) 2 Police posts Registered Camp Refugees (individuals) 0 relocated from the camp Camp centroid GPS point 21.9501; 92.2539

# Site Management (SM) (Source: UNHCR/ADRA)

Camp coordination meeting	Bi-weekly
Emergency response coordination meeting	Bi-weekly
Presence of service monitoring agency	Yes
Feedback / complaint mechanism functioning	Yes
Safety Unit Volunteer (SUVs) functioning	Yes
No. of partners reached by CCCM trainings	5
No. of refugees committees	3



# No. of partners' presence by sector (27) Protection (Source: Protection Sector, UNHCR/ADRA)

No. of child friendly spaces	8
No. of counselling centres	1
No. of mental health service centres (MHSC)	0
No. of health facility with GBV CM/PSS	0
No. of integrated community centres	1
No. of children benefitting from PSS activities	184
No. of individuals benefitting from life skills and	0
resilience programming	
No. of safe space for women and girls (SSWG)	1
No. of women led community centre (WLCC)	0



## Monthly camp profile: Camp 26 (NYP EXT)

January-February 2019

Shelter/Site Infrastructure/NF (Source: Shelter Sector, UNHCR)	*	Health (Source: Health Sector, UNHCR, Protection Sector) *	
% of HHs received upgraded shelter kits	0	No. of health facilities	16
■ No. of HHs received tie-down kits	0	<ul> <li>No. of children benefitted from psycho-social activities</li> </ul>	TBC
No. of HHs received LPG assistance (Stove+Cylinder	7,222	No. of outpatients for medical consultations	ТВС
<ul> <li>No. of HHs received solar lamp</li> </ul>	0	from the existing total health facility	40
No. of street lights installed	69	No. of Community Health Workers (CHWs)	12
<ul> <li>No. of functional street lights</li> </ul>	22		
<ul> <li>Bridge (including bamboo/culvert) construction (m.)</li> </ul>	595	Education (Source: Education Sector)	
Retaining wall construction (running m.)	2,014		
Footpath/Pathway construction (running m.)	14,565	<ul> <li>No. of learning facilities established</li> </ul>	110
Drainage construction (running m.)	4,928	% of children aged 3-5 enrolled in	12
Stair construction (running m.)	272	learning spaces	
WASH (Source: UNHCR)		% of children aged 6-14 enrolled in learning spaces	22
No. of water points	401	% of children aged 15-17 enrolled in learning spaces	3
No. of functional water points	201	No. of teachers' received foundational	142
No. of latrines	1,712	teaching and content	
No. of functional latrines (chambers)	1,405	Food Security (Source: WFP) *	
Nutrition (Source: Nutrition Sector, ADRA) *		No. of HHs received general food distribution/e-vouchers	3,388
No. of nutritional facilities	7	general lood distribution to deficio	
No. of children treated with severe acute malnutrition	23		

# Site management service monitoring

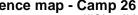
Secto	r	Indicator	Sector standard	December, 2018 achievement	February, 2019 achievement
	Site Management	Presence of camp manager/administrator	Yes/No	Yes	Yes
	Protection	% of persons benefitted from community based protection	100%	39%	39%
	Shelter	Usable area per person (sq.m)	20	42	42
-	WASH	No. of persons per water point	250	102	102
		No. of persons per latrine	20	24	24
	Health	No. of persons per health facility	6,000	6,877	5,859
	Education	% of children access to teaching & learning centre	100%	23%	32%
	Food Security	% of HHs received general food distribution/e-vouchers	100%	107%	143%



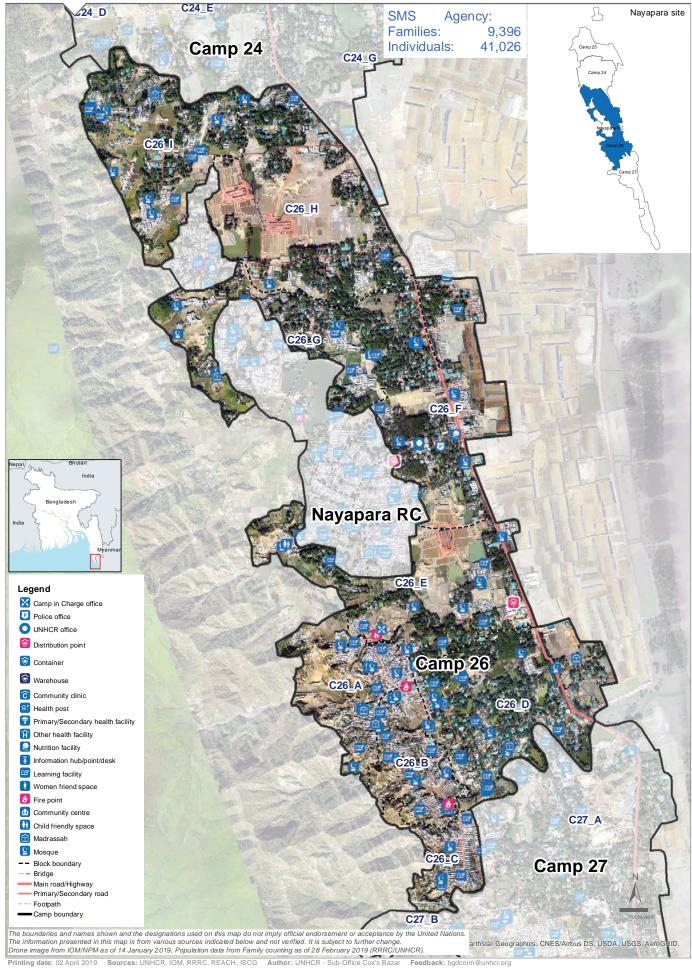
Less than 50%/minimum standard 50-80%/minimum standard









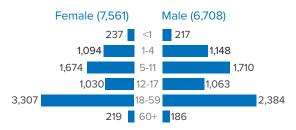


Feedback: bgdcoim@unhcr.org

#### Monthly camp profile: Camp 27

January-February 2019

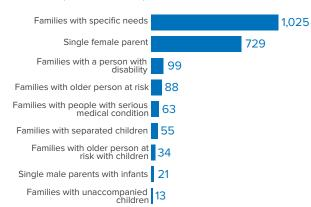
### Refugees (individuals) by age and gender breakdown (Source: RRRC/UNHCR)



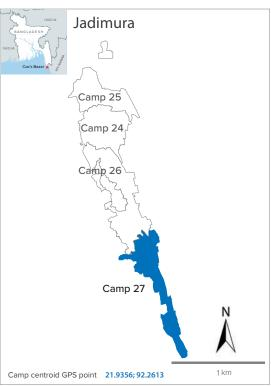
#### Trend of new arrivals (individuals) in 2019 (Source: RRRC/UNHCR)



#### Refugees (HHs) with specific needs (Source: RRRC/UNHCR)



#### **Camp in Charge RRRC** Mr. Md. Rafiqul Islam rafiquesaratoil@gmail.com +880 17 1210 4779 **SMS** Agency **ADRA** Khondoker Imtiaz Hossain khondoker@adrabd.org +880 18 8211 3007 Camp area 1,334,319 sq.m Total households 3,150 Total individuals 14,269 Population density 65 (sq.m per person) 8.173 Children under 17 yrs. Elephant watch towers 2 60 Fire points 1 Information points 5 Distribution centers (all type) 0 Police posts 0 Refugees (individuals) relocated from the camp



# Site Management (SM) (Source: UNHCR/ADRA)

Camp coordination meeting	Bi-weekly
Emergency response coordination meeting	Bi-weekly
Presence of service monitoring agency	Yes
Feedback / complaint mechanism functioning	Yes
Safety Unit Volunteer (SUVs) functioning	Yes
No. of partners reached by CCCM trainings	1
No. of refugees committees	2





No. of child friendly spaces	6
No. of counselling centres	3
<ul><li>No. of mental health service centres (MHSC)</li></ul>	0
No. of health facility with GBV CM/PSS	0
No. of integrated community centres	0
No. of children benefitting from PSS activities	41
<ul> <li>No. of individuals benefitting from life skills and</li> </ul>	0
resilience programming	
<ul><li>No. of safe space for women and girls (SSWG)</li></ul>	1
No. of women led community centre (WLCC)	0



#### Monthly camp profile: Camp 27

January-February 2019

Shelter/Site Infrastructure/NFI (Source: Shelter Sector, UNHCR)	*	Health (Source: Health Sector, UNHCR, Protection Sector) *	
% of HHs received upgraded shelter kits	0	No. of health facilities	3
No. of HHs received tie-down kits	0	<ul> <li>No. of children benefitted from psycho-social activities</li> </ul>	TBC
No. of HHs received LPG assistance (Stove+Cylinder)	1,939	No. of outpatients for medical consultations	TBC
No. of HHs received solar lamp	0	from the existing total health facility	IBC
No. of street lights installed	276	■ No. of Community Health Workers (CHWs)	28
No. of functional street lights	174		
Bridge (including bamboo/culvert) construction (m.)	318	Education (Source: Education Sector, ADRA)	
Retaining wall construction (running m.)	570		
Footpath/Pathway construction (running m.)	12,537	<ul> <li>No. of learning facilities established</li> </ul>	46
Drainage construction (running m.)	4,407	% of children aged 3-5 enrolled in	22
Stair construction (running m.)	488	learning spaces	
WASH (Source: REACH-9)		% of children aged 6-14 enrolled in learning spaces	34
No. of water points	256	% of children aged 15-17 enrolled in learning spaces	1
No. of functional water points	194	No. of teachers' received foundational	72
No. of latrines	1,386	teaching and content	
No. of functional latrines (chambers)	1,106	Food Security (Source: WFP) *	
Nutrition (Source: Nutrition Sector, ADRA) *		<ul> <li>No. of HHs received general food distribution/e-vouchers</li> </ul>	3,712
No. of nutritional facilities	1		
<ul> <li>No. of children treated with severe acute malnutrition</li> </ul>	40		

# Site management service monitoring

Sector		Indicator	Sector standard	December, 2018 February, 201 achievement achievement	
	Site Management	Presence of camp manager/administrator	Yes/No	Yes	Yes
	Protection	% of persons benefitted from community based protection	100%	12%	12%
	Shelter	Usable area per person (sq.m)	20	93	94
-	WASH	No. of persons per water point	250	77	56
		No. of persons per latrine	20	19	10
	Health	No. of persons per health facility	6,000	4,781	4,756
	Education	% of children access to teaching & learning centre	100%	50%	48%
	Food Security	% of HHs received general food distribution/e-vouchers	100%	118%	118%



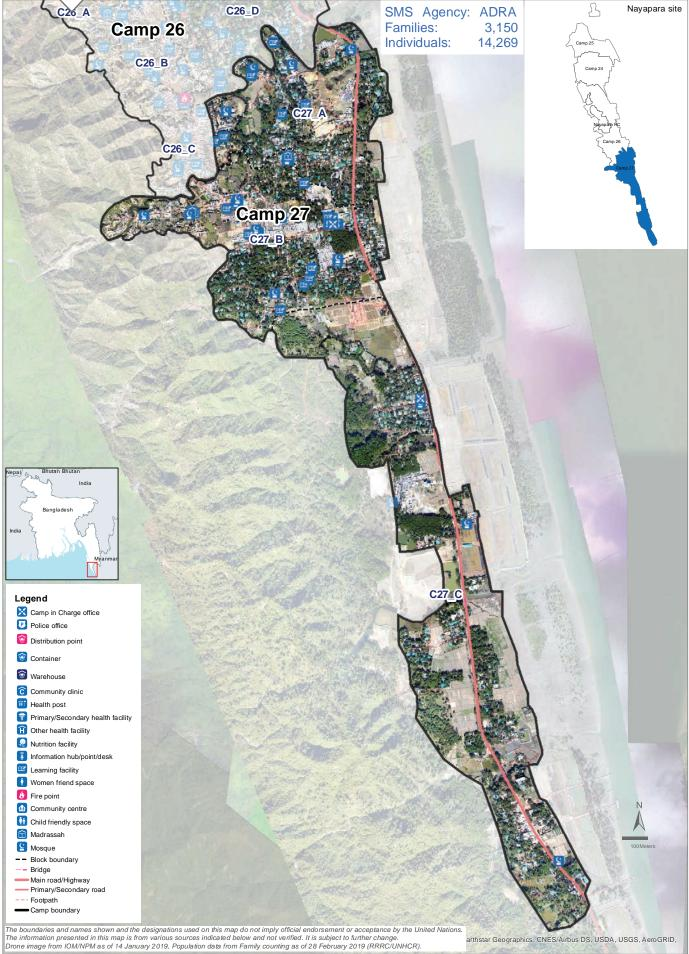
Less than 50%/minimum standard



50-80%/minimum standard



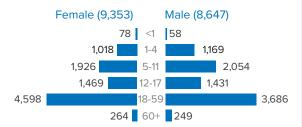




#### Monthly camp profile: Kutupalong RC

January-February 2019

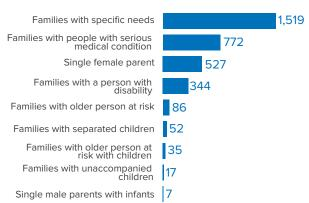
### Refugees (individuals) by age and gender breakdown (Source: RRRC/UNHCR)



### Trend of new arrivals (individuals) in 2019 (Source: RRRC/UNHCR)



#### Refugees (HHs) with specific needs (Source: RRRC/UNHCR)



#### **Camp in Charge RRRC** Md. Rezaul Karim camp2rrrc@gmail.com +880 18 1935 9953 **SMS** Agency **BRAC** Roberts Sila Muthini rs.muthini@brac.net +880 17 0127 0739 Camp area 381,340 sq.m Total households 3,548 Total individuals 18,000 Population density 18 (sq.m per person) 9.203 Children under 17 yrs. Elephant watch towers 0 44 Fire points Information points 3 Distribution centers (all type) Police posts 0 Refugees (individuals) relocated from the camp



# Site Management (SM) (Source: UNHCR/BRAC)

Camp coordination meeting	Monthly
Emergency response coordination meeting	Ad-hoc
Presence of service monitoring agency	Yes
Feedback / complaint mechanism functioning	Yes
Safety Unit Volunteer (SUVs) functioning	Yes
No. of partners reached by CCCM trainings	6
No. of refugees committees	0

# No. of partners' presence by sector (24) Protection (Source: Protection Sector, UNHCR)

(Source: Sector/Sub-sector 4Ws, BRAC)



No. of child friendly spaces	10
No. of counselling centres	1
No. of mental health service centres (MHSC)	0
No. of health facility with GBV CM/PSS	0
No. of integrated community centres	0
No. of children benefitting from PSS activities	0
No. of individuals benefitting from life skills and	0
resilience programming	
No. of safe space for women and girls (SSWG)	1
No. of women led community centre (WLCC)	0



#### Monthly camp profile: Kutupalong RC

January-February 2019

Shelter/Site Infrastructure/I	NFI *	Health (Source: Health Sector, UNHCR, Protection Sector, BRAC	;) <b>*</b>
% of HHs received upgraded shelter kits	0	No. of health facilities	2
No. of HHs received tie-down kits	0	<ul> <li>No. of children benefitted from psycho-social activities</li> </ul>	TBC
No. of HHs received LPG assistance (Stove+Cylin	nder) 4	<ul> <li>No. of outpatients for medical consultations</li> </ul>	ТВС
No. of HHs received solar lamp	0	from the existing total health facility	20
No. of street lights installed	163	<ul><li>No. of Community Health Workers (CHWs)</li></ul>	28
No. of functional street lights	150		
Bridge (including bamboo/culvert) construction (	m.) <b>679</b>	Education (Source: Education Sector, BRAC)	
Retaining wall construction (running m.)	1,181		
Footpath/Pathway construction (running m.)	793	<ul> <li>No. of learning facilities established</li> </ul>	23
Drainage construction (running m.)	2,031	% of children aged 3-5 enrolled in	7
Stair construction (running m.)	1,873	learning spaces	
WASH (Source: UNHCR)		% of children aged 6-14 enrolled in learning spaces	45
No. of water points	306	% of children aged 15-17 enrolled in learning spaces	10
No. of functional water points	222	<ul> <li>No. of teachers' received foundational</li> </ul>	140
No. of latrines	981	teaching and content	
No. of functional latrines (chambers)	953	Food Security *	
Nutrition (Source: Nutrition Sector, BRAC) *		<ul> <li>No. of HHs received general food distribution/e-vouchers</li> </ul>	2,500
No. of nutritional facilities	3		
No. of children treated with severe acute malnutrition	10		

## Site management service monitoring

Secto	r	Indicator	Sector standard	December, 2018 achievement	February, 2019 achievement
<b>AND</b>	Site Management	Presence of camp manager/administrator	Yes/No	Yes	Yes
	Protection	% of persons benefitted from community based protection	100%	100%	668%
	Shelter	Usable area per person (sq.m)	20	18	18
-	WASH	No. of persons per water point	250	59	59
		No. of persons per latrine	20	18	18
	Health	No. of persons per health facility	6,000	8,972	9,000
	Education	% of children access to teaching & learning centre	100%	61%	57%
	Food Security	% of HHs received general food distribution/e-vouchers	100%	71%	70%



Less than 50%/minimum standard

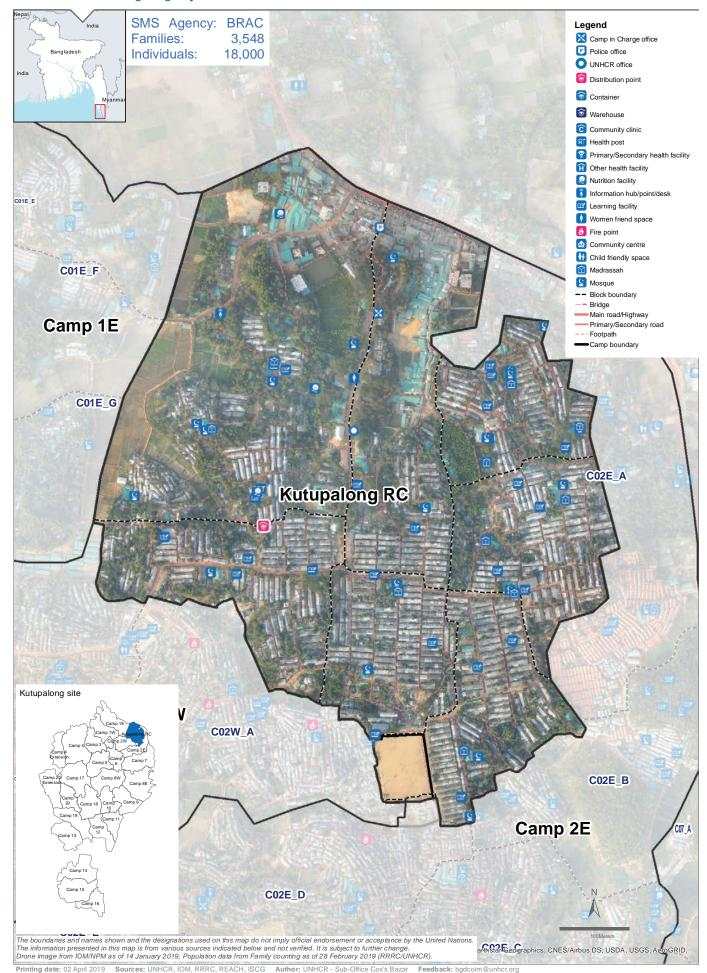


50-80%/minimum standard





as of 28 February 2019

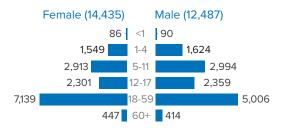


#### Monthly camp profile: Nayapara RC

Nayapara RC

January-February 2019

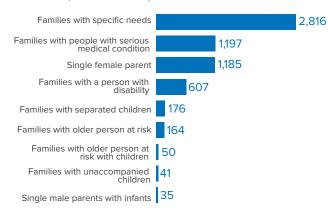
### Refugees (individuals) by age and gender breakdown (Source: RRRC/UNHCR)



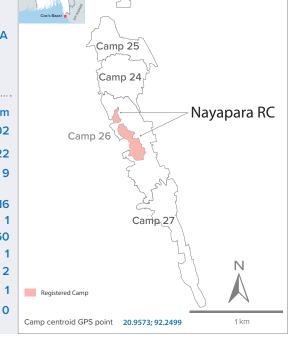
#### Trend of new arrivals (individuals) in 2019 (Source: RRRC/UNHCR)



## Refugees (HHs) with specific needs (Source: RRRC/UNHCR)







# Site Management (SM) (Source: UNHCR/ADRA)

Camp coordination meeting	Bi-weekly
Emergency response coordination meeting	Bi-weekly
Presence of service monitoring agency	Yes
Feedback / complaint mechanism functioning	Yes
Safety Unit Volunteer (SUVs) functioning	Yes
No. of partners reached by CCCM trainings	8
No. of refugees committees	2





No. of child friendly spaces	7
No. of counselling centres	2
No. of mental health service centres (MHSC)	1
No. of health facility with GBV CM/PSS	0
No. of integrated community centres	2
No. of children benefitting from PSS activities	0
No. of individuals benefitting from life skills and	0
resilience programming	
No. of safe space for women and girls (SSWG)	1
No. of women led community centre (WLCC)	1



#### Monthly camp profile: Nayapara RC

January-February 2019

Shelter/Site Infrastructure/NFI (Source: Shelter Sector, UNHCR)	*	Health (Source: Health Sector, UNHCR, Protection Sector, ADRA) *	
% of HHs received upgraded shelter kits	0	No. of health facilities	4
No. of HHs received tie-down kits	0	<ul> <li>No. of children benefitted from psycho-social activities</li> </ul>	C
No. of HHs received LPG assistance (Stove+Cylinder)	982	No. of outpatients for medical consultations  TB	C
No. of HHs received solar lamp	0	from the existing total health facility	
No. of street lights installed	178	No. of Community Health Workers (CHWs)	28
No. of functional street lights	TBC		
Bridge (including bamboo/culvert) construction (m.)	83	Education (Source: Education Sector)	
Retaining wall construction (running m.)	232		
Footpath/Pathway construction (running m.)	4,973	No. of learning facilities established	58
Drainage construction (running m.)	343	% of children aged 3-5 enrolled in	6
Stair construction (running m.)	10	learning spaces	
WASH (Source: UNHCR)		% of children aged 6-14 enrolled in learning spaces	32
No. of water points	110	% of children aged 15-17 enrolled in learning spaces	6
No. of functional water points	94	No. of teachers' received foundational	19
No. of latrines	252	teaching and content	
No. of functional latrines (chambers)	238		
		Food Security (Source: WFP) *	
Nutrition (Source: Nutrition Sector, ADRA) *		No. of HHs received  4,05	54
No. of nutritional facilities	2	general food distribution/e-vouchers	
No. of children treated with severe acute malnutrition	20		

# Site management service monitoring

Sector		Indicator	Sector standard	December, 2018 achievement	February, 2019 achievement
	Site Management	Presence of camp manager/administrator	Yes/No	Yes	Yes
	Protection	% of persons benefitted from community based protection	100%	152%	152%
	Shelter	Usable area per person (sq.m)	20	12	10
-	WASH	No. of persons per water point	250	220	245
		No. of persons per latrine	20	33	107
	Health	No. of persons per health facility	6,000	13,500	6,731
	Education	% of children access to teaching & learning centre	100%	42%	40%
	Food Security	% of HHs received general food distribution/e-vouchers	100%	71%	71%



Less than 50%/minimum standard



50-80%/minimum standard





Nayapara site SMS Agency: ADRA Families: 5,702 Individuals: 26,922 C26 H Camp 26 C26 G Legend X Camp in Charge office Police office UNHCR office istribution point **Container** Warehouse Community clinic Health post Primary/Secondary health facility (i) Other health facility Nutrition facility Information hub/point/desk Nayapara RC Learning facility Women friend space Fire point iii Child friendly space Madrassah Mosque - Block boundary - Bridge Main road/Highway
Primary/Secondary road Camp boundary The boundaries and names shown and the designations used on this map do not imply official endorsement or acceptance by the United Nations.

The information presented in this map is from various sources indicated below and not verified. It is subject to further change.

Drone image from IOM/NPM as of 14 January 2019, Population data from Family counting as of 28 February 2019 (RRRC/UNHCR).

Printing date: 02 April 2019 Sources: UNHCR, IOM, RRRC, REACH, ISCG Author: UNHCR - Sub-Office Cox's Bazar Feedback: bgdcoim@unhcr.org arthstar Geographics, CNES/Airbus DS, USDA, USGS, AeroGRID,