

Camp profile focused for the effective and efficient coordination at camp level; continuity of service monitoring as per the minimum or sectors' standard; care and maintenance of the service provisions; and immediate future planning for bridging the gaps.

In collaboration with









October 2019

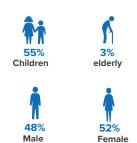
Index of camp profiles

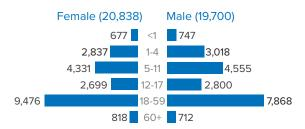
Camp name	SMS agency	Page no.
Camp 1E	■ BRAC	■ 1-3
Camp 1W	ACTED	4-6
Camp 2E	DRC	■ 7-9
Camp 2W	DRC	■ 10-12
Camp 3	ACTED	13-15
Camp 4	ACTED	16-18
Camp 4 Extension	ACTED	19-21
Camp 5	DRC	22-24
Camp 6	DRC	■ 25-27
Camp 7	■ BRAC	■ 28-30
Camp 17	ACTED	■ 31-33
Camp 21	■ BRAC	■ 34-36
Camp 26	■ BRAC	■ 37-39
Camp 27	■ BRAC	■ 40-42
Kutupalong RC	■ BRAC	43-45
Nayapara RC	■ BRAC	46-48



October 2019

Refugees (individuals) by age and qender breakdown (Source: RRRC/UNHCR)

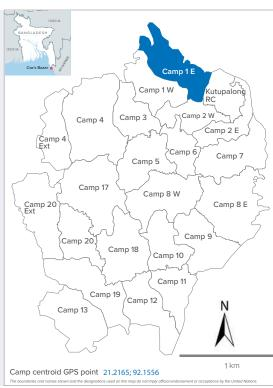




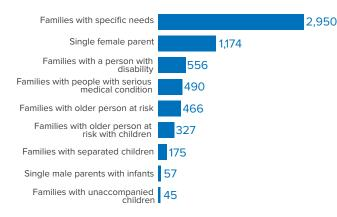
Mr. Md. AtiquI Islam camp1e@rrrc.gov.bd +880 18 4746 6801 **SMS** Agency **BRAC** Pankaj Kumar Paul pankaj.k@brac.net +880 18 4745 5817 Camp area 633,583 sq.m Total households 9,333 Total individuals 40,538 Population density 14 (sq.m per person) Children under 17 yrs. 20,240 2 Elephant watch towers Fire points 46 3 Information points 8 Distribution centers (all type) 0 Police posts Refugees (individuals) relocated from the camp

Camp in Charge

RRRC



Refugees (HHs) with specific needs (Source: RRRC/UNHCR)



Site Management (SM) (Source: UNHCR/BRAC)

Camp coordination meeting	Monthly
■ Emergency response coordination meeting	Weekly
Presence of service monitoring agency	Yes
■ Feedback / complaint mechanism functioning	Yes
Safety Unit Volunteer (SUVs) functioning	Yes
No. of partners reached by CCCM trainings	25
No. of refugees committees	4

No. of partners' presence by sector (26) Protection (Source: Protection Sector/BRAC)

Assessment

(Source: Sector/Sub-sector 4Ws, BRAC)				
	Site Management	BRAC		
**	Protection	IRC, BRAC, COAST, HI, MUKTI, TAI, World Concern, BITA, MoWCA, Plan Int.		
*1	GBV	COAST, MUKTI, TAI, HI, GK, MoWCA		
1	Child Protection	COAST, MUKTI, BRAC, HI, CODEC, RI, IRC		
	Shelter/NFIs	BRAC, BDRCS		
=	WASH	BRAC, ACF, TdH		
.	Nutrition	BRAC, ACF, TDH, GK		
*	Health	BRAC, PSTC, GK, Friendship, HI, ASEAB		
\square	Education	CODEC, MUKTI, YPSA, Plan Int., BRAC, DAM, ASEAB, COAST, RISDA, BASMA		
	CwC	BITA, BRAC		
a	Food Security	BRAC, WFP		
· P	Environment	IUCN, BRAC		

No. of child friendly spaces	13
No. of counselling centres	2
No. of mental health service centres (MHSC)	1
No. of health facility with GBV CM/PSS	0
No. of integrated community centres	1
No. of children benefitting from PSS activities	2,998
No. of individuals benefitting from life skills and	708
resilience programming	
No. of safe space for women and girls (SSWG)	3
No. of women led community centre (WLCC)	0

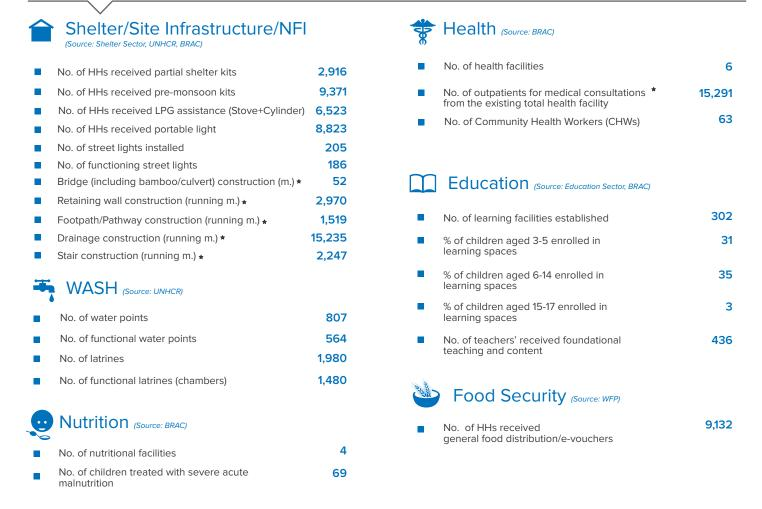
Camp Profile focused on the effective & efficient rolling out coordination and good governance at camp level, continuity and measuring of services & its minimum standard as being agreed by the respective sectors.

The data used in the camp profile have been extracted from secondary and tertiary sources such as ISCG/Sector/WGs,

HELVETAS/REACH, NPM/IOM



October 2019



Site management service monitoring

Sector	Indicator	Sector standard	August, 2019 achievement	October, 2019 achievement
Site Management	Presence of camp manager/administrator	Yes/No	Yes	Yes
Protection	% of persons reached by community-led messaging on key protection risks	100%	181%	201%
Shelter	Usable area per person (sq.m)	20	16	16
WASH	No. of persons per water point	250	50	50
	No. of persons per latrine	20	20	20
Health	No. of persons per health facility	6,000	6,756	6,756
Education	% of children access to teaching & learning centre	100%	67%	70%
Food Security	% of HHs received general food distribution/e-vouchers	100%	96%	98%



Less than 50%/minimum standard



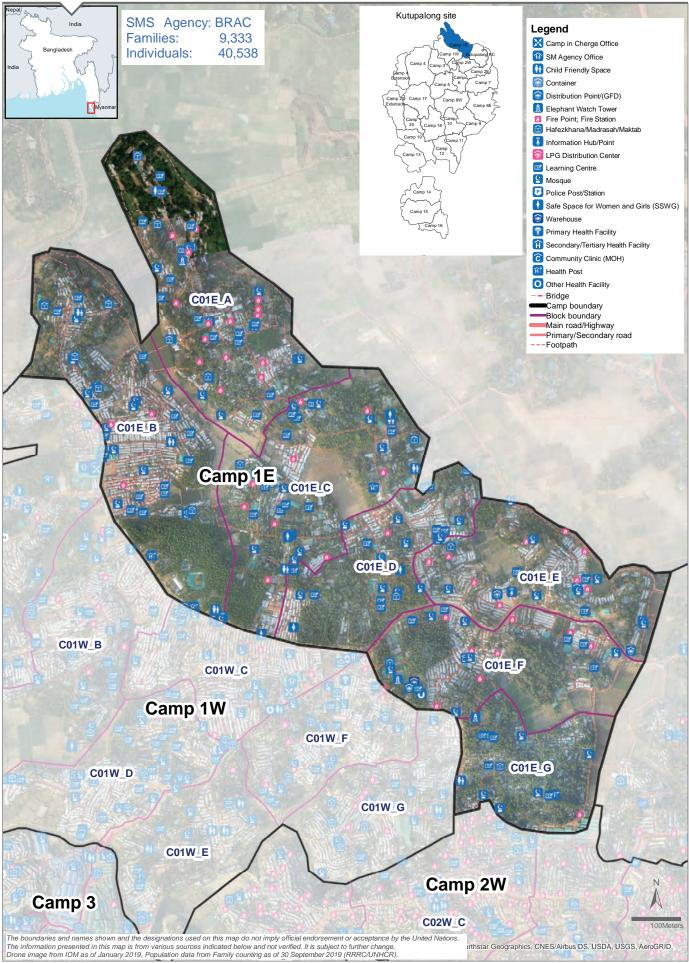
50-80%/minimum standard





ROHINGYA REFUGEE RESPONSE - BANGLADESH Reference map - Camp 1E

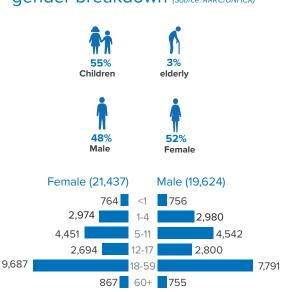
as of 31 October 2019



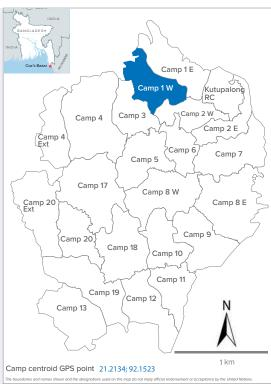
Printing date: 31 October 2019 Sources: UNHCR, IOM, RRRC, REACH, ISCG Author: UNHCR - Sub-Office Cox's Bazar Feedback: bgdcoim@unhcr.org

October 2019

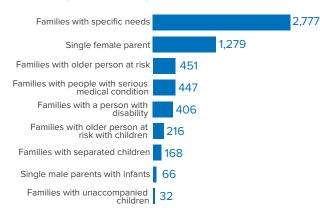
Refugees (individuals) by age and gender breakdown (Source: RRRC/UNHCR)



Camp in Charge RRRC Mr. Md. AtiquI Islam camp1e@rrrc.gov.bd +880 18 4746 6801 **SMS** Agency **ACTED** Madeline Green Armytage madeline.green-armytage@acted.org +880 18 3207 5570 534,394 sq.m Camp area Total households 9,477 Total individuals 41,061 Population density 10 (sq.m per person) 20,441 Children under 17 yrs. Elephant watch towers 10 Fire points 60 0 Information points Distribution centers (all type) 2 0 Police posts 62 Refugees (individuals) relocated from the camp



Refugees (HHs) with specific needs (Source: RRRC/UNHCR)



Site Management (SM) (SOUTCE: UNHCR/ACTED)

Camp coordination meeting	Monthly
Emergency response coordination meeting	Ad-hoc
Presence of service monitoring agency	Yes
Feedback / complaint mechanism functioning	Yes
Safety Unit Volunteer (SUVs) functioning	Yes
No. of partners reached by CCCM trainings	6
No. of refugees committees	4

No. of partners' presence by sector (44)

(Source: Sector/Sub-sector 4Ws, ACTED)

Environment

Assessment

Source	e. Sector/Sub-sector 4vvs, i	ACTED
A	Site Management	HELVETAS/ACTED
	Protection	MoWCA, TAI, CPI, CODEC, CDD, IRC, CCDB, HI
	GBV	RI, BRAC, MUKTI, DCA, MoWCA, RTMI, GUK, TAI
47	Child Protection	IRC, RI, COAST, DSS, MUKTI, BRAC
	Shelter/NFIs	BRAC, BDRCS
=	WASH	BRAC, COAST, SHED, CCDB, ACF
•	Nutrition	ACF, BRAC, TDH, World Concern Medair
***************************************	Health	RTMI, HI, HAEFA, OBAT, BRAC, MUKTI, MSF, GK, IRC
	Education	CODEC, MUKTI, COTE, Plan International, NRC, COAST, RISDA, ASEAB, HTN, BRAC
	CwC	BRAC, COAST, BITA
- Chief	Food Security	WFP, BRAC, World Vision

Protection (Source: Protection Sector, UNHCR/ACTED)

No. of child friendly spaces	17
No. of counselling centres	1
No. of mental health service centres (MHSC)	2
No. of health facility with GBV CM/PSS	4
No. of integrated community centres	1
No. of children benefitting from PSS activities	3,288
No. of individuals benefitting from life skills and resilience programming	1,255
No. of safe space for women and girls (SSWG)	1
No. of women led community centre (WLCC)	0

Camp Profile focused on the effective & efficient rolling out coordination and good governance at camp level, continuity and measuring of services & its minimum standard as being agreed by the respective sectors.

The data used in the camp profile have been extracted from secondary and tertiary sources such as ISCG/Sector/WGs,

UN Agencies, SMS Agencies and regular or periodic assessment and subject to change

COAST, SSG, Caritas, IUCN, CCDB HELVETAS/REACH, NPM/IOM



October 2019

	Shelter/Site Infrastructure/NFI (Source: Shelter Sector, UNHCR, ACTED)		Social State	Health (Source: ACTED)	
	No. of HHs received partial shelter kits	3,055	•	No. of health facilities	3
	No. of HHs received pre-monsoon kits	9,416	•	No. of outpatients for medical consultations * from the existing total health facility	4,457
	No. of HHs received LPG assistance (Stove+Cylinder)	6,637		No. of Community Health Workers (CHWs)	64
	No. of HHs received portable light	8,862		, , ,	
	No. of street lights installed	435			
	No. of functional street lights	317			
	Bridge (including bamboo/culvert) construction (m.) *	250	\bigcap	Education (Source: Education Sector, ACTED)	
	Retaining wall construction (running m.) ★	7,360			
	Footpath/Pathway construction (running m.) *	1,557		No. of learning facilities established	288
	Drainage construction (running m.) ★	14,914		% of children aged 3-5 enrolled in	18
	Stair construction (running m.) ★	4,399	_	learning spaces	
=	WASH (Source: UNHCR)		•	% of children aged 6-14 enrolled in learning spaces	29
•	No. of water points	703	•	% of children aged 15-17 enrolled in learning spaces	1
	No. of functional water points	492	•	No. of teachers' received foundational	414
	No. of latrines	1,496		teaching and content	
•	No. of functional latrines (chambers)	1,099		Food Security (Source: WFP)	
6	Nutrition (Source: Nutrition Sector, ACTED)		•	No. of HHs received general food distribution/e-vouchers	8,454
	No. of nutritional facilities	4			
•	No. of children treated with severe acute malnutrition	123			

Site management service monitoring

Secto	or	Indicator	Sector standard	August, 2019 achievement	October, 2019 achievement
	Site Management	Presence of camp manager/administrator	Yes/No	Yes	Yes
	Protection	% of persons reached by community-led messaging on key protection risks	100%	143%	162%
	Shelter	Usable area per person (sq.m)	20	13	13
-	WASH	No. of persons per water point	250	58	58
		No. of persons per latrine	20	27	27
***	Health	No. of persons per health facility	6,000	20,531	13,687
	Education	% of children access to teaching & learning centre	100%	41%	48%
	Food Security	% of HHs received general food distribution/e-vouchers	100%	80%	80%



Less than 50%/minimum standard

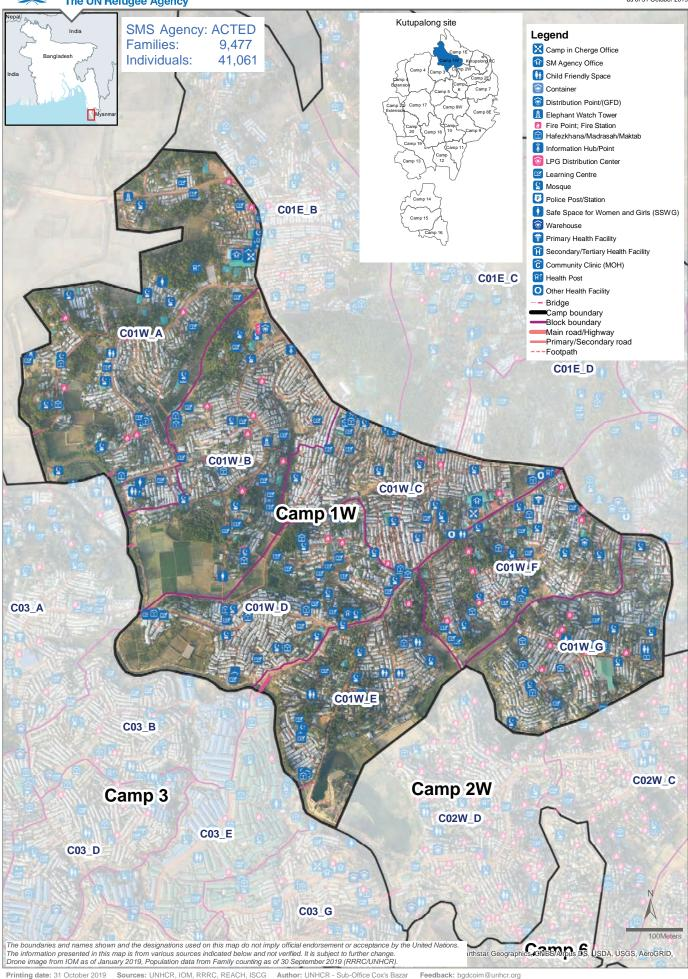


50-80%/minimum standard



ROHINGYA REFUGEE RESPONSE - BANGLADESH Reference map - Camp 1W

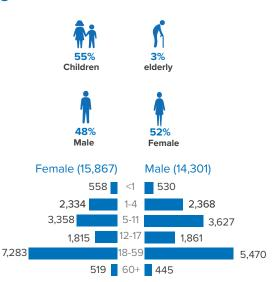
as of 31 October 2019



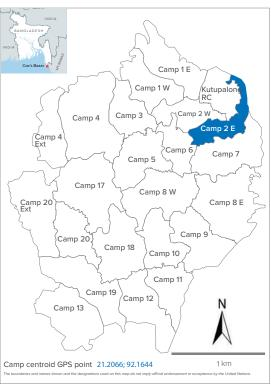


October 2019

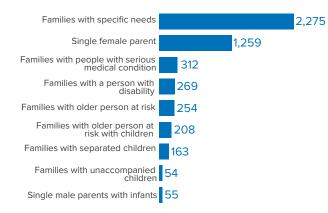
Refugees (individuals) by age and Camp in Charge gender breakdown (Source: RRRC/UNHCR)



Camp in Charge RR	KC
Md. Khalilur Rahman Khan	
camp2e@rrrc.gov.bd	
+880 18 1935 9953	
SMS Agency D	RC
Fazlur Rahman	
fazlur.rahman@drc.ngo	
+880 18 6871 0443	
Camp area 390,853 s	q.m
Total households 7,	299
Total individuals 30	,168
Population density	11
(sq.m per person)	
Children under 17 yrs. 15,	363
Elephant watch towers	0
Fire points	284
Information points	2
Distribution centers (all type)	2
Police posts	0
Refugees (individuals)	36
relocated from the camp	



Refugees (HHs) with specific needs (Source: RRRC/UNHCR)



Site Management (SM) (Source: UNHCR/DRC)

Camp coordination meeting	Bi-weekly
■ Emergency response coordination meeting	Bi-weekly
Presence of service monitoring agency	Yes
■ Feedback / complaint mechanism functioning	Yes
Safety Unit Volunteer (SUVs) functioning	Yes
No. of partners reached by CCCM trainings	17
No. of refugees committees	6

No. of partners' presence by sector (23) Protection (Source: Protection Sector, DRC)

(Source: Sector/Sub-sector 4Ws, DRC)				
Site Management	DRC (SMS)			
Protection	DRC, TAI, MUKTI, GUK, BRAC, MoWCA, Shushilan			
₩ GBV	BRAC, MUKTI, TAI, GUK			
Child Protection	CODEC, BRAC, MoWCA, BITA, Plan International			
Shelter/NFIs	DRC, BDRCS			
WASH	ACF			
Nutrition	SPARV, ACF			
# Health	MSF, GK, PHD			
Education Education	CODEC, NRC, MUKTI, BRAC, COAST			
T NA CWC	DRC, BRAC, PHD, GUK, MSF, TAI			
Food Security	BRAC, WFP			
Environment	IUCN			
Assessment	HELVETAS/REACH, NPM/IOM, ACF			

No. of child friendly spaces	3
No. of counselling centres	1
No. of mental health service centres (MHSC)	1
No. of health facility with GBV CM/PSS	0
No. of integrated community centres	1
No. of children benefitting from PSS activities	1,261
No. of individuals benefitting from life skills and	410
resilience programming	
No. of safe space for women and girls (SSWG)	1
No. of women led community centre (WLCC)	0

Camp Profile focused on the effective & efficient rolling out coordination and good governance at camp level, continuity and measuring of services & its minimum standard as being agreed by the respective sectors.

The data used in the camp profile have been extracted from secondary and tertiary sources such as ISCG/Sector/WGs,



October 2019

	Shelter/Site Infrastructure/NFI (Source: Shelter Sector, UNHCR, DRC)			Health (Source: DRC)	
	No. of HHs received partial shelter kits	574		No. of health facilities	1
	No. of HHs received pre-monsoon kit	10,011		No. of outpatients for medical consultations *	1,455
	No. of HHs received LPG assistance (Stove+Cylinder)	7,252		from the existing total health facility	
	No. of HHs received portable light	9,349		No. of Community Health Workers (CHWs)	51
	No. of street lights installed	74			
	No. of functional street lights	42			
	Bridge (including bamboo/culvert) construction (m.) *	15	M	Education (Source: Education Sector, DRC)	
	Retaining wall construction (running m.) ★	198			
	Footpath/Pathway construction (running m.) ★	1,621		No. of learning facilities established	104
	Drainage construction (running m.) ★	3,058		% of children aged 3-5 enrolled in	19
	Stair construction (running m.) ★	1,903		learning spaces	
-	WASH (Source: UNHCR)			% of children aged 6-14 enrolled in learning spaces	14
•	No. of water points	462	•	% of children aged 15-17 enrolled in learning spaces	0
	No. of functional water points	352		No. of teachers' received foundational teaching and content	131
	No. of latrines	889		teaching and content	
•	No. of functional latrines	788		Food Security (Source: WFP)	
6	Nutrition (Source: DRC)		•	No. of HHs received general food distribution/e-vouchers	5,508
	No. of nutritional facilities	5			
•	No. of children treated with severe acute malnutrition	209			

Site management service monitoring

Sector	•	Indicator	Sector standard	August, 2019 achievement	October, 2019 achievement
AND	Site Management	Presence of camp manager/administrator	Yes/No	Yes	Yes
	Protection	% of persons reached by community-led messaging on key protection risks	100%	71%	73%
	Shelter	Usable area per person (sq.m)	20	13	13
-	WASH	No. of persons per water point	250	65	65
		No. of persons per latrine	20	34	34
	Health	No. of persons per health facility	6,000	30,168	30,168
	Education	% of children access to teaching & learning centre	100%	31%	34%
	Food Security	% of HHs received general food distribution/e-vouchers	100%	85%	75%



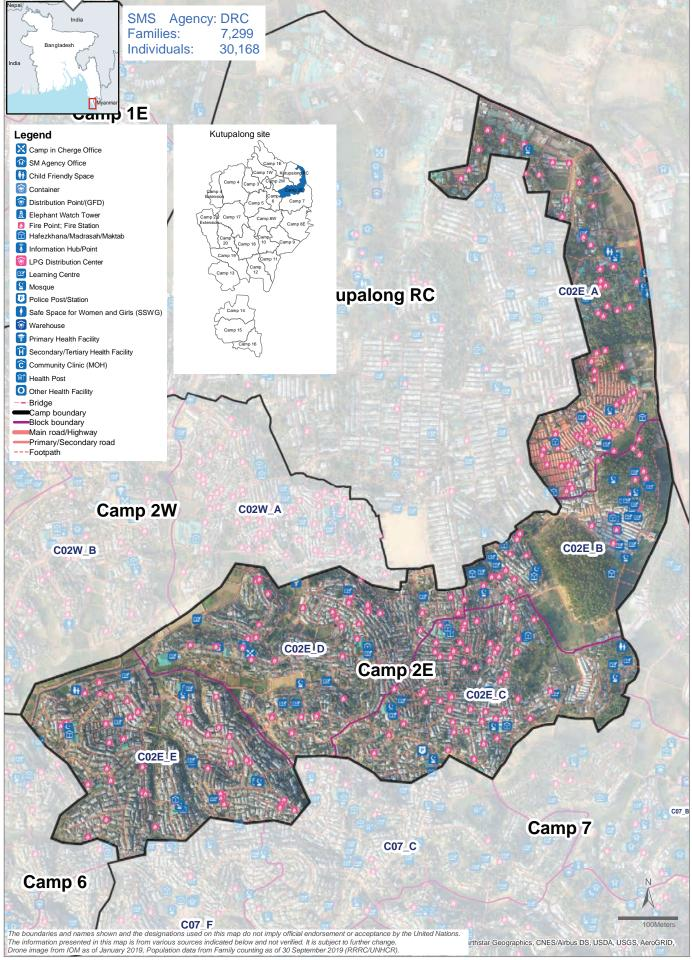
Less than 50%/minimum standard



50-80%/minimum standard



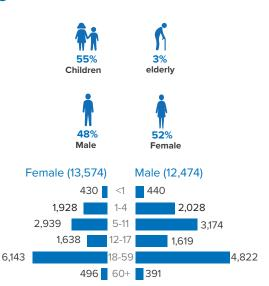




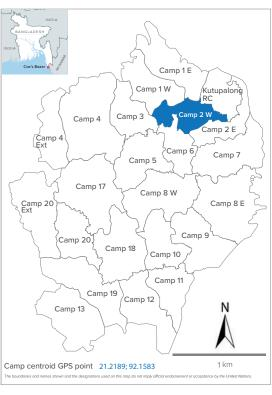
Printing date: 31 October 2019 Sources: UNHCR, IOM, RRRC, REACH, ISCG Author: UNHCR - Sub-Office Cox's Bazar Feedback: bgdcoim@unhcr.org

October 2019

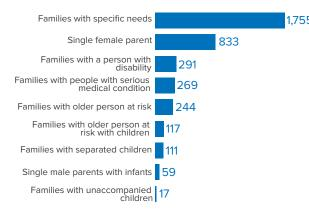
Refugees (individuals) by age and gender breakdown (Source: RRRC/UNHCR)



Camp in Charge	RRRC
Md. Khalilur Rahman Kh	nan
camp2w@rrrc.gov.bd	
+880 18 1935 9953	
SMS Agency	DRC
Md. Salahuddin	
md.salahuddin@drc.ng	0
+880 17 2215 2417	
Camp area 391	l,861 sq.m
Total households	5,979
Total individuals	26,048
Population density	10
(sq.m per person)	
Children under 17 yrs.	13,326
Elephant watch towers	0
Fire points	280
Information points	2
Distribution centers (al	I type) 7
Police posts	0
Refugees (individuals) relocated from the cam	223



Refugees (HHs) with specific needs (Source: RRRC/UNHCR)



Site Management (SM) (Source: UNHCR/DRC)

Camp coordination meeting	Fortnightly
Emergency response coordination meeting	N/A
Presence of service monitoring agency	Yes
Feedback / complaint mechanism functioning	Yes
Safety Unit Volunteer (SUVs) functioning	Yes
No. of partners reached by CCCM trainings	40
No. of refugees committees	5

No. of partners' presence by sector (25) Protection (Source: Protection Sector, DRC)



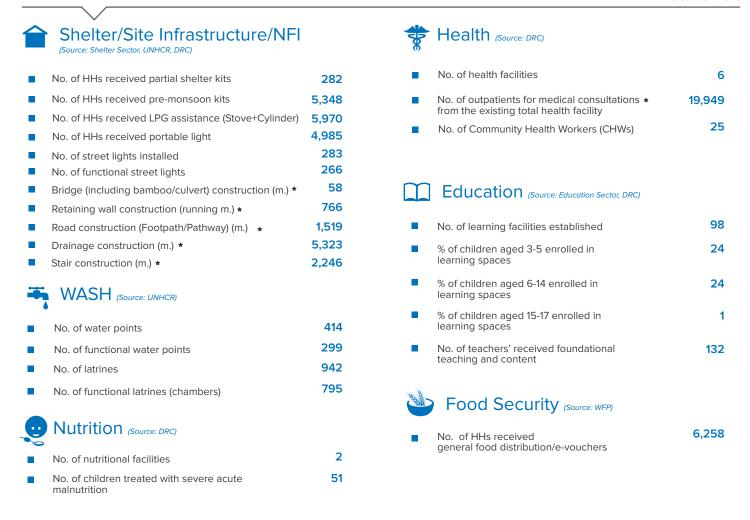
No. of child friendly spaces	4
No. of counselling centres	1
No. of mental health service centres (MHSC)	1
No. of health facility with GBV CM/PSS	1
No. of integrated community centres	2
No. of children benefitting from PSS activities	312
No. of individuals benefitting from life skills and	106
resilience programming	
No. of safe space for women and girls (SSWG)	1
No. of women led community centre (WLCC)	1

Camp Profile focused on the effective & efficient rolling out coordination and good governance at camp level, continuity and measuring of services & its minimum standard as being agreed by the respective sectors.

The data used in the camp profile have been extracted from secondary and tertiary sources such as ISCG/Sector/WGs,



October 2019



Site management service monitoring

Secto	or	Indicator	Sector standard	August,2019 achievement	October,2019 achievement
AND	Site Management	Presence of camp manager/administrator	Yes/No	Yes	Yes
	Protection	% of persons reached by community-led messaging on key protection risks	100%	147%	256%
	Shelter	Usable area per person (sq.m)	20	15	15
-	WASH	No. of persons per water point	250	63	63
		No. of persons per latrine	20	28	28
	Health	No. of persons per health facility	6,000	4,341	4,341
	Education	% of children access to teaching & learning centre	100%	46%	49%
	Food Security	% of HHs received general food distribution/e-vouchers	100%	96%	105%



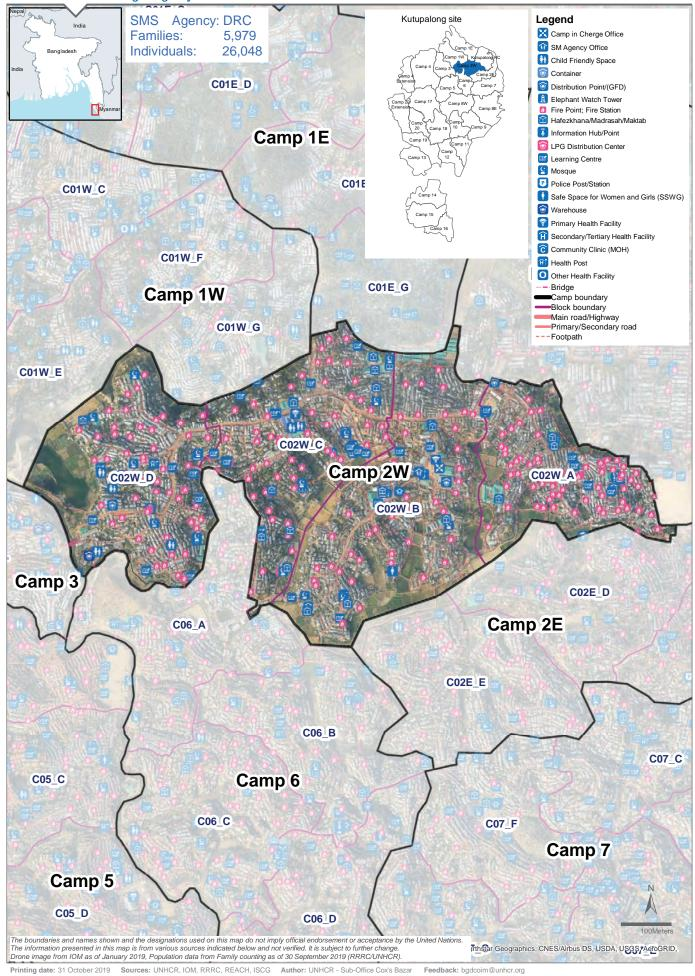




[★] Beneficiaries presented are estimated and may vary among camps due to change in zone system to camp boundaries during 2018. All infrastructure reported are cumulative from previous year and beneficiaries reached for services are from January-October, 2019 ■ Cumulative data as of October 2019 unless specified

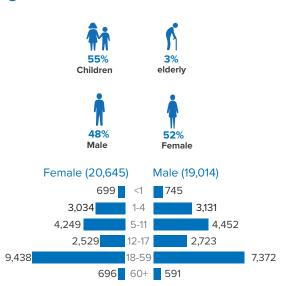


as of 31 October 2019

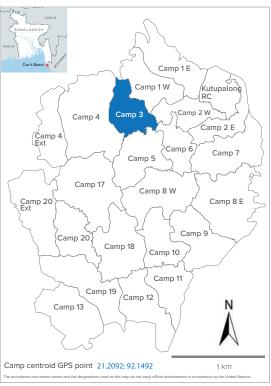


October 2019

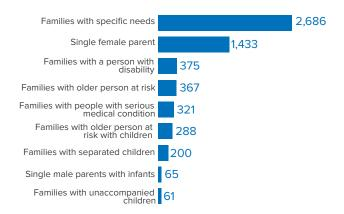
Refugees (individuals) by age and gender breakdown (Source: RRRC/UNHCR)



Camp in Charge RRRC Mr. Md. Mahfuzar Rahman camp3@rrrc.gov.bd +880 18 4746 6816 **SMS** Agency **ACTED** Rahul Doddi rahul.doddi@acted.org +880 18 5120 1369 453,561 sq.m Camp area Total households 9,200 Total individuals 39,659 Population density 9 (sq.m per person) 20,118 Children under 17 yrs. Elephant watch towers Fire points 58 Information points Distribution centers (all type) Police posts 1,013 Refugees (individuals) relocated from the camp



Refugees (HHs) with specific needs (Source: RRRC/UNHCR)



Site Management (SM) (Source: UNHCR/ACTED)

Camp coordination meeting	weekly
Emergency response coordination meeting	Bi-weekly
Presence of service monitoring agency	Yes
Feedback / complaint mechanism functioning	Yes
Safety Unit Volunteer (SUVs) functioning	Yes
No. of partners reached by CCCM trainings	5
No. of refugees committees	3

No. of partners' presence by sector (39) Protection (Source: Protection Sector, UNHCR/ACTED)

(Source:	Sector/Sub-sector 4WS, A	CTED)
	Site Management	HELVETAS/ACTED (SMS)
	Protection	BNWLA, BRAC, BLAST
*1	GBV	BNWLA, BRAC, RI, RTMI, MoWCA, BLAST
	Child Protection	RI, BRAC, HI, SCI, CBM/CDD, Plan International
	Shelter/NFIs	BRAC, BDRCS
=	WASH	OXFAM, ACF, BRAC, DPHE
©	Nutrition	SARPV, ACF, TDH, MEDAIR, BRAC
*	Health	ACTED, TMSS, PHD, HI, Friendship, MSF
	Education	CODEC, NRC, BRAC, Plan, MUKTI, DAM, AFF, RISDA, JCF
3	Food Security	SCI, World Vision, YPSA
	Environment	IUCN, CNRS
	Assessment	HELVETAS/REACH, NPM/IOM

	No. of child friendly spaces	30
	No. of counselling centres	3
	No. of mental health service centres (MHSC)	3
	No. of health facility with GBV CM/PSS	0
	No. of integrated community centres	1
	No. of children benefitting from PSS activities	1,264
_		
	No. of individuals benefitting from life skills and resilience programming	772
	3	772

Camp Profile focused on the effective & efficient rolling out coordination and good governance at camp level, continuity and measuring of services & its minimum standard as being agreed by the respective sectors.

The data used in the camp profile have been extracted from secondary and tertiary sources such as ISCG/Sector/WGs,



October 2019

	Shelter/Site Infrastructure/NFI (Source: Shelter Sector, UNHCR, ACTED)		De	Health (Source: ACTED)	
	No. of HHs received partial shelter kits	2,018		No. of health facilities	8
	No. of HHs received pre-monsoon kits	8,529	•	No. of outpatients for medical consultations * from the existing total health facility	7,105
	No. of HHs received LPG assistance (Stove+Cylinder)	5,889	_	No. of Community Health Workers (CHWs)	52
	No. of HHs received portable light	8,029	_	No. of Community Fledius Workers (Criws)	
	No. of street lights installed	405			
	No. of functional street lights	147			
	Bridge (including bamboo/culvert) construction (m.) *	361	\square	Education (Source: Education Sector, ACTED)	
	Retaining wall construction (running m.) ★	3,400			
	Footpath/Pathway construction (running m.) ★	918		No. of learning facilities established	343
	Drainage construction (running m.) ★	8,890		% of children aged 3-5 enrolled in	23
	Stair construction (running m.) ★	3,040		learning spaces	
-	WASH (Source: UNHCR)			% of children aged 6-14 enrolled in learning spaces % of children aged 15-17 enrolled in learning spaces	37 0
	No. of water points	779			
	No. of functional water points	587	•	No. of teachers' received foundational teaching and content	559
	No. of latrines	2,171			
•	No. of functional latrines (chambers)	1,645		Food Security (Source: WFP)	
9	Nutrition (Source: Nutrition Sector, ACTED)		•	No. of HHs received general food distribution/e-vouchers	7,908
	No. of nutritional facilities	6			
	No. of children treated with severe acute	1,710			

Site management service monitoring

Secto	or	Indicator	Sector standard	August, 2019 achievement	October, 2019 achievement
AND	Site Management	Presence of camp manager/administrator	Yes/No	Yes	Yes
	Protection	% of persons reached by community-led messaging on key protection risks	100%	37%	43%
	Shelter	Usable area per person (sq.m)	20	11	11
-	WASH	No. of persons per water point	250	51	51
		No. of persons per latrine	20	18	18
***************************************	Health	No. of persons per health facility	6,000	4,957	4,957
	Education	% of children access to teaching & learning centre	100%	42%	61%
	Food Security	% of HHs received general food distribution/e-vouchers	100%	87%	86%



malnutrition

Less than 50%/minimum standard

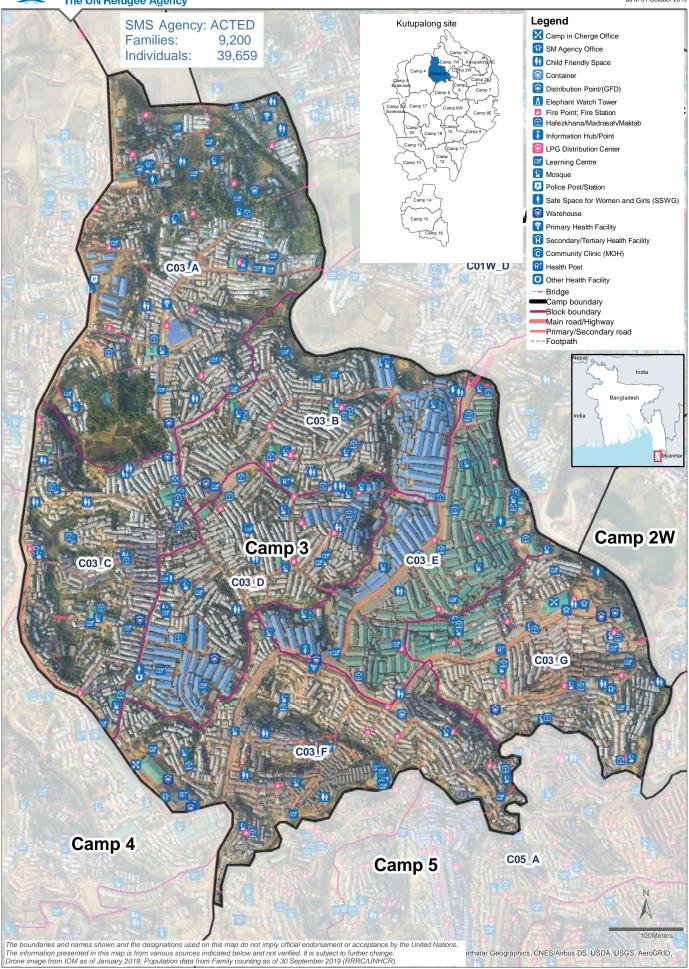


50-80%/minimum standard



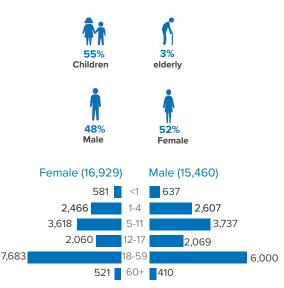


ROHINGYA REFUGEE RESPONSE - BANGLADESH Reference map - Camp 3



October 2019

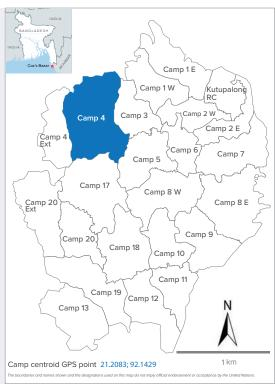
Refugees (individuals) by age and gender breakdown (Source: RRRC/UNHCR)



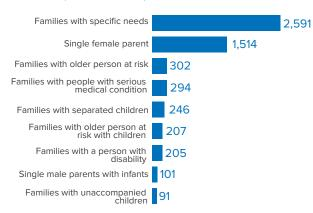
Mr. Md. Mahfuzar Rahman camp4@rrrc.gov.bd +880 18 4746 6816 **SMS** Agency **ACTED** Tasnimul Haque Shawon coxbazar.siteofficer-camp4@acted.org +880 18 5757 3969 1,155,140 sq.m Camp area Total households 7,947 Total individuals 32,389 Population density 27 (sq.m per person) Children under 17 yrs. 16,557 Elephant watch towers 60 Fire points 4 Information points 8 Distribution centers (all type) 0 Police posts 92 Refugees (individuals) relocated from the camp

Camp in Charge

RRRC



Refugees (HHs) with specific needs (Source: RRRC/UNHCR)



Site Management (SM) (Source: UNHCR/ACTED)

Camp coordination meeting	Bi-weekly
Emergency response coordination meeting	Bi-weekly
Presence of service monitoring agency	Yes
Feedback / complaint mechanism functioning	Yes
Safety Unit Volunteer (SUVs) functioning	Yes
No. of partners reached by CCCM trainings	4
No. of refugees committees	3

No. of partners' presence by sector (44) Protection (Source: Protection Sector, UNHCR/ACTED)

Assessment

(Source: Sector/Sub-sector 4Ws, ACTED)			
1	Site Management	HELVETAS/ACTED (SMS)	
4	Protection	BNWLA, BRAC, RTMI, DCA, OXFAM, MUKTI, GUK, MoWCA, BLAST	
*/	GBV	BNWLA, BRAC, RTMI, OXFAM, DCA, MoWCA	
\	Child Protection	CODEC, MUKTI, HI, SCI, CDD, TDH, CARITAS	
	Shelter/NFIs	CARITAS, BDRCS, AFF	
=	WASH	OXFAM, ACF, BRAC, DPHE, CARITAS, APCD, UTSA	
6	Nutrition	SARPV, SCI, World Vision, TDH, BRAC, ACF	
De	Health	RTMI, HI, PHD, GK, SCI, OBAT, HOPE, QRCS	
	Education	CODEC, NRC, YPSA, PLAN, MUKTI, DAM, AFF, UTSA, PRANTIC	
	∱ CwC	ACF, BRAC, RTMI, BBCMA, ARC, COAST	
W	Food Security	SCI, WVI, YPSA, Shushilon	
	Environment	CNRS, IUCN, MUKTI, ARANNAK, BRAC,	

CARITAS

HELVETAS/REACH, NPM/IOM

No. of child friendly spaces	24
No. of counselling centres	1
No. of mental health service centres (MHSC)	1
No. of health facility with GBV CM/PSS	4
No. of integrated community centres	7
No. of children benefitting from PSS activities	10,913
No. of individuals benefitting from life skills and	3,124
resilience programming	
No. of safe space for women and girls (SSWG)	6
No. of women led community centre (WLCC)	1

Camp Profile focused on the effective & efficient rolling out coordination and good governance at camp level, continuity and measuring of services & its minimum standard as being agreed by the respective sectors.

The data used in the camp profile have been extracted from secondary and tertiary sources such as ISCG/Sector/WGs,



October 2019

	Shelter/Site Infrastructure/NFI (Source: Shelter Sector, UNHCR, ACTED)		loc	Health (Source: ACTED)	
	No. of HHs received partial shelter kits	1,235	•	No. of health facilities	7
	No. of HHs received pre-monsoon kits	7,643	•	No. of outpatients for medical consultations * from the existing total health facility	7,553
	No. of HHs received LPG assistance (Stove+Cylinder)	6,214		No. of Community Health Workers (CHWs)	82
	No. of HHs received portable light	7,002		, , ,	
	No. of street lights installed	259			
	No. of functional street lights	130			
	Bridge (including bamboo/culvert) construction (m.) $ \star $	568	\square	Education (Source: Education Sector, ACTED)	
	Retaining wall construction (running m.) ★	45,872			
	Footpath/Pathway construction (running m.) ★	9,505	•	No. of learning facilities established	317
	Drainage construction (running m.) ★	35,454		% of children aged 3-5 enrolled in	27
	Stair construction (running m.) *	10,864		learning spaces	
			•	% of children aged 6-14 enrolled in learning spaces	49
-	WASH (Source: UNHCR)		•	% of children aged 15-17 enrolled in learning spaces	9
	No. of water points	919	•	No. of teachers' received foundational teaching and content	307
	No. of functional water points	677			
	No. of latrines	2,447		Food Security (Source: WFP)	
	No. of functional latrines (chambers)	1,991		1 Ood Security (Source, WFF)	
	Nutrition (Source: Nutrition Sector, ACTED)		•	No. of HHs received general food distribution/e-vouchers	6,950
	No. of nutritional facilities	4			
	No. of children treated with severe acute	226			

Site management service monitoring

malnutrition

Sector	r	Indicator	Sector standard	August, 2019 achievement	October, 2019 achievement
A	Site Management	Presence of camp manager/administrator	Yes/No	Yes	Yes
	Protection	% of persons reached by community-led messaging on key protection risks	100%	24%	29%
	Shelter	Usable area per person (sq.m)	20	36	36
-	WASH	No. of persons per water point	250	35	35
		No. of persons per latrine	20	13	13
	Health	No. of persons per health facility	6,000	4,049	4,627
	Education	% of children access to teaching & learning centre	100%	72%	85%
	Food Security	% of HHs received general food distribution/e-vouchers	100%	88%	87%



Less than 50%/minimum standard



50-80%/minimum standard





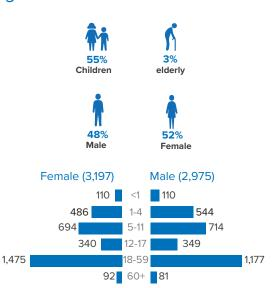
SMS Agency: ACTED Kutupalong site Families: 7,947 Individuals: 32,389 Legend C04 A X Camp in Cherge Office M Agency Office C04X A M Child Friendly Space Container C04 B Distribution Point/(GFD) Elephant Watch Tower Fire Point; Fire Station
 Hafezkhana/Madrasah/Maktab C04X B Information Hub/Point LPG Distribution Center Camp 4 Learning Centre Mosque Police Post/Station Safe Space for Women and Girls (SSWG) Warehouse
Primary Health Facility C03_C C04 C Recondary/Tertiary Health Facility Community Clinic (MOH) Health Post C04 D Other Health Facility Bridge Camp boundary Block boundary Main road/Highway Primary/Secondary road Footpath C04X_C C04_E C04X_D **Camp 4 Extension** C04_F C04 G C05_B C04X_I Camp 5 C04X_H Camp 17 C17_A C05_E The boundaries and names shown and the designations used on this map do not imply official endorsement or acceptance by the United Nations. The information presented in this map is from various sources indicated below and not verified. It is subject to further change. Drone image from IOM as of January 2019, Population data from Family counting as of 30 September 2019 (RRRC/UNHCR). aphics, CNES/Airbus DS, USDA, USGS, AeroGRID



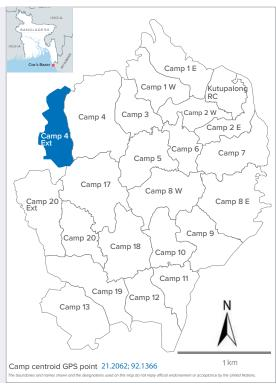
Camp profile: Camp 4 Extension

October 2019

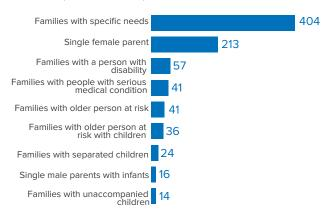
Refugees (individuals) by age and gender breakdown (Source: RRRC/UNHCR)



Camp in Charge RRRC Mr. Md. Mahfuzar Rahman camp4@rrrc.gov.bd +880 18 4746 6816 **SMS** Agency **ACTED Zachary Oser** zachary.oser@acted.org +880 18 8917 0194 497,476 sq.m Camp area Total households 1,492 Total individuals 6,172 Population density 80 (sq.m per person) Children under 17 yrs. 3,127 Elephant watch towers 9 Fire points 60 Information points 1 2 Distribution centers (all type) 0 Police posts 0 Refugees (individuals) relocated from the camp



Refugees (HHs) with specific needs (Source: RRRC/UNHCR)



Site Management (SM) (Source: UNHCR/ACTED)

Camp coordination meeting	Monthly
Emergency response coordination meeting	Ad-hoc
Presence of service monitoring agency	Yes
Feedback / complaint mechanism functioning	Yes
Safety Unit Volunteer (SUVs) functioning	Yes
No. of partners reached by CCCM trainings	4
No. of refugees committees	3

No. of partners' presence by sector (22) Protection (Source: Protection Sector, UNHCR/ACTED)

(Source: Sector/Sub-sector 4Ws_ACTED)

(Source: Sector/Sub Se	ctor 4W3, ACTED)	
Site Mana	gement HELVETA	AS/ACTED (SMS)
Protection	BRAC, C	ARITAS, Action Aid
Child Prote	ection CODEC,	CARITAS, BRAC, World Vision
₩ GBV	BRAC	
Shelter/NF	BRAC, C	ARITAS, BDRCS
₩ASH	BRAC, D	PHE, IFRC
Nutrition	ACF	
# Health	GK, MSF	, RTMI
Education Education	BRAC	
Thit CWC	BRAC	
Food Secu	urity WFP, Wo	orld Vision
Environme	ent IUCN, B SSG, CN	RAC, BAT, Arrannayak. BTRAC, IRS
Assessme	nt HELVETA	AS/REACH, NPM/IOM



No. of child friendly spaces	3
No. of counselling centres	2
No. of mental health service centres (MHSC)	1
No. of health facility with GBV CM/PSS	2
No. of integrated community centres	1
No. of children benefitting from PSS activities	220
 No. of individuals benefitting from life skills and 	445
resilience programming	
No. of safe space for women and girls (SSWG)	1
No. of women led community centre (WLCC)	1

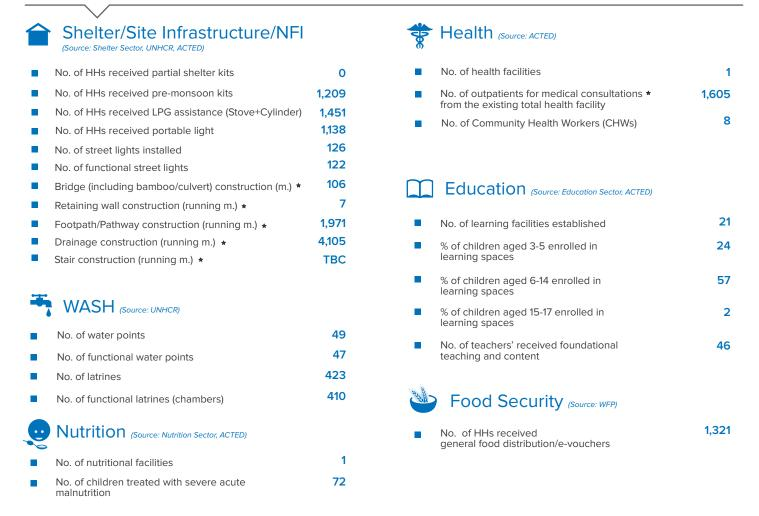
Camp Profile focused on the effective & efficient rolling out coordination and good governance at camp level, continuity and measuring of services & its minimum standard as being agreed by the respective sectors.

The data used in the camp profile have been extracted from secondary and tertiary sources such as ISCG/Sector/WGs,



Camp profile: Camp 4 Extension

October 2019



Site management service monitoring

Secto	r	Indicator	Sector standard	August, 2019 achievement	October, 2019 achievement
	Site Management	Presence of camp manager/administrator	Yes/No	Yes	Yes
	Protection	% of persons reached by community-led messaging on key protection risks	100%	19%	19%
	Shelter	Usable area per person (sq.m)	20	80	80
-	WASH	No. of persons per water point	250	126	126
		No. of persons per latrine	20	17	17
	Health	No. of persons per health facility	6,000	6,172	6,172
	Education	% of children access to teaching & learning centre	100%	73%	83%
	Food Security	% of HHs received general food distribution/e-vouchers	100%	88%	89%



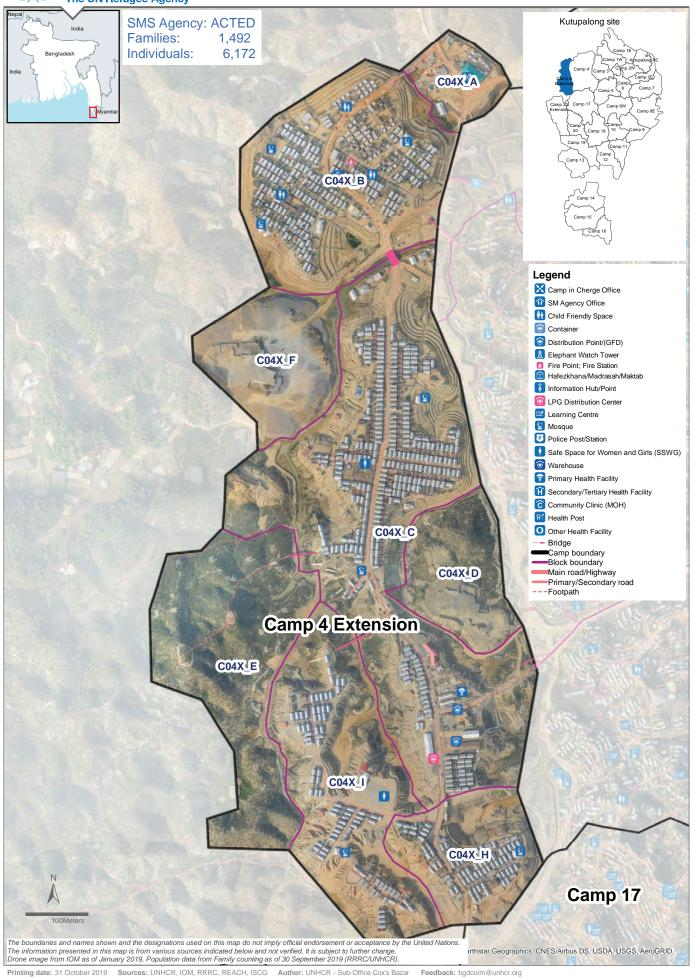
Less than 50%/minimum standard



50-80%/minimum standard



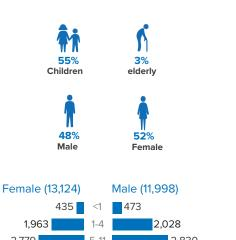




P-21

October 2019

Refugees (individuals) by age and gender breakdown (Source: RRRC/UNHCR)



1,622

4,623

1,965

Abu Saleh Md. Obaidullah obaidollah@gmail.com; camp5@rrrc.gov.bd +880 17 3129 1855/18 4746 6805 **SMS** Agency DRC Hasan Kamrul hasan.kamrul@drc.ngo +880 17 2054 1770 Camp area 615,297 sq.m Total households 6,048 Total individuals 25,122 Population density 14 (sq.m per person) 12,761 Children under 17 yrs. Elephant watch towers 0 219 Fire points 2 Information points Distribution centers (all type) Police posts 76 Refugees (individuals) relocated from the camp

Camp in Charge

RRRC



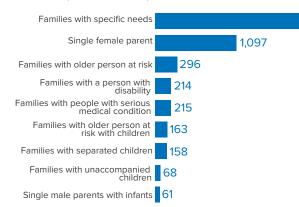
Refugees (HHs) with specific needs (Source: RRRC/UNHCR)

18-59

465 60+ 422

1,539

5.943



Site Management (SM) (Source: UNHCR/DRC)

Camp coordination meeting	Monthly
Emergency response coordination meeting	Ad-hoc
Presence of service monitoring agency	Yes
Feedback / complaint mechanism functioning	Yes
Safety Unit Volunteer (SUVs) functioning	Yes
No. of partners reached by CCCM trainings	12
No. of refugees committees	30

No. of partners' presence by sector (41)

Assessment

(Source: Sector/Sub-sector 4Ws, DRC)			
A	Site Management	DRC	
	Protection	DRC, HI, TAI, BRAC, IRC	
*	GBV	BRAC, TAI, IRC	
S ^{††}	Child Protection	TDH, BRAC, SMKK	
	Shelter/NFIs	DRC, BDRCS, AFAD, KSR, SPACE, Al-Manahil, HYSAWA	
7	WASH	Dhaka Ahsania Mission ,ACF, NGO Forum, HYSAWA, SPACE, DPHE	
6	Nutrition	Concern Worldwide, ACF, World Vision Bangladesh	
***************************************	Health	FH/MTI, MoWCA, MSF, RTMI, SMKK, Friendship, Turkish Red Crescent, HI, BRAC	
	Education	CODEC, MUKTI ,Friendship, JCF, Risda Bangladesh, Prantic, Dhaka Ahsania Mission, Shushilan, DIYANAT	
1 PH	CwC	BRAC, TAI, DRC	
	Food Security	YPSA, SCI, WFP	
.0	Environment	IUCN, CNRS	

Protection (Source: Protection Sector, UNHCR/DRC)

No. of child friendly spaces	14
No. of counselling centres	5
No. of mental health service centres (MHSC)	3
No. of health facility with GBV CM/PSS	2
No. of integrated community centres	6
No. of children benefitting from PSS activities	824
No. of individuals benefitting from life skills and	206
resilience programming	
No. of safe space for women and girls (SSWG)	4
No. of women led community centre (WLCC)	0

Camp Profile focused on the effective & efficient rolling out coordination and good governance at camp level, continuity and measuring of services & its minimum standard as being agreed by the respective sectors.

The data used in the camp profile have been extracted from secondary and tertiary sources such as ISCG/Sector/WGs,

HELVETAS/REACH, NPM/IOM



October 2019

	~			
	Shelter/Site Infrastructure/NFI (Source: Shelter Sector, UNHCR, DRC)		Health (Source: DRC, ISCG 4W)	
	No. of HHs received partial shelter kits	833	No. of health facilities	10
	No. of HHs received pre-monsoon kits	6,913	■ No. of outpatients for medical consultations ★	7,162
	No. of HHs received LPG assistance (Stove+Cylinder)	4,961	from the existing total health facility	57
	No. of HHs received portable light	6,508	No. of Community Health Workers (CHWs)	57
	No. of street lights installed	369		
	No. of functional street lights	342		
	Bridge (including bamboo/culvert) construction (m.) *	758	Education (Source: Education Sector, DRC)	
	Retaining wall construction (running m.) ★	566		
	Footpath/Pathway construction (running m.) *	4,109	 No. of learning facilities established 	114
	Drainage construction (running m.) *	4,425	% of children aged 3-5 enrolled in	15
	Stair construction (running m.) *	2,932	learning spaces	
=	WASH (Source: UNHCR)		% of children aged 6-14 enrolled in learning spaces	46
•	No. of water points	669	% of children aged 15-17 enrolled in learning spaces	1
	No. of functional water points	451	No. of teachers' received foundational	179
	No. of latrines	1,869	teaching and content	
•	No. of functional latrines (chambers)	1,444	Food Security (Source: WFP)	
6	Nutrition (Source: Nutrition Sector)		 No. of HHs received general food distribution/e-vouchers 	5,342
	No. of nutritional facilities	3		
	No. of children treated with severe acute malnutrition	127		

Site management service monitoring

Sector		Indicator	Sector standard	August, 2019 achievement	October, 2019 achievement
AND	Site Management	Presence of camp manager/administrator	Yes/No	Yes	Yes
	Protection	% of persons reached by community-led messaging on key protection risks	100%	183%	216%
	Shelter	Usable area per person (sq.m)	20	24	24
-	WASH	No. of persons per water point	250	38	38
		No. of persons per latrine	20	13	13
	Health	No. of persons per health facility	6,000	2,512	2,512
	Education	% of children access to teaching & learning centre	100%	58%	61%
	Food Security	% of HHs received general food distribution/e-vouchers	100%	89%	88%



Less than 50%/minimum standard

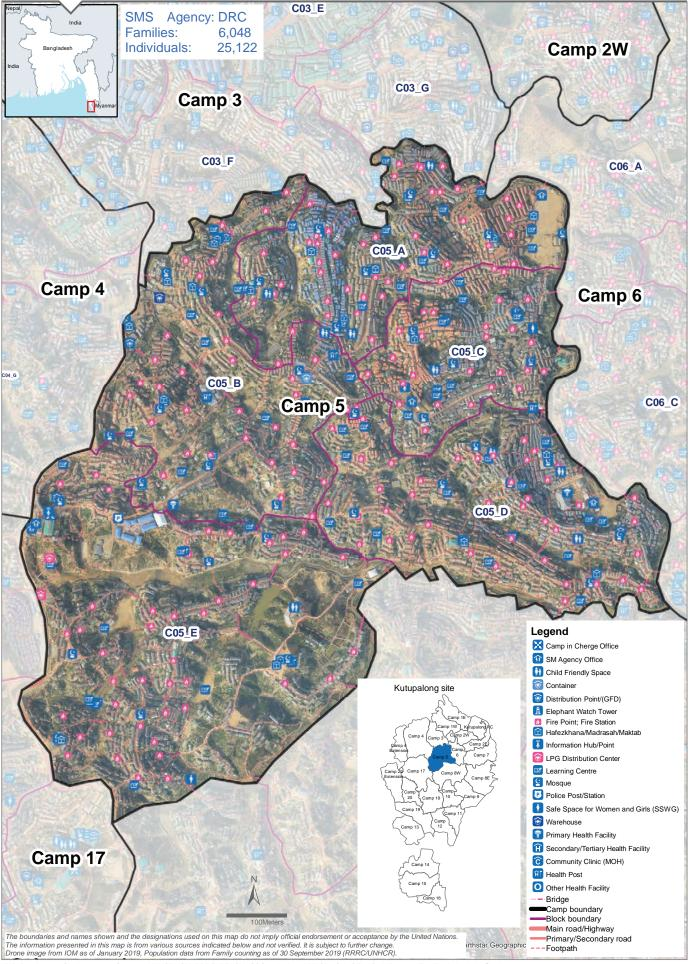


50-80%/minimum standard







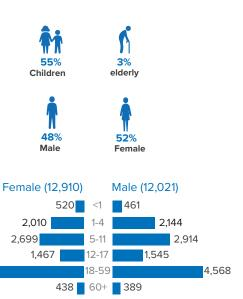


Printing date: 31 October 2019 Sources: UNHCR, IOM, RRRC, REACH, ISCG Author: UNHCR - Sub-Office Cox's Bazar

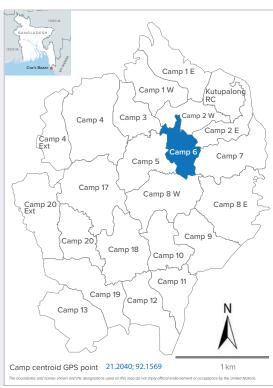


October 2019

Refugees (individuals) by age and Camp in Charge gender breakdown (Source: RRRC/UNHCR)

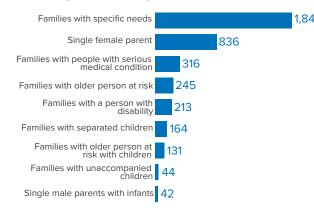


Camp in Charge RR	RC
Md. Khalilur Rahman Khan	
camp6@rrrc.gov.bd	
+880 18 1935 9953	
SMS Agency D	RC
SM Niaz Aman	
niaz.aman@drc.ngo	
+880 17 2268 6168	
Camp area 361,088 s	q.m
Total households 5,8	304
Total individuals 24,	931
Population density (sq.m per person)	8
· · · · /	779
Elephant watch towers	0
Fire points	202
Information points	1
Distribution centers (all type)	0
Police posts	0
Refugees (individuals)	29
relocated from the camp	



Refugees (HHs) with specific needs (Source: RRRC/UNHCR)

5,776



Site Management (SM) (Source: UNHCR/DRC)

Camp coordination meeting	Monthly
■ Emergency response coordination meeting	Monthly
Presence of service monitoring agency	Yes
■ Feedback / complaint mechanism functioning	Yes
Safety Unit Volunteer (SUVs) functioning	Yes
No. of partners reached by CCCM trainings	11
No. of refugees committees	3

No. of partners' presence by sector (41) Protection (Source: Protection Sector, UNHCR/DRC)

Assessment

(Source: Sector/Sub-sector 4Ws, DRC)				
	Site Management Protection	DRC (SMS) BNWLA, BRAC, DRC, IRC, Handicap Int		
*	GBV	BNWLA, BRAC, RTCC/MOWCA, DRC		
S	Child Protection	DRC, PlanInt, CODEC, DSS		
	Shelter/NFIs	DRC, BDRCS, SSRS, VOSD		
=	WASH	NGOF, ACF, Friendship, BRAC, PCCR		
.	Nutrition	ACF, SARPV, World Concern Medair, World Vision		
***	Health	FH/MTI, GK, RTMI, Friendship, MSF, Help the needy, IRC, IPAS		
	Education	BRAC, CODEC, PlanInt, MUKTI, JCF, RISDA, C2C		
1 M	CwC	DRC		
3	Food Security	WFP, BRAC		
· A	Environment	IUCN, CNRS		

No. of child friendly spaces	3
No. of counselling centres	0
No. of mental health service centres (MHSC)	1
No. of health facility with GBV CM/PSS	0
No. of integrated community centres	0
No. of children benefitting from PSS activities	1,037
No. of individuals benefitting from life skills and	657
resilience programming	
No. of safe space for women and girls (SSWG)	1
No. of women led community centre (WLCC)	0

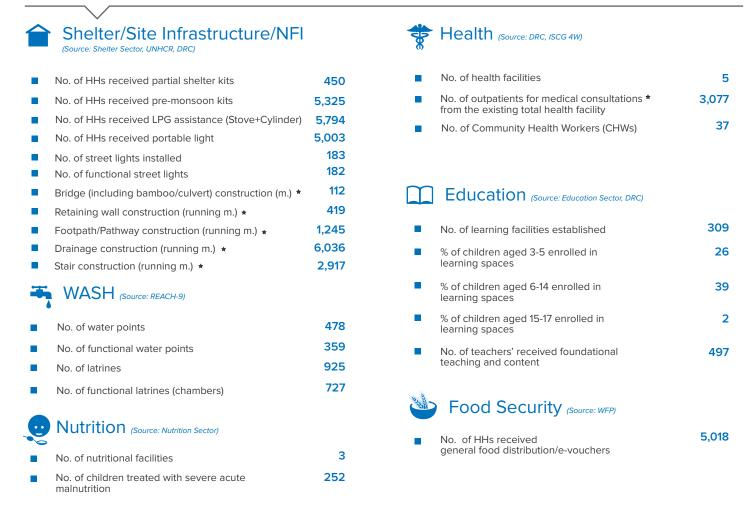
Camp Profile focused on the effective & efficient rolling out coordination and good governance at camp level, continuity and measuring of services & its minimum standard as being agreed by the respective sectors.

The data used in the camp profile have been extracted from secondary and tertiary sources such as ISCG/Sector/WGs,

HELVETAS/REACH, NPM/IOM



October 2019



Site management service monitoring

Sector	Indic	ator	Sector standard	3,		
Site Ma	anagement Prese	ence of camp manager/administrator	Yes/No	Yes	Yes	
Protect		persons reached by community-led aging on key protection risks	100%	2%	2%	
Shelter	r Usabl	le area per person (sq.m)	20	14	14	
WASH	No. o	f persons per water point	250	52	52	
	No. o	f persons per latrine	20	27	27	
Health	No. o	f persons per health facility	6,000	4,986	4,986	
Educat		children access to teaching & ing centre	100%	52%	67%	
Food S	•	HHs received general food oution/e-vouchers	100%	94%	86%	



Less than 50%/minimum standard

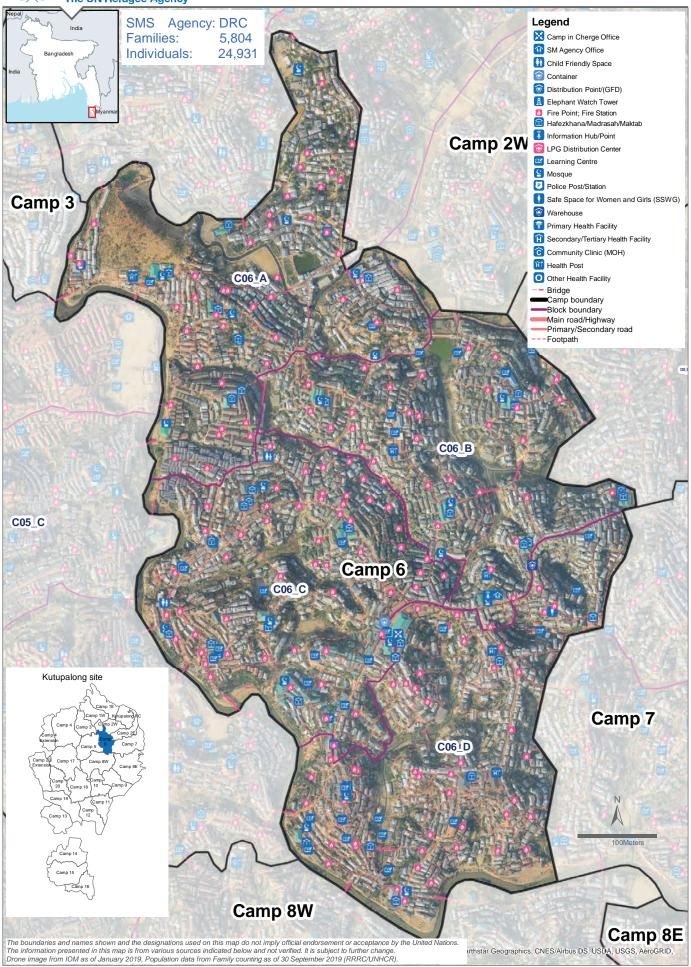


50-80%/minimum standard





Reference map - Camp 6



Printing date: 31 October 2019 Sources: UNHCR, IOM, RRRC, REACH, ISCG Author: UNHCR - Sub-Office Cox's Bazar Feedback: bgdcoim@unhcr.org



Camp 5

Camp 18

Camp 12

Camp 8 W

Camp 10

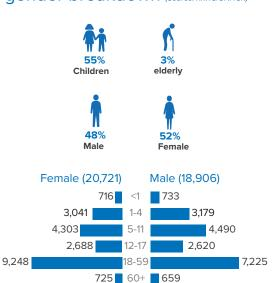
Camp 11

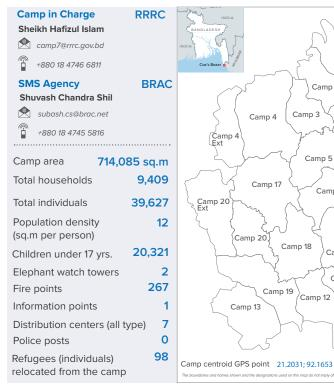
October 2019

Kutupalon

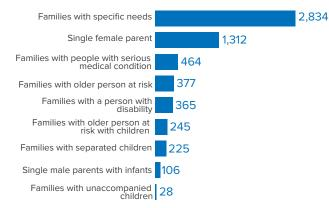
Camp 8 E

Refugees (individuals) by age and gender breakdown (Source: RRRC/UNHCR)





Refugees (HHs) with specific needs (Source: RRRC/UNHCR)



Site Management (SM) (Source: UNHCR/BRAC)

Camp coordination meeting	Bi-weekly
■ Emergency response coordination meeting	Monthly
Presence of service monitoring agency	Yes
■ Feedback / complaint mechanism functioning	Yes
Safety Unit Volunteer (SUVs) functioning	Yes
No. of partners reached by CCCM trainings	32
No. of refugees committees	5

No. of partners' presence by sector (33) Protection (Source: Protection Sector, UNHCR/BRAC)

Assessment

(Source.	Sector/Sub-sector 4WS, E	RAC)
	Site Management	BRAC
*	Protection	BNWLA, DRC
*1	GBV	BNWLA, PULSE, MUKTI, BRAC, RTMI
47	Child Protection	CODEC, DRC, MoWCA, BNM, Plan
	Shelter/NFIs	BRAC, BDRCS
=	WASH	ACF, NGOF, PA, BRAC, WVI
	Nutrition	ACF, BRAC, SHED, WVI
***	Health	BRAC, Friendship, MSF, FH/MTI, PHD, MUKTI, SKUS
\square	Education	CODEC, BRAC, Friendship, Plan, DAM, MUKTI, Friendship, RISDA, EDAS, JCF
1 Tr	CwC	BRAC, Radio Naf, Shushilon, ACLAB
b	Food Security	BRAC, WFP
	Environment	CNRS, IUCN, BRAC, Friendship

N	lo. of child friendly spaces	13
■ N	lo. of counselling centres	1
■ N	lo. of mental health service centres (MHSC)	1
■ N	lo. of health facility with GBV CM/PSS	0
■ N	lo. of integrated community centres	0
■ N	No. of children benefitting from PSS activities	1,778
■ N	lo. of individuals benefitting from life skills and	525
re	esilience programming	
■ N	lo. of safe space for women and girls (SSWG)	2
■ N	lo. of women led community centre (WLCC)	2

Camp Profile focused on the effective & efficient rolling out coordination and good governance at camp level, continuity and measuring of services & its minimum standard as being agreed by the respective sectors.

The data used in the camp profile have been extracted from secondary and tertiary sources such as ISCG/Sector/WGs,

HELVETAS/REACH NPM/IOM



October 2019

	Shelter/Site Infrastructure/NFI (Source: Shelter Sector, UNHCR, BRAC)			Health (Source: BRAC)	
	No. of HHs received partial shelter kits	2,474		No. of health facilities	6
	No. of HHs received pre-monsoon kits	8,567	•	No. of outpatients for medical consultations * from the existing total health facility	32,055
	No. of HHs received LPG assistance (Stove+Cylinder)	9,482		No. of Community Health Workers (CHWs)	73
	No. of HHs received portable light	8,059	•	No. of Community Flediti Workers (Criws)	
	No. of street lights installed	347			
	No. of functional street lights	316			
	Bridge (including bamboo/culvert) construction (m.) $^{\bigstar}$	814	\mathbf{m}	Education (Source: Education Sector, BRAC)	
	Retaining wall construction (running m.) *	4,133		Caacatro (Source: Education Sector, BRAC)	
	Footpath/Pathway construciton (running m.) ★	5,196		No. of learning facilities established	448
	Drainage construction (running m.) *	9,186	_		20
	Stair construction (running m.) *	3,415	•	% of children aged 3-5 enrolled in learning spaces	39
*	WASH (Source: UNHCR)		•	% of children aged 6-14 enrolled in learning spaces	50
	No. of water points	825		% of children aged 15-17 enrolled in learning spaces	2
	No. of functional water points	629		No. of teachers' received foundational	821
	No. of latrines	1,507		teaching and content	
•	No. of functional latrines (chambers)	1,301) Food Socurity	
	Nutrition (Source: BRAC) No. of nutritional facilities	5		No. of HHs received general food distribution/e-vouchers	9,004
	No. of children treated with severe acute malnutrition	2,559			

Site management service monitoring

Secto	or	Indicator	Sector standard	August, 2019 achievement	October, 2019 achievement
	Site Management	Presence of camp manager/administrator	Yes/No	Yes	Yes
	Protection	% of persons reached by community-led messaging on key protection risks	100%	0%	0%
	Shelter	Usable area per person (sq.m)	20	18	18
-	WASH	No. of persons per water point	250	48	48
		No. of persons per latrine	20	26	26
	Health	No. of persons per health facility	6,000	6,605	6,605
	Education	% of children access to teaching & learning centre	100%	75%	91%
	Food Security	% of HHs received general food distribution/e-vouchers	100%	99%	96%



Less than 50%/minimum standard



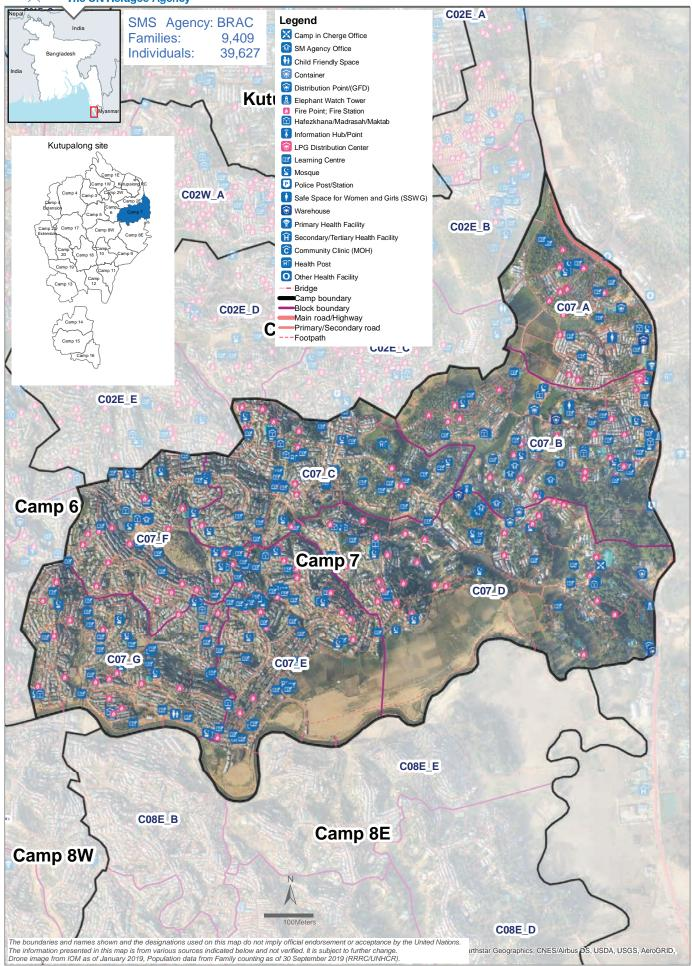
50-80%/minimum standard





Printing date: 31 October 2019 Sources: UNHCR, IOM, RRRC, REACH, ISCG

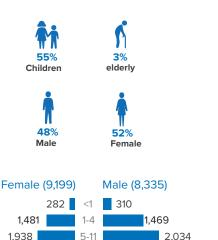
Reference map - Camp 7
as of 31 October 2019



Author: UNHCR - Sub-Office Cox's Bazar Feedback: bgdcoim@unhcr.org

October 2019

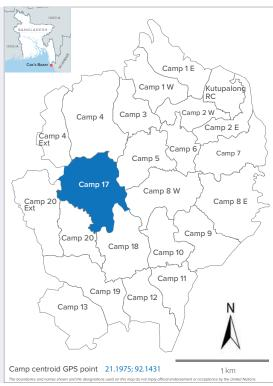
Refugees (individuals) by age and gender breakdown (Source: RRRC/UNHCR)



1,068

3,206

Camp in Charge RRRC Abu Saleh Md. Obaidullah camp17@rrr..gov.bd +880 17 3129 1855/18 4746 6805 **SMS** Agency **ACTED Ewa Gheeraert** ewa.gheeraert@acted.org +880 18 8917 0267 Camp area 954,134 sq.m Total households 4,184 Total individuals 17,534 Population density 33 (sq.m per person) Children under 17 yrs. 9,055 Elephant watch towers 0 Fire points 68 Information points 2 2 Distribution centers (all type) 0 Police posts 88 Refugees (individuals) relocated from the camp



Refugees (HHs) with specific needs (Source: RRRC/UNHCR)

250 60+ 248

1,065

4.183

Families with specific needs			1,262
Single female parent		728	
Families with older person at risk	158		
Families with a person with disability	146		
Families with people with serious medical condition	126		
Families with separated children	108		
Families with older person at risk with children	83		
Single male parents with infants	41		
Families with unaccompanied children	23		

Site Management (SM) (Source: UNHCR/ACTED)

Camp coordination meeting	Monthly
Emergency response coordination meeting	Ad-hoc
Presence of service monitoring agency	Yes
Feedback / complaint mechanism functioning	Yes
Safety Unit Volunteer (SUVs) functioning	Yes
No. of partners reached by CCCM trainings	2
No. of refugees committees	3

(Source:	Sector/Sub-sector 4Ws, A	ACTED)
PAT	Site Management	HELVETAS/ACTED
•	Protection	Plan Int., BRAC, Caritas Bangladesh, DCA, DSK, HI, PULSE, RI, SKUS, SOS, Turkish Red Cross, YPSA
*1	GBV	BRAC
\$	Child Protection	RI, BRAC, DSK, DSS, ESDO, MUKTI, Plan Int., SKUS, SOS
	Shelter/NFIs	BDRCS, BRAC, CNRS, DSK, ESDO, PULSE, SKUS, Turkish Red Cross
7	WASH	NGOF, BRAC, Caritas Bangladesh, Friendship , HELP Cox's Bazar, MUKTI
6	Nutrition	SHED, Concern Worlwide
*	Health	RI, Concern Worlwide, DAM, HI, HMBD, HTN-Ummah
	Education	BRAC, DAM, DCA, Friendship , JCF, MUKTI, SKUS
	CwC	BRAC
3	Food Security	SCI, YPSA, WFP
- B	Environment	IUCN, CNRS

No. of partners' presence by sector (32) Protection (Source: Protection Sector, UNHCR/ACTED)

No. of child friendly spaces	11
No. of counselling centres	0
No. of mental health service centres (MHSC)	1
No. of health facility with GBV CM/PSS	0
No. of integrated community centres	1
No. of children benefitting from PSS activities	16,024
No. of individuals benefitting from life skills and	1,125
resilience programming	
No. of safe space for women and girls (SSWG)	9
No. of women led community centre (WLCC)	0

Camp Profile focused on the effective & efficient rolling out coordination and good governance at camp level, continuity and measuring of services & its minimum standard as being agreed by the respective sectors.

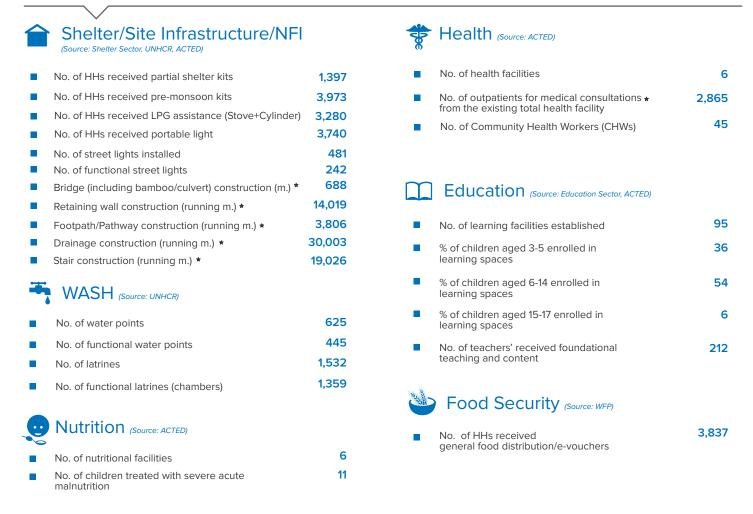
The data used in the camp profile have been extracted from secondary and tertiary sources such as ISCG/Sector/WGs,

HELVETAS/REACH, NPM/IOM

Assessment



October 2019



Site management service monitoring

Sector		Indicator	Sector standard	August, 2019 achievement	October, 2019 achievement
AND	Site Management	Presence of camp manager/administrator	Yes/No	Yes	Yes
	Protection	% of persons reached by community-led messaging on key protection risks	100%	5%	5%
	Shelter	Usable area per person (sq.m)	20	56	56
-	WASH	No. of persons per water point	250	28	28
		No. of persons per latrine	20	11	11
***************************************	Health	No. of persons per health facility	6,000	2,922	2,922
	Education	% of children access to teaching & learning centre	100%	84%	95%
	Food Security	% of HHs received general food distribution/e-vouchers	100%	84%	92%



Less than 50%/minimum standard

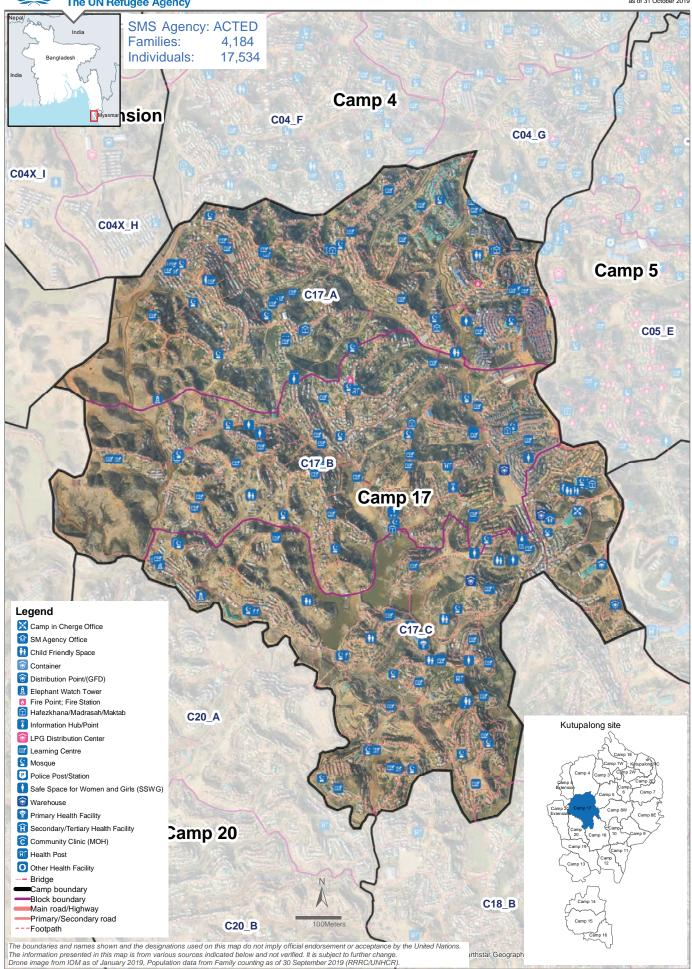


50-80%/minimum standard





as of 31 October 2019

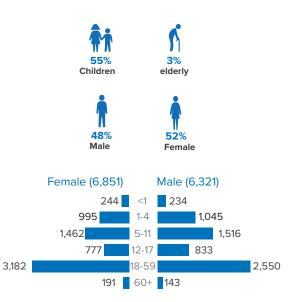


Printing date: 31 October 2019 Sources: UNHCR, IOM, RRRC, REACH, ISCG Author: UNHCR - Sub-Office Cox's Bazar Feedback: bgdcoim@unhcr.org

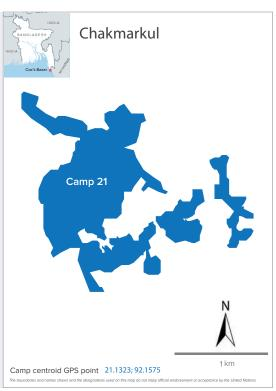


October 2019

Refugees (individuals) by age and gender breakdown (Source: RRRC/UNHCR)



Camp in Charge RRRC Mr. Md. Jahangir Alam camp21@rrrc.gov.bd +880 18 4746 6825 **SMS** Agency **BRAC** Md. Sirajul Haque TBC +880 17 1553 8282 404,122 sq.m Camp area Total households 3,243 Total individuals 13,172 Population density 20 (sq.m per person) 6,628 Children under 17 yrs. Elephant watch towers 9 Fire points 44 1 Information points 2 Distribution centers (all type) 0 Police posts 268 Refugees (individuals) relocated from the camp



Refugees (HHs) with specific needs (Source: RRRC/UNHCR)

Families with specific needs		942
Single female parent		546
Families with a person with disability	114	
Families with people with serious medical condition	108	
Families with older person at risk	101	
Families with separated children	67	
Single male parents with infants	36	
Families with older person at risk with children	32	
Families with unaccompanied children	24	

Site Management (SM) (Source: UNHCR/BRAC)

Camp coordination meeting	Bi-weekly
Emergency response coordination meeting	Bi-weekly
Presence of service monitoring agency	Yes
Feedback / complaint mechanism functioning	Yes
Safety Unit Volunteer (SUVs) functioning	Yes
No. of partners reached by CCCM trainings	2
No. of refugees committees	0

No. of partners' presence by sector (27) Protection (Source: Protection Sector, UNHCR/BRAC)

Assessment

(Source: Sector/Sub-sector 4ws, BRAC)					
A	Site Management	BRAC (SMS)			
*	Protection	BNWLA, BRAC, HI, COAST			
*1	GBV	BNWLA, BRAC, DCA			
S ij	Child Protection	DCA, SCI, BRAC, AB			
	Shelter/NFIs	BDRCS, BRAC			
*	WASH	SI, BRAC, MSF			
©	Nutrition	ACF, BRAC, CONCERN Worldwide, CNRS			
*	Health	Qatar C, Moonlight			
	Education	CODEC, SCI, BRAC, DAM, Friendship, MUKTI, DCA, JCF, RISDA BD			
1 M	CwC	BRAC			
b	Food Security	ICRC			
	Environment	IUCN, CNRS			

HELVETAS/REACH, NPM/IOM

No. of child friendly spaces	9
No. of counselling centres	4
No. of mental health service centres (MHSC)	5
No. of health facility with GBV CM/PSS	8
No. of integrated community centres	1
No. of children benefitting from PSS activities	1,061
No. of individuals benefitting from life skills and	2,046
resilience programming	
No. of safe space for women and girls (SSWG)	4
No. of women led community centre (WLCC)	1

Camp Profile focused on the effective & efficient rolling out coordination and good governance at camp level, continuity and measuring of services & its minimum standard as being agreed by the respective sectors.

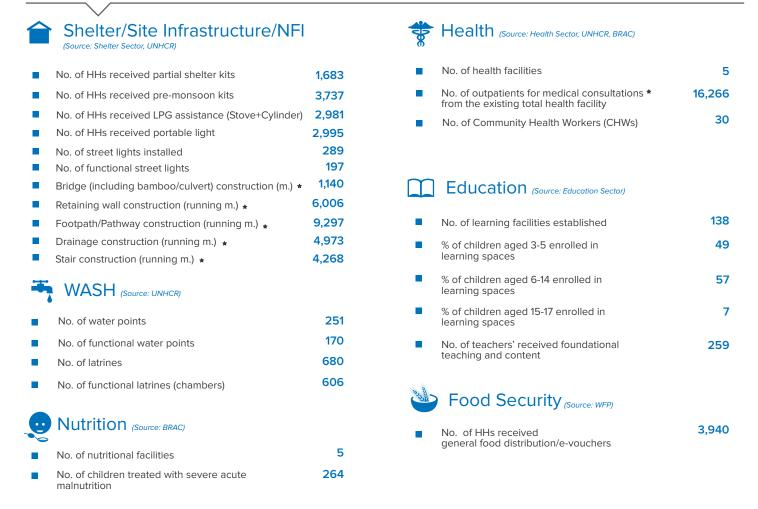
The data used in the camp profile have been extracted from secondary and tertiary sources such as ISCG/Sector/WGs,

UN Agencies, SMS Agencies and regular or periodic assessment and subject to change



Camp profile: Camp 21

October 2019



Site management service monitoring

Sector		Indicator	Sector standard	August, 2019 achievement	October, 2019 achievement
Site	e Management	Presence of camp manager/administrator	Yes/No	Yes	Yes
Pro	otection	% of persons reached by community-led messaging on key protection risks	100%	47%	70%
She She	elter	Usable area per person (sq.m)	20	33	33
₩A	ASH	No. of persons per water point	250	52	52
		No. of persons per latrine	20	19	19
He	ealth	No. of persons per health facility	6,000	2,634	2,634
Edd	ucation	% of children access to teaching & learning centre	100%	82%	113%
Foo	od Security	% of HHs received general food distribution/e-vouchers	100%	117%	121%



Less than 50%/minimum standard



Next update: December 2019 Sources: UNHCR, ISCG/4Ws, RRRC/UNHCR/Family Counting, REACH, BRAC Feedback: bgdcoim@unhcr.org

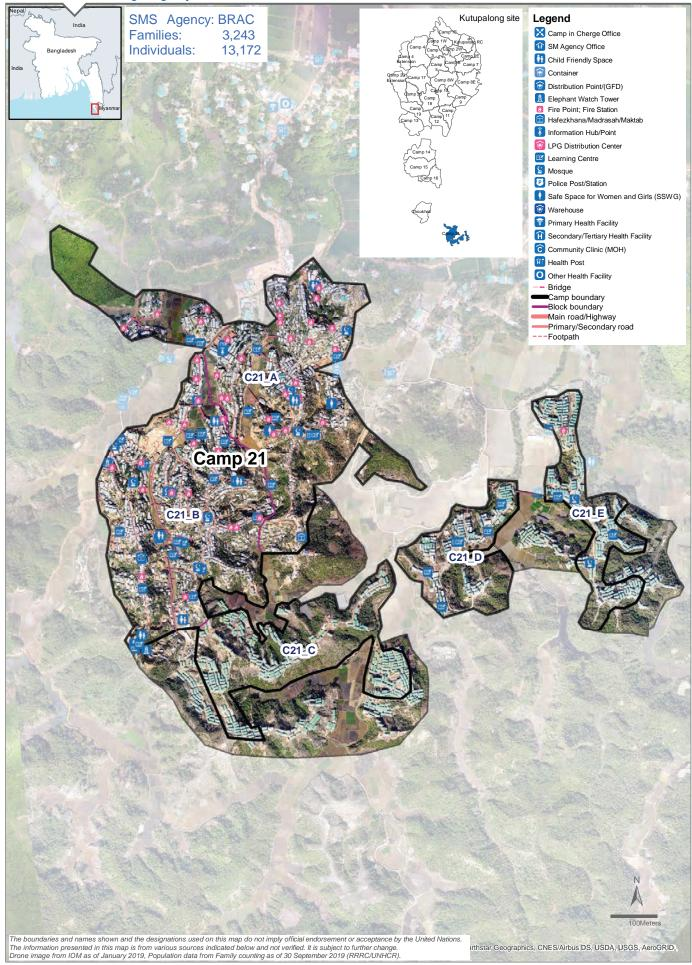
50-80%/minimum standard





ROHINGYA REFUGEE RESPONSE - BANGLADESH Reference map - Camp 21

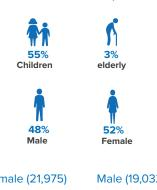
as of 31 October 201



Camp profile: Camp 26 (NYP EXT)

October 2019

Refugees (individuals) by age and qender breakdown (Source: RRRC/UNHCR)

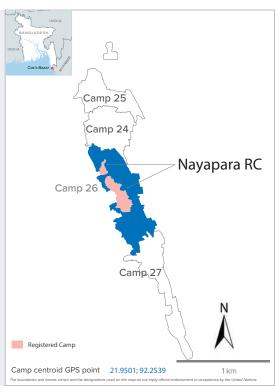


	Female (21	1,975)		Male (1	9,032)	
		694	<1	615			
	3,131		1-4		3,132		
	4,744		5-11			5,2	04
	2,971		12-17		2,770		
9,800			18-59				6,756
		635	60+	555			

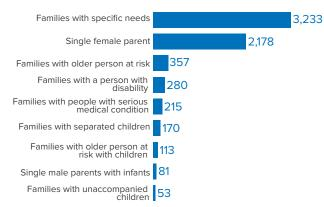
Mr. Md. Khaled Hossain camp26@rrrc.gov.bd +880 18 4746 6804 **SMS** Agency **BRAC** Kartick Biswas kbiswas.khulna@yahoo.com +880 18 8779 2651 Camp area 1,720,942 sq.m Total households 9,392 Total individuals 41,007 Population density 39 (sq.m per person) Children under 17 yrs. 21952 Elephant watch towers 5 60 Fire points Information points 2 Distribution centers (all type) 1 Police posts Refugees (individuals) 38 relocated from the camp

Camp in Charge

RRRC



Refugees (HHs) with specific needs (Source: RRRC/UNHCR)



Site Management (SM) (Source: UNHCR/BRAC)

Camp coordination meeting	Bi-weekly
■ Emergency response coordination meeting	Bi-weekly
Presence of service monitoring agency	Yes
■ Feedback / complaint mechanism functioning	Yes
Safety Unit Volunteer (SUVs) functioning	Yes
No. of partners reached by CCCM trainings	1
No. of refugees committees	9

No. of partners' presence by sector (26)



HELVETAS/REACH, NPM/IOM

Protection (Source: Protection Sector, UNHCR/BRAC)

No. of child friendly spaces	19
No. of counselling centres	3
No. of mental health service centres (MHSC)	1
No. of health facility with GBV CM/PSS	2
No. of integrated community centres	2
No. of children benefitting from PSS activities	7,180
No. of individuals benefitting from life skills and	1,076
resilience programming	
No. of safe space for women and girls (SSWG)	1
No. of women led community centre (WLCC)	0

Camp Profile focused on the effective & efficient rolling out coordination and good governance at camp level, continuity and measuring of services & its minimum standard as being agreed by the respective sectors.

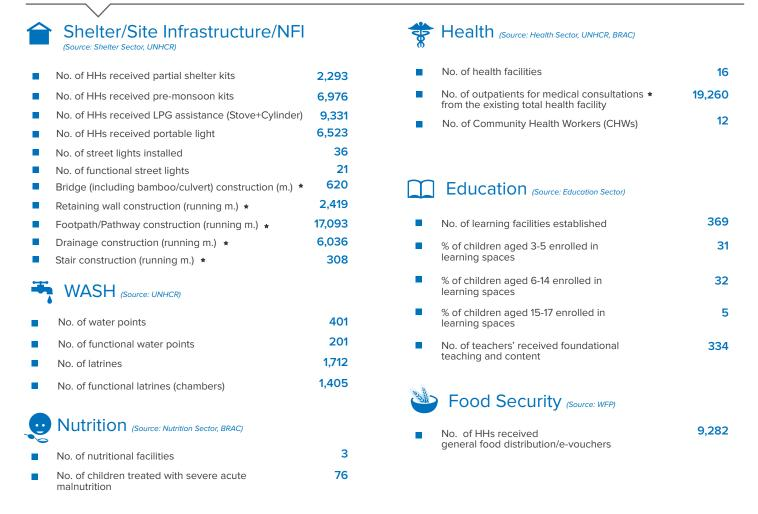
The data used in the camp profile have been extracted from secondary and tertiary sources such as ISCG/Sector/WGs,

Assessment



Camp profile: Camp 26 (NYP EXT)

October 2019



Site management service monitoring

Secto	or	Indicator	Sector standard	August, 2019 achievement	October, 2019 achievement
	Site Management	Presence of camp manager/administrator	Yes/No	Yes	Yes
	Protection	% of persons reached by community-led messaging on key protection risks	100%	40%	49%
	Shelter	Usable area per person (sq.m)	20	42	42
-	WASH	No. of persons per water point	250	102	102
		No. of persons per latrine	20	24	24
	Health	No. of persons per health facility	6,000	20,504	2,563
	Education	% of children access to teaching & learning centre	100%	62%	68%
	Food Security	% of HHs received general food distribution/e-vouchers	100%	100%	99%



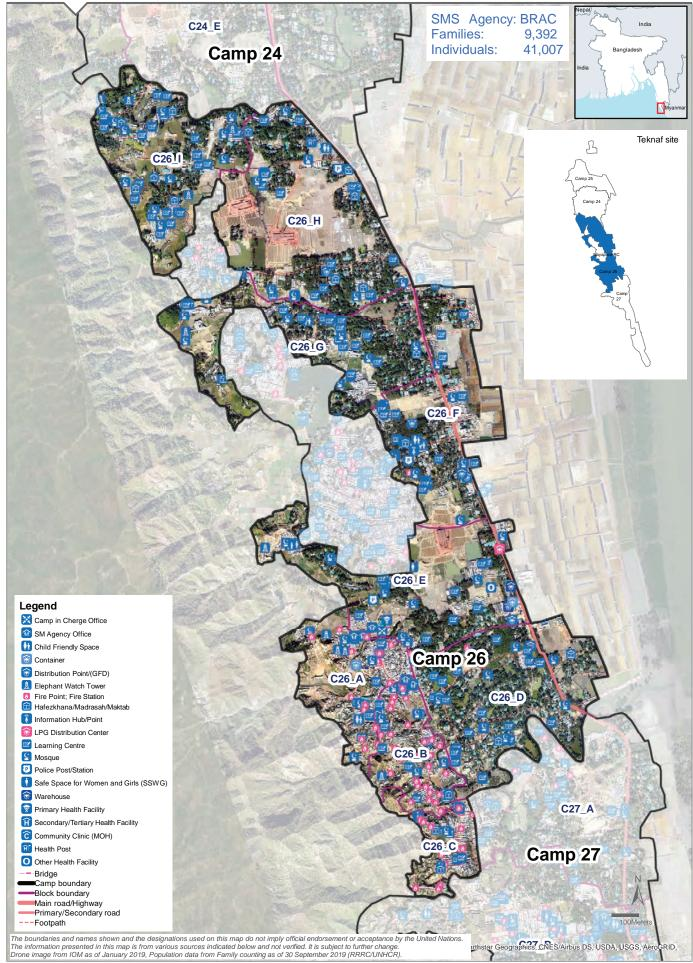
Less than 50%/minimum standard



50-80%/minimum standard





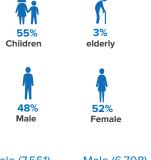


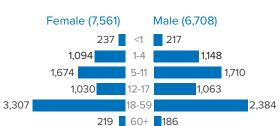


Camp profile: Camp 27

October 2019

Refugees (individuals) by age and qender breakdown (Source: RRRC/UNHCR)

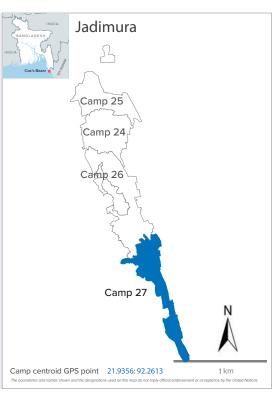




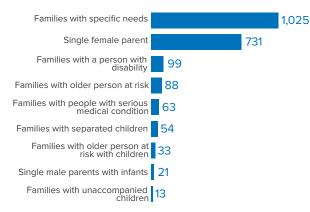
Mr. Md. Khaled Hossain camp27@rrrc.gov.bd +880 18 4746 6804 **SMS** Agency **BRAC** Hillol Amin hillol.hira@brac.net +880 18 4745 5515 Camp area 1,334,319 sq.m Total households Total individuals 14,269 Population density 66 (sq.m per person) 7.719 Children under 17 yrs. Elephant watch towers 3 Fire points 60 2 Information points 4 Distribution centers (all type) 0 Police posts 42 Refugees (individuals) relocated from the camp

Camp in Charge

RRRC



Refugees (HHs) with specific needs (Source: RRRC/UNHCR)



Site Management (SM) (Source: UNHCR/BRAC)

Camp coordination meeting	Bi-weekly
■ Emergency response coordination meeting	Bi-weekly
Presence of service monitoring agency	Yes
■ Feedback / complaint mechanism functioning	Yes
Safety Unit Volunteer (SUVs) functioning	Yes
No. of partners reached by CCCM trainings	1
No. of refugees committees	0

Assessment

(Source.	ource. Sector/Sub-sector 4Ws, BRAC/					
	Site Management	BRAC (SMS)				
*	Protection	BNWLA, BRAC, TAI, HI, PIN/PULSE				
*1	GBV	BNWLA, OXFAM, MUKTI, TAI, NGOF, PULSE				
Lin	Child Protection	CODEC, RI, HI, TdH, NGOF				
	Shelter/NFIs	BRAC, OXFAM, BDRCS, SI				
*	WASH	SI, SCI, WHH/ANANDO, HSI/WHH, BRAC, OXFAM, NGOF, TdH				
***	Health	BRAC, HI, SCI				
	Education	CODEC, NRC, SCI, BRAC, DAM				
	CwC	BRAC, SCI, PIN/PULSE				
	Food Security	ACF, MUKTI, CNRS, CODEC				
	Environment	IUCN				

No. of partners' presence by sector (24) Protection (Source: Protection Sector, UNHCR/BRAC)

No. of child friendly spaces	4
No. of counselling centres	2
No. of mental health service centres (MHSC)	1
No. of health facility with GBV CM/PSS	3
No. of integrated community centres	0
No. of children benefitting from PSS activities	5,627
No. of individuals benefitting from life skills and	875
resilience programming	
No. of safe space for women and girls (SSWG)	0
No. of women led community centre (WLCC)	1

Camp Profile focused on the effective & efficient rolling out coordination and good governance at camp level, continuity and measuring of services & its minimum standard as being agreed by the respective sectors.

The data used in the camp profile have been extracted from secondary and tertiary sources such as ISCG/Sector/WGs,

HELVETAS/REACH, NPM/IOM, BRAC



Camp profile: Camp 27

October 2019

	nelter/Site Infrastructure/NFI			Health (Source: BRAC)	
No. o	of HHs received partial shelter kits	1,345	•	No. of health facilities	3
■ No. o	of HHs received pre-monsoon kits	2,020	•	No. of outpatients for medical consultations *	2,256
■ No. c	of HHs received LPG assistance (Stove+Cylinder)	3,099	_	from the existing total health facility	39
■ No. c	of HHs received portable light	1,890	•	No. of Community Health Workers (CHWs)	33
No. o	of street lights installed	315			
No. o	of functional street lights	195			
Bridg	ge (including bamboo/culvert) construction (m.) *	368	\bigcap	Education (Source: Education Sector)	
Retai	ining wall construction (running m.) *	1,085			
Footp	path/Pathway construction (running m.) *	13,936		No. of learning facilities established	202
Drain	nage construction (running m.) *	5,636		% of children aged 3-5 enrolled in	49
Stair	construction (running m.) *	582		learning spaces	
₩ W	'ASH (Source: UNHCR)		•	% of children aged 6-14 enrolled in learning spaces	38
■ No. o	of water points	256	•	% of children aged 15-17 enrolled in learning spaces	6
No. o	of functional water points	194		No. of teachers' received foundational	163
No. o	of latrines	1,386		teaching and content	
No. o	of functional latrines (chambers)	1,106		Food Security (Source:WFP)	
№ Nu	itrition (Source: BRAC)			No. of HHs received general food distribution/e-vouchers	3,023
No. c	of nutritional facilities	2			
	of children treated with severe acute outrition	110			

Site management service monitoring

Secto	r	Indicator	Sector standard	August, 2019 achievement	October, 2019 achievement
	Site Management	Presence of camp manager/administrator	Yes/No	Yes	Yes
	Protection	% of persons reached by community-led messaging on key protection risks	100%	129%	134%
	Shelter	Usable area per person (sq.m)	20	94	94
-	WASH	No. of persons per water point	250	56	56
		No. of persons per latrine	20	10	10
	Health	No. of persons per health facility	6,000	4,756	4,756
	Education	% of children access to teaching & learning centre	100%	79%	93%
	Food Security	% of HHs received general food distribution/e-vouchers	100%	95%	96%



Less than 50%/minimum standard



50-80%/minimum standard





SMS Agency: BRAC Families: 3,150 C26_A Individuals: 14,269 C26 D Camp 26 C26_C **Camp 27** Teknaf site Legend X Camp in Cherge Office 1 Child Friendly Space **S** Container Elephant Watch Tower Fire Point; Fire Station film Hafezkhana/Madrasah/Maktab Information Hub/Point LPG Distribution Center ■ Learning Centre Mosque Police Post/Station Safe Space for Women and Girls (SSWG) Warehouse Primary Health Facility Recondary/Tertiary Health Facility Community Clinic (MOH) m Health Post Other Health Facility BridgeCamp boundary Block boundary
Main road/Highway Primary/Secondary road ---Footpath The boundaries and names shown and the designations used on this map do not imply official endorsement or acceptance by the United Nations. The information presented in this map is from various sources indicated below and not verified. It is subject to further change. Drone image from IOM as of January 2019, Population data from Family counting as of 30 September 2019 (RRRC/UNHCR). arthstar Geographics, CNES/Airbus DS, USDA, USGS, AeroGRID,

Printing date: 31 October 2019 Sources: UNHCR, IOM, RRRC, REACH, ISCG Author: UNHCR - Sub-Office Cox's Bazar Feedback: bgdcoim@unhcr.org

Camp profile: Kutupalong RC

October 2019

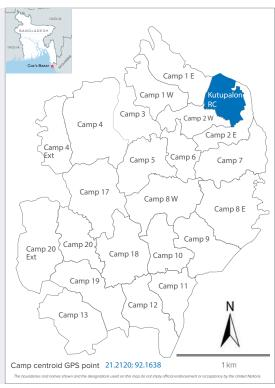
Refugees (individuals) by age and qender breakdown (Source: RRRC/UNHCR)



1.480

3,849

Camp in Charge RRRC		٠,
Md. Khalilur Rahman Khan		
ktp@rrrc.gov.bd		IN
+880 18 1935 9953		
SMS Agency BRAC	:	
Roberts Sila Muthini		
rs.muthini@brac.net		
+880 17 0127 0739		
Camp area 387,319 sq.r	n	
Total households 3.55		
iotal nousenolds 3,55	၁	
Total individuals 18,22	3	
	8	
(sq.m per person)		
Children under 17 yrs. 8,95	7	
Elephant watch towers	0	
Fire points 4	4	
Information points	1	
Distribution centers (all type)	3	
Police posts	1	
Refugees (individuals)	0	١,
relocated from the camp		`
		_



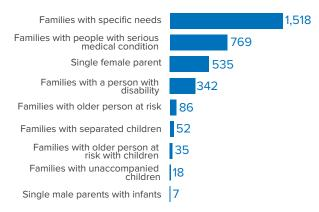
Refugees (HHs) with specific needs (Source: RRRC/UNHCR)

18-59

276 60+ 256

1,519


4,749



Site Management (SM) (Source: UNHCR/BRAC)

Camp coordination meeting	Monthly
Emergency response coordination meeting	Monthly
Presence of service monitoring agency	Yes
Feedback / complaint mechanism functioning	Yes
Safety Unit Volunteer (SUVs) functioning	Yes
No. of partners reached by CCCM trainings	25
No. of refugees committees	7

No. of partners' presence by sector (19) Protection (Source: Protection Sector, BRAC)



No. of child friendly spaces	0
No. of counselling centres	3
No. of mental health service centres (MHSC)	4
No. of health facility with GBV CM/PSS	115
No. of integrated community centres	1
No. of children benefitting from PSS activities	2,916
No. of individuals benefitting from life skills and	711
resilience programming	
No. of safe space for women and girls (SSWG)	0
No. of women led community centre (WLCC)	0

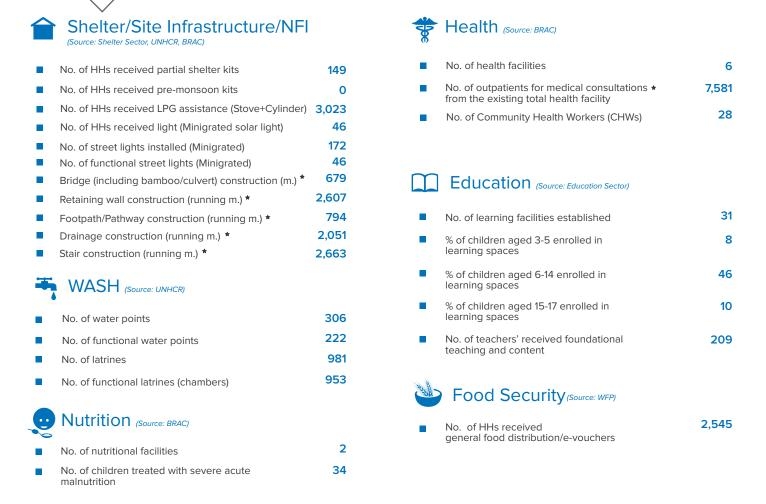
Camp Profile focused on the effective & efficient rolling out coordination and good governance at camp level, continuity and measuring of services & its minimum standard as being agreed by the respective sectors.

The data used in the camp profile have been extracted from secondary and tertiary sources such as ISCG/Sector/WGs,



Camp profile: Kutupalong RC

October 2019



Site management service monitoring

Secto	or	Indicator	Sector standard	August, 2019 achievement	October, 2019 achievement
	Site Management	Presence of camp manager/administrator	Yes/No	Yes	Yes
	Protection	% of persons reached by community-led messaging on key protection risks	100%	122%	142%
	Shelter	Usable area per person (sq.m)	20	22	22
-	WASH	No. of persons per water point	250	59	60
		No. of persons per latrine	20	19	19
	Health	No. of persons per health facility	6,000	6,067	3,037
	Education	% of children access to teaching & learning centre	100%	60%	66%
	Food Security	% of HHs received general food distribution/e-vouchers	100%	72%	72%



Less than 50%/minimum standard

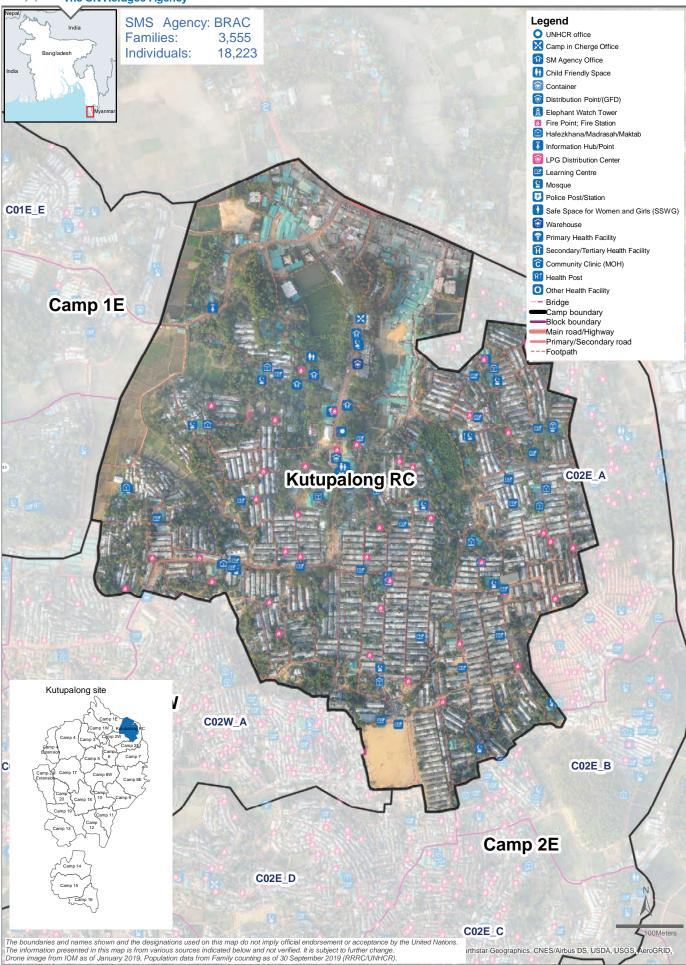


50-80%/minimum standard



[★] Beneficiaries presented are estimated and may vary among camps due to change in zone system to camp boundaries during 2018. ■ Cumulative data as of October 2019 unless specified All infrastructure reported are cumulative from previous year and beneficiaries reached for services are from January-October, 2019





Feedback: bgdcoim@unhcr.org

Printing date: 31 October 2019 Sources: UNHCR, IOM, RRRC, REACH, ISCG Author: UNHCR - Sub-Office Cox's Bazar



Camp profile: Nayapara RC

October 2019

Refugees (individuals) by age and qender breakdown (Source: RRRC/UNHCR)



1.534

2,964

5,284

2,383

Camp in Charge RRRC Nayapara RC Mr. Md. Hannan nyp@rrrc.gov.bd +880 18 4746 6804 **SMS** Agency **BRAC** Camp 25 Zakir Sourav zakir.sourav@brac.net Camp 24 +880 18 4745 6250 Nayapara RC Camp area 322,311 sq.m Total households 5,708 Camp 26 Total individuals 27,267 Population density (sq.m per person) 13,545 Children under 17 yrs. Elephant watch towers Camp₁27 Fire points 60 Information points 1 Distribution centers (all type) Police posts 1 Registered Camp Refugees (individuals) 0 Camp centroid GPS point 20.9573; 92.2499 relocated from the camp

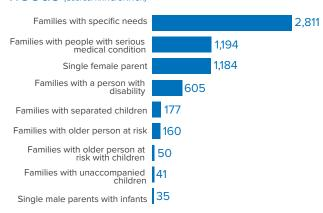
Refugees (HHs) with specific needs (Source: RRRC/UNHCR)

461 60+ 422

1.496

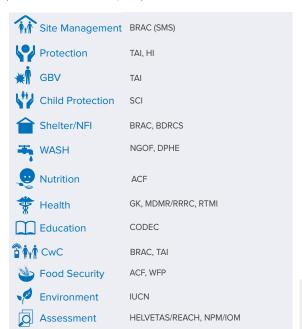
2.325

7.378



Site Management (SM) (Source: UNHCR/BRAC)

Camp coordination meeting	Monthly
■ Emergency response coordination meeting	Weekly
Presence of service monitoring agency	Yes
■ Feedback / complaint mechanism functioning	Yes
Safety Unit Volunteer (SUVs) functioning	Yes
No. of partners reached by CCCM trainings	1
No. of refugees committees	2



No. of partners' presence by sector (15) Protection (Source: Protection Sector, UNHCR/BRAC)

No. of child friendly spaces	2
No. of counselling centres	6
 No. of mental health service centres (MHSC) 	1
No. of health facility with GBV CM/PSS	2
No. of integrated community centres	2
 No. of children benefitting from PSS activities 	4
 No. of individuals benefitting from life skills and 	155
resilience programming	
No. of safe space for women and girls (SSWG)	0
No. of women led community centre (WLCC)	0

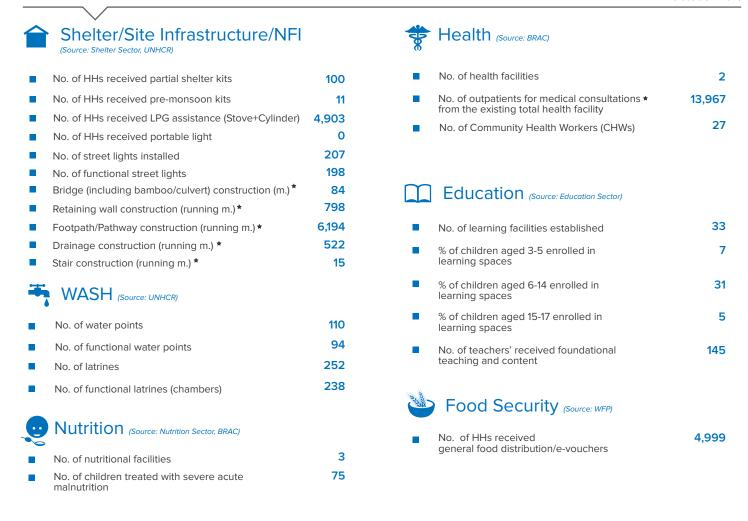
Camp Profile focused on the effective & efficient rolling out coordination and good governance at camp level, continuity and measuring of services & its minimum standard as being agreed by the respective sectors.

The data used in the camp profile have been extracted from secondary and tertiary sources such as ISCG/Sector/WGs,



Camp profile: Nayapara RC

October 2019



Site management service monitoring

Secto	or	Indicator	Sector standard	August, 2019 achievement	October, 2019 achievement
	Site Management	Presence of camp manager/administrator	Yes/No	Yes	Yes
	Protection	% of persons reached by community-led messaging on key protection risks	100%	38%	49%
	Shelter	Usable area per person (sq.m)	20	12	12
-	WASH	No. of persons per water point	250	247	248
		No. of persons per latrine	20	108	108
	Health	No. of persons per health facility	6,000	13,611	13,634
	Education	% of children access to teaching & learning centre	100%	40%	43%
	Food Security	% of HHs received general food distribution/e-vouchers	100%	90%	88%



Less than 50%/minimum standard



50-80%/minimum standard



>80%/minimum standard reached

P-47



