

as of 31 October 2024

# Overall situation in the country

The humanitarian and security crisis in Mali continues to displace Malians into Mauritania, particularly into the south-eastern border region of Hodh Chargui, where Mbera refugee camp is located. This influx is exacerbating the strain on services and natural resources in a region with high levels of multi-dimensional poverty (approx. 78%) and acutely vulnerable to climate-related shocks. As the camp is saturated, the majority of new arrivals are choosing to settle in neighboring villages, requiring UNHCR to adapt its response both to needs within the camp (**see below**) and out of the camp (**see page 2**).

277,340 total refugees and asylum seekers





154,361

registered refugees

and asylum seekers

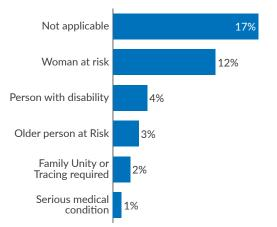
## Situation in Mbera Camp

113,743 registered refugees in October and children

**Å** 812

new arrivals in October

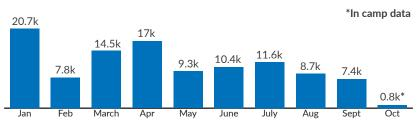
#### Specific needs declared by new arrivals



#### Total refugees and asylum seekers by region



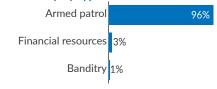
#### Estimated new refugee arrivals in Hodh Chargui in 2024



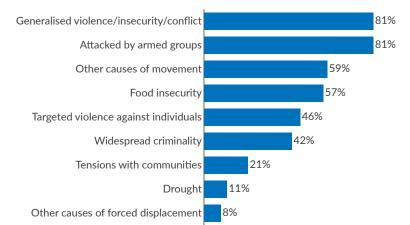
# Difficulty along the journey to reach Mauritania



#### Difficulty by type



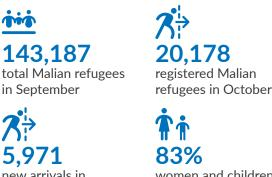
#### **Reasons for fleeing Mali**





# Out-of-camp situation in Hodh Chargui region

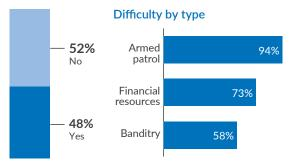
The out-of-camp response is part of the emergency humanitarian response for Malian refugees crossing into Hodh Chargui region. Focusing on refugees opting to settle outside Mbera refugee camp, which is already saturated, the objective is to deliver vital assistance to vulnerable displaced populations and host communities through an area-based approach. With refugees scattered across a wide geographical area, UNHCR is collecting monthly data on new arrivals through its Population Flow Monitoring in 69 villages and, with its partners and the local authorities, aims to scale up the provision of basic assistance such as food, shelter, healthcare, and WASH services.



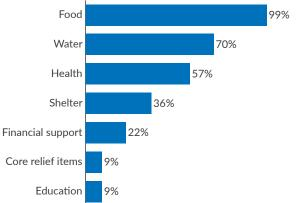
new arrivals in September

women and children among new arrivals

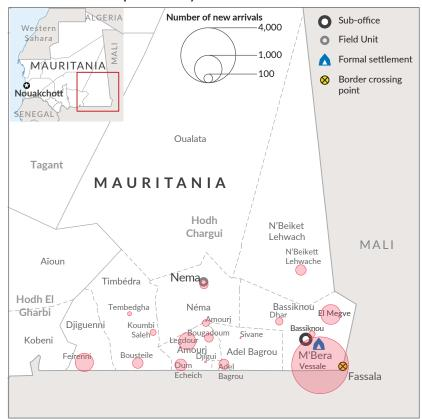
### Difficulty along the journey to reach Mauritania



## Main needs in host villages



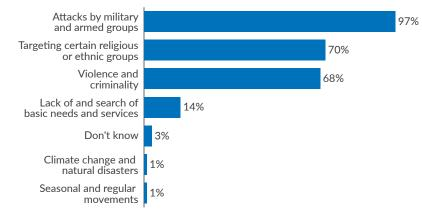
#### New arrivals in September by host commune



#### Region of origin (as identified by key informants)



## **Reasons for fleeing Mali**



The boundaries and names shown and the designations used on this map do not imply official endorsement or acceptance by the United Nations

UNHCR Comprehensive Overview of Response to Emergencies | pintodan@unhcr.org