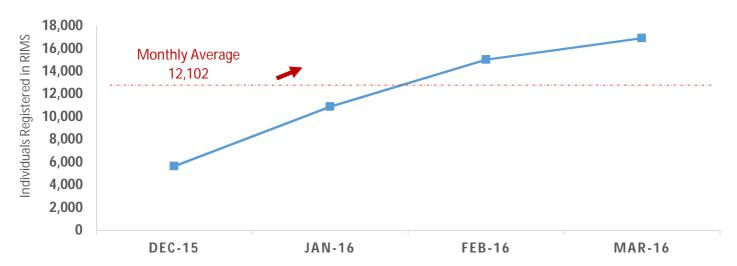
Uganda- Monthly Refugee Statistics Update [31st March 2016]

2016 Refugee Influx

	<u> </u>										
	Country of Origin	Total									
	South Sudan	23,894	Somalia Other Burundi 3% 2%								
	DR Congo	10,013	South Sudan 56%								
ıals	Burundi	6,789									
Individuals	Somalia	1,212									
lnd	Other	856	DR Congo 23%								
	Grand Total	42,764									
	Source: Uganda Government, Office of the Prime Minister; Individuals registered in Refugee Information Management System (RIMS)										

2016 Influx Trend



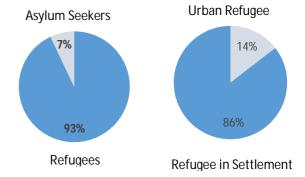
Total Refugee Population in Uganda

S	Country of C	rigin	Total		Age Group	Percentage	
IMS	South Sudan	[42%]	221,585		0 - 4 Yrs 5 - 11 Yrs	14.4% 24.7%	
in R	DR Congo	[38%]	197,854		12 - 17 Yrs	16.8%	
70	Burundi	[7%]	37,321		18 - 59 Yrs	41.6%]
gistre	Somalia	[7%]	36,192		60+ Yrs	2.4%	4
gis	Rwanda	[3%]	16,963				
Re	Eritrea	[2%]	9,732	清帝		66	Male 400/
ials	Sudan	[<1%]	2,707	A T		MW	Male 49%
idu	Ethiopia	[<1%]	2,583	Children 56%	Women and	Elderly 2%	🏄 Female 51%
Indivi	Other	[< 1%]	1,031	ormar orr con	Children 79%	Lideriy 270	
=							
	Total		525,968	As end of March 2	2016		

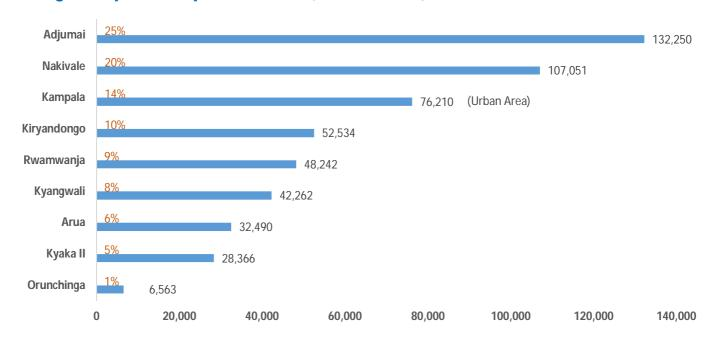


Refugees and Asylum Seekers

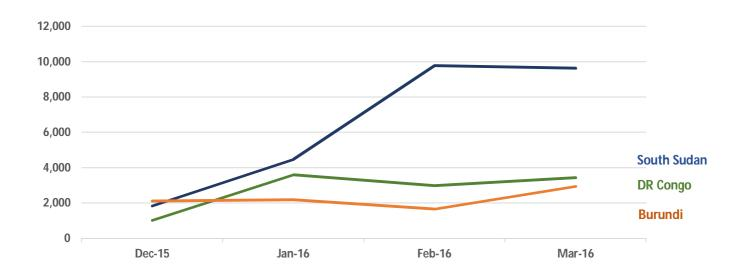
	Urban Refugee	Refugee in Settlements	Total		
Refugees	53,800	437,476	491,276		
Asylum-Seekers	22,410	12,282	34,692		
Total	75,940	449,758	525,968		



Refugee Population per Location (Settlements)



Emergencies Trend





Age and Gender Breakdown per Location (as end of February 2016)

Cattlement	0.4		5-11		12-17		18-59			60 and above			Familie	Mala	Considerate			
Settlement	Female	Male	Total	Female	Male	Total	Female	Male	Total	Female	Male	Total	Female	Male	Total	Female	Male	Grand total
Adjumani	9,050	9,395	18,445	16,570	17,175	33,745	11,050	11,981	23,031	25,020	15,796	40,816	2,922	1,249	4,171	64,612	55,596	120,208
Arua	2,112	2,239	4,351	4,633	4,864	9,497	3,471	3,883	7,354	6,041	4,291	10,332	462	171	633	16,719	15,448	32,167
Kampala	3,266	4,040	7,306	6,463	6,409	12,872	5,917	5,662	11,579	20,255	24,110	44,365	537	479	1,016	36,438	40,700	77,138
Kiryandongo	3,201	3,431	6,632	7,016	7,380	14,396	4,999	5,702	10,701	10,120	8,061	18,181	778	314	1,092	26,114	24,888	51,002
Kyaka II	2,186	2,129	4,315	3,175	3,201	6,376	2,141	2,087	4,228	6,101	6,071	12,172	440	433	873	14,043	13,921	27,964
Kyangwali	3,073	3,050	6,123	5,447	5,526	10,973	3,037	3,126	6,163	8,981	8,599	17,580	733	672	1,405	21,271	20,973	42,244
Nakivale	6,775	6,799	13,574	11,376	11,644	23,020	7,876	7,986	15,862	23,937	25,723	49,660	1,221	1,126	2,347	51,185	53,278	104,463
Oruchinga	540	563	1,103	832	832	1,664	465	445	910	1,351	1,168	2,519	90	91	181	3,278	3,099	6,377
Rwamwanja	5,247	5,238	10,485	6,205	6,101	12,306	2,731	2,833	5,564	9,626	8,635	18,261	465	433	898	24,274	23,240	47,514
Total	35,450	36,884	72,334	61,717	63,132	124,849	41,687	43,705	85,392	111,432	102,454	213,886	7,648	4,968	12,616	257,934	251,143	509,077
%	49%	51%		49%	51%		49%	51%		52%	48%		61%	39%		51%	49%	

