Context

Target reached

Bentiu protection of civilian (PoC) site was established in December 2013 with 117,046 people seeking protection in the site. Humanitarian partners and UNMISS are working together with the community to improve the living condition in the PoC area.

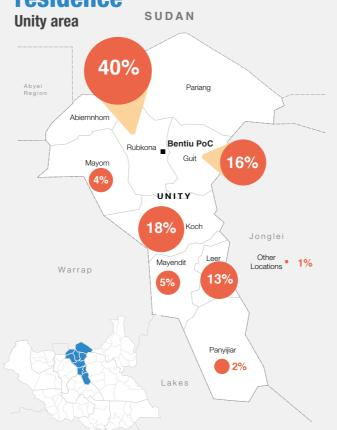
Current priority needs

- 1 Registration of new arrivals
- 2 Repair of damaged shelters
- 3 Increase Water provision

Sector overview

	Sector	Indicator	Target	Achieved	I Implementing Agencies
AN	CCCM	Land area per person	30m ²	13m ²	IOM, Internews, UNHCR
	Education	% of enrollments in primary school (target 45,000)	100%	95%	Intersos, Mercy Corps, World Relief, UNICE
#	Food/Livelihood	% of households receiving food ration	100%	100%	FAO, GAA, WFP, VSF
*	Health	Crude mortality	<2	0.08	CARE, Concern, IOM, IRC, MSF,
		Mortality of Under 5 years old	<2	0.02	 Mentor Initiative, WHO, World Relief
	Nutrition	% of GAM prevalence under 5 years of age (by MUAC)	<10%	5.5%	CARE, Concern, World Relief, WFP,
		% of SAM prevalence under 5 years of age (by MUAC)	<2%	1.7%	UNICEF
	Protection	% of newly identified Unaccompanied or Separated children registered for Family Tracing and Reunification	100%	- (DRC, IRC, NP, UNHCR, UNICEF, UNFPA
		% of children under 5 provided with birth registration notification	100%	- (O
	Shelter/NFI	Average covered space per person	$>3.5m^2$	1.7m ²	Concern, UNHCR
_		% of IDPs covered with non-food Items	100%	100%	•
-	WASH	Litres per person per day	>15	11	Concern, IOM, Mercy Corps, UNICEF
		Person per tap	<250	354	
		Latrine coverage (person/latrine)	<20	54	

Pre-displacement area of residence SUDAN **Unity area**



Site overview

Site location

Lattitude: 9.332º Longitude: **29.918**°

Site area: 1,646,612m²

Site demographics

**Population count as of 31 May 2017

117,046 individuals

20,881 households

58.317

58,729

19% <5 years

Age breakdown

**Population count by sector as of 31 May 2017

13,335

21,429

28,309

20,671

33,302

Sector 1

Sector 2

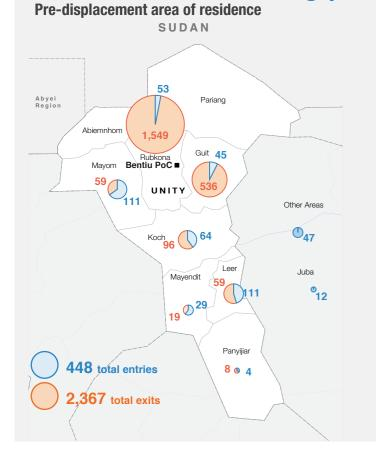
Sector 3

Sector 4

Sector 5

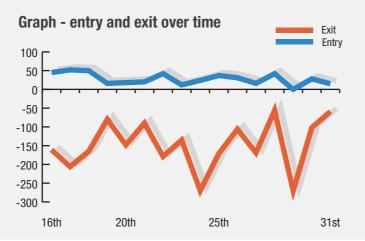
Movement Trend Tracking (MTT) for the period

Target more than 50% reached

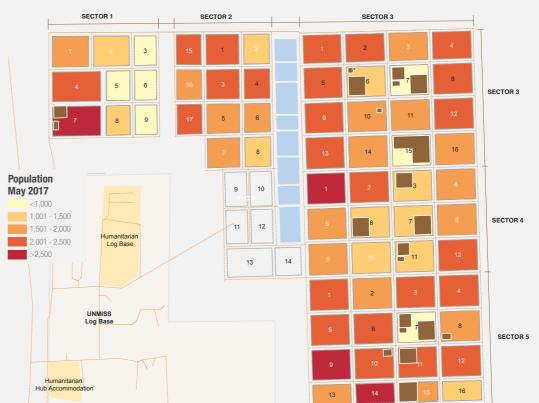




Target less than 50% reached



**Population Heat Map as of 31 May 2017



*Biometrically registered

population: cumulative number of individuals registered biometrically in the PoC.

**Population count: estimates the number of individuals residing in the PoC by taking into account the number of people who stay overnight in each shelter during a 3 day exercise conducted twice a month.

The population count is the estimated camp population for which the standard indicators are calculated.