

MUNHCR North-West Tanzania

Nyarugusu Camp Profile 30 Sept 17

TANZANIA

Camp Opened: 16 November 1996

CAMP OVERVIEW

Coordinates: Lat 4°12'44.951"S Lon 30°23'22.191"E Camp Extent: 1,199.8 Hectares

Av. Camp Area/Person 90 m² Distance from border: 37 km

Region/District: Kigoma / Kasulu

of Partners: 24 Admin divisions: 12 Zones, 142 Villages

Authority: Ministry of Home Affairs (MHA) - Government of

United Rep. of Tanzania

CURRENT SERVICES

Following Services are available in the camp:

1Hospital, 2 Health Centers, 5 Health Posts; 20 Primary Schools (12 for the congolease popuplation and 8 for the burudian population); 6 Secondary Schools (4 for the congolese population and 2 for the burundian population); 3 Youth Centers, 2 Women's Centers; 3 Distribution Centers; 2 Police Posts; 1 Common Market; 2 Community based Rehabilitation Centers; 148 Solars Streets lights.

COMMUNITY ORGANIZATION

The Camp Community Organization is structured around three administrative layers, which are Zones, Villages and Clusters. Each organizational level has its representatives with currently 631 clusters leaders, 142 Village leaders and 12 Zonal leaders.

Population: 145,958

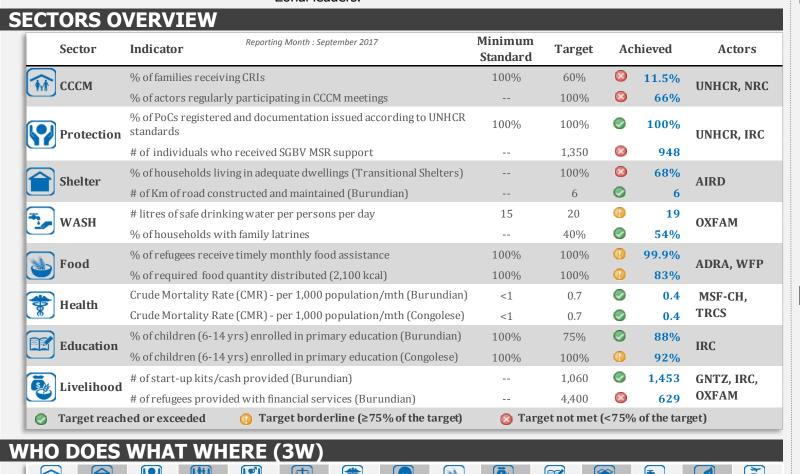
BACKGROUND

DEMOGRAPHY

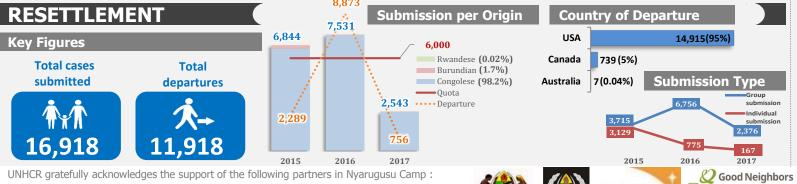
The Camp was opened in November 1996 to host Persons of Concern fleeing conflicts in DRC. Prior to April 2015, the camp hosted 65,000 DRC and 2,400 Burundian Persons of Concern. 84,961 Burundians arrived between April and October 2015 were being hosted in Nyarugusu before relocation of close to 40,000 Burundian refugees to Nduta and Mtendeli between October 2015 and February 2016 The camp continues to receive Asylum Seekers mainly from DRC, amidst a resettlement process that is mainly targeting Congolese who arrived in Tanzania between 1994 and 2005.

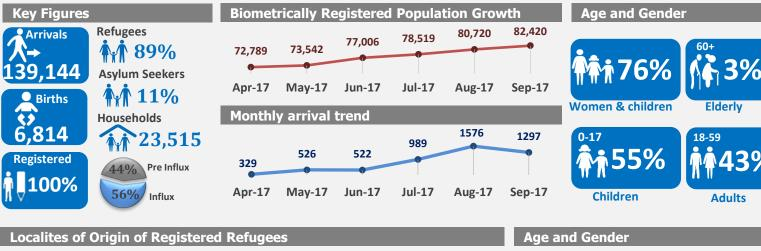
Camp Phase: Emergency




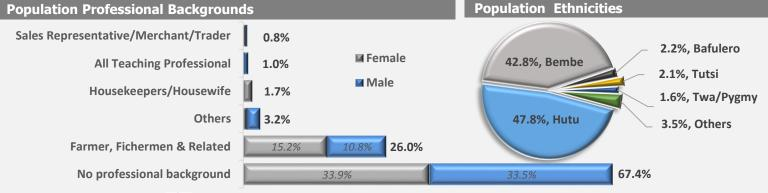












This document is prepared by Creation Date: 20 Oct. 2017 Lake Tangi KHOKHAR@unhcr.org, ZOLAV@unhcr.org or visit:

















