UNHCR Zambia:

MAYUKWAYUKWA REFUGEE SETTLEMENT PROFILE



(as of 30 November 2018)

BACKGROUNG

Located in Kaoma District, Western Province, Mayukwayuka settlement was established in 1966 and is one of the oldest refugees settlement in Africa. Over 18, 000 Angolans have repatriated from Mayukwayukwa through the organized, facilitated and spontaneous repatriation since 2003s. Current new arrivals are mainly from the DR Congo. With ongoing efforts at local integration of former Angolan refugees, the settlement is divided into a Local Integration area (LI) for persons eligible to local integration and a refugee area which now UNHCR's focused.

BASIC INFORMATION

Coordinates:	23°58'8.041"E 14°30'50.053"S
Province/ District:	Western/ Kaoma
# of hours from Lusaka	by road: 7
# of hours from the bor	der (Angola) by road: 4
Total area:	152 sq/km
# of zones	52
Type of shelter:	Emergency/ Transitional
Average plot granted/h	ousehold: 25 x 30 meters
Average farming plot gr	ranted/household: 2.5 ha



KEY FIGURES



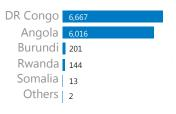
Refugees



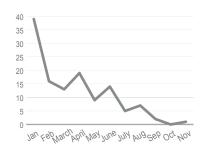




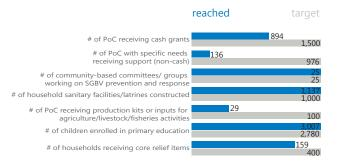
COUNTRY OF ORIGIN



NEW ARRIVALS (TOTAL=125)



KEY INDICATORS As of June 2018



TOP 3 PRIORITIES

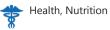


Registration and civil documentation remains a key means of ensuring the protection of refugees or persons of concern

Protection of children and youth. Humanitarian interventions must the most vulnerable

WHO's doing WHAT






MoH



CBI and CRI supply





Protection & SGBV

MCDSS, MHA-COR,



Water, Hygiene & Sanitation

DWRD



MoH



Shelter & Infrastructure



UNHCR, MHA-CoR



SHA

Livelihoods

The boundaries and names shown and the designations used on this map do not imply official endorsement or acceptance by the United Nations.

Creation date: 30 Nov 2018 Sources: GoZ, UNHCR **Contact**: Jean Bosco Ngomoni, Head of Office, ngomoni@unhcr.org

For more information visit: https://data2.unhcr.org/en/country/zmb

Feedback: bacharou@unhcr.org