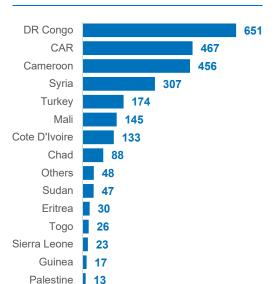
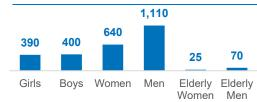


BREAKDOWN BY COUNTRY OF ORIGIN



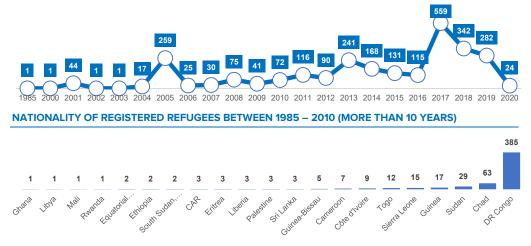
DEMOGRAPHICS

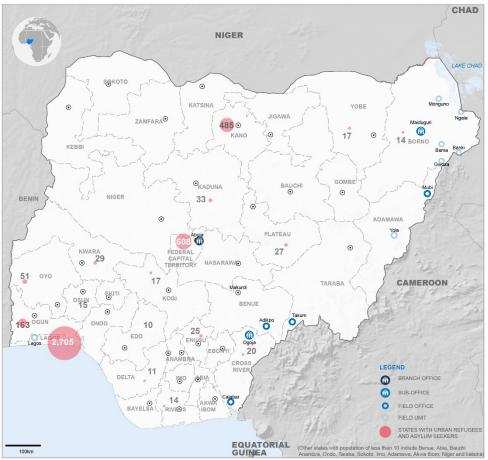


BREAKDOWN BY YEAR OF REGISTRATION

Liberia

10





DISCLAIMER: The boundaries and names shown and the designations used on this map do not imply official endorsement or acceptance by the United Nations.

CREATION DATE: October 2020 SOURCES: UNHCR, HDX FEEDBACK: nigabim@unhcr.org



SOURCES: UNHCR, HDX FEEDBACK: nigabim@unhcr.org UPDATED ON: 31 October 2020