

EHAGL REGION UNHCR's Drought response in Ethiopia, Kenya and Somalia

as of 30 September 2022

OVERVIEW

Following poor rainfall in recent years, along with changing climatic conditions, the Horn of Africa region is facing a catastrophic drought. The drought is severely affecting millions of refugees, internally displaced persons (IDPs) and their host communities in Ethiopia, Kenya and Somalia. This dashboard provides a summary of new displacements, both internal and across borders, from and into drought-affected areas, as well as presenting the existing refugee populations hosted in drought-affected areas.

NEW DISPLACEMENTS

î⇒ **57,315***

NEW REFUGEE AND ASYLUM-SEEKER ARRIVALS INTO DROUGHT AFFECTED AREAS SINCE JAN 2022

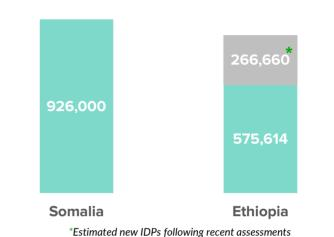
New refugee and asylum-seeker arrivals into drought affected areas

	By Country of Origin				
By location in Country of Asylum	Ethiopia	Somalia	South Sudan	Others	Total
Dadaab	91	20,097	72		20,260**
Kakuma	370	237	11,286	6,825	18,718
Kenya Total	461	20,334	11,358	6,825	38,978
Melkadida	-	15,829	-	-	15,829
Ethiopia Total	-	15,829	-	-	15,829
Somalia Total	2,508	-	-	-	2,508
Grand Total	2,969	36,163	11,358	6,825	57,315



SINCE JAN 2022 DUE TO DROUGHT





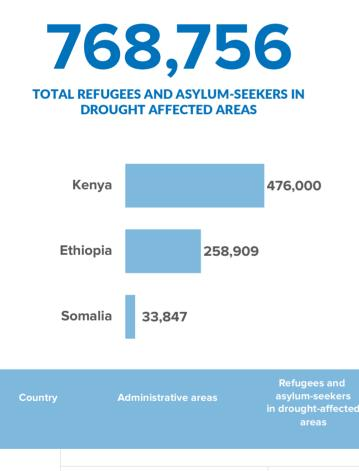
Source | Ethiopia official IDP figure (575,614) : DTM IOM, Joint Assessments, Somalia

IDPs from the UNHCR-led Protection and Return Monitoring Network (PRMN)

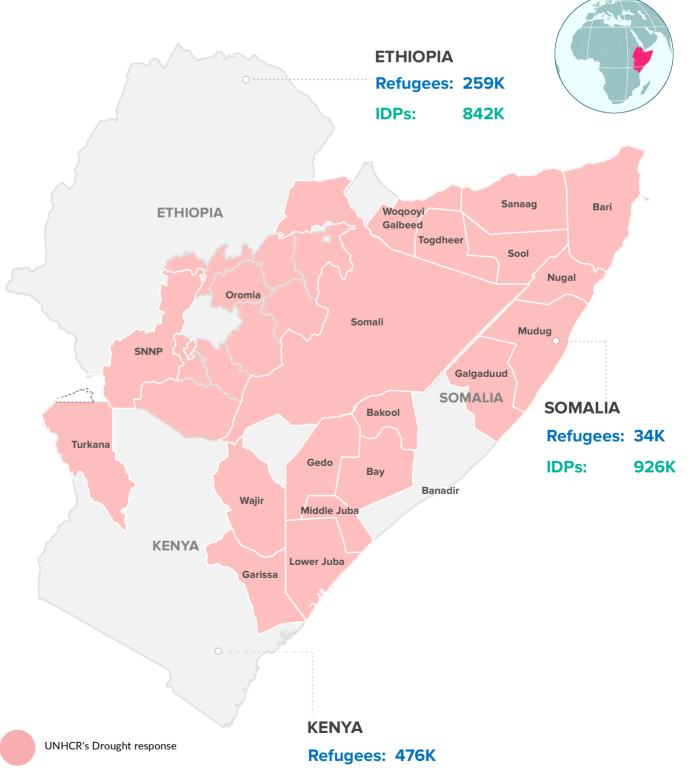
*Figure includes registered and non-registered new arrivals.

**This figure is part of more than 50,000 arrivals to the Dadaab camps in the last several years in urgent need of shelter and other services.

EXISTING DISPLACEMENTS



UNHCR'S DROUGHT RESPONSE IN ETHIOPIA, KENYA AND SOMALIA



Kenya	Garissa - (Ifo,Hagadera,Dagahaley)	233,693	
	Turkana - (Kakuma,Kalobeyei)	242,307	
	Total	476,000	
Ethiopia	Somali - (Bokolmanyo, Melkadida,	249,934	
	Kobe, Helaweyn,Buramino)	- ,	
	SNNP - (South Omo-Kangaten)	4,938	
	Oromia - (Dilo, Magado, Moyale)	4,037	
	Total	258,909	
Somalia			
	Woqooyi Galbeed	15,770	
	Bari	9,351	
	Nugal	2,904	
	Banadir	2,712	
	Mudug	1,355	
	Other	1,755	
	Total	33,847	
	Grand Total	768,756	

The boundaries and names shown and the designations used on this map do not imply official endorsement or acceptance by the United Nations.

Final boundaries between the Republic of Sudan and the Republic of South Sudan and Somalia and Ethiopia has not yet been determined. Final status of the Abyei area is not yet determined.

Creation date: 26 Oct 2022 Sources: Geographic data: UNCS. Population statistics: UNHCR Monthly Statistical Reports 30 September 2022 or latest available, IDP statistics from OCHA, IOM. Statistics should be considered provisional and subject to change. Author: UNHCR Regional Bureau for East, Horn of Africa and Great Lakes region Feedback: DIMAEHAGL@unhcr.org