

## Refugee emergency response

as of 31 July 2024

## Overall situation in the country

The humanitarian and security crisis in Mali continues to displace Malians into Mauritania, particularly into the south-eastern border region of Hodh Chargui, where Mbera refugee camp is located. This influx is exacerbating the strain on services and natural resources in a region with high levels of multi-dimensional poverty (approx. 78%) and acutely vulnerable to climate-related shocks. As the camp is saturated, the majority of new arrivals are choosing to settle in neighboring villages, requiring UNHCR to adapt its response both to needs within the camp (see below) and out of the camp (see page 2).

**261 914** total refugees and

asylum seekers

registered refugees and asylum seekers

1 1 76,776

142,383

**17 33,972**registered women

registered boys and girls

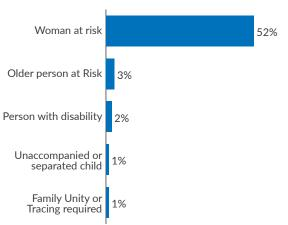
# Situation in Mbera Camp

109,457 registered refugees

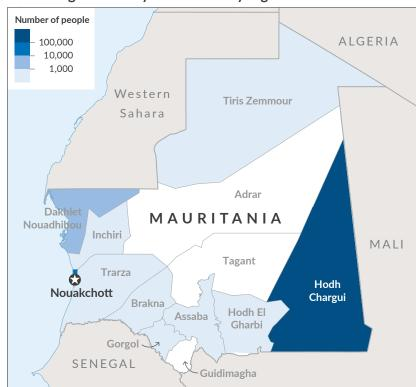
83% registered women and children



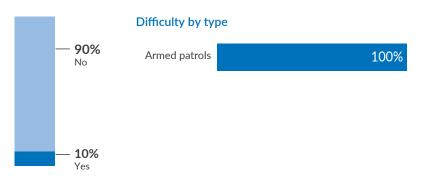
## Specific needs declared by new arrivals



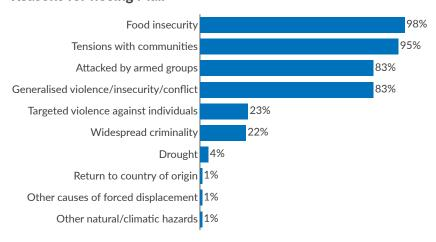
## Total refugees and asylum seekers by region



## Difficulty along the journey to reach Mauritania



## Reasons for fleeing Mali





## Out-of-camp situation in Hodh Chargui region

The out-of-camp response is part of the emergency humanitarian response for Malian refugees crossing into Hodh Chargui region. Focusing on refugees opting to settle outside Mbera refugee camp, which is already saturated, the objective is to deliver vital assistance to vulnerable displaced populations and host communities through an area-based approach. With refugees scattered across a wide geographical area, UNHCR is collecting monthly data on new arrivals through its Population Flow Monitoring in 70 villages and, with its partners and the local authorities, aims to scale up the provision of basic assistance such as food, shelter, healthcare, and WASH services.

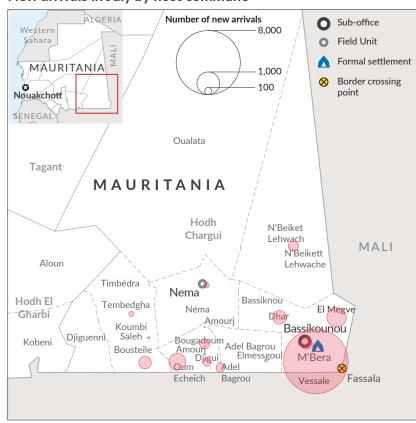
132,380 total Malian refugees

12,849 registered Malian refugees

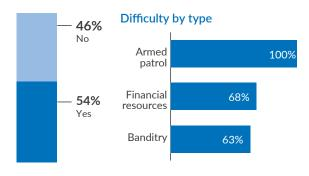
**10,665**new arrivals in July



## New arrivals in July by host commune



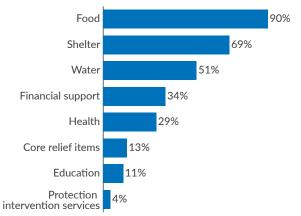
# Difficulty along the journey to reach Mauritania



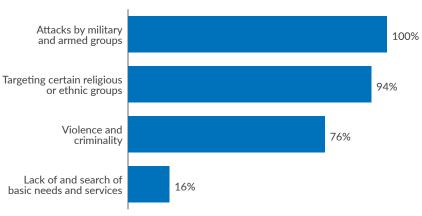
#### Region of origin (as identified by key informants)



## Main needs in host villages



## Reasons for fleeing Mali



The boundaries and names shown and the designations used on this map do not imply official endorsement or acceptance by the United Nations.