Akkar Governorate Informal Settlement Sweep Summary

For Humanitarian Use Only Production Date: 23 October 2014

4th Sweep: August 6th - October 3rd, 2014



344 Informal Settlments

4,346 A Shelters

24,802 ††† Individuals

Inactive IS since the last

New shelters identified after the 3rd sweep

1,286 Total decrease of number of individuals in IS

Less than 4 shelter 286 settlements

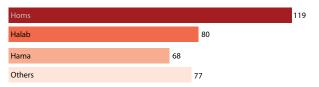
517 **A**

Shelters in < 4 settlements

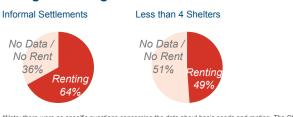
3,440 計算

Individuals

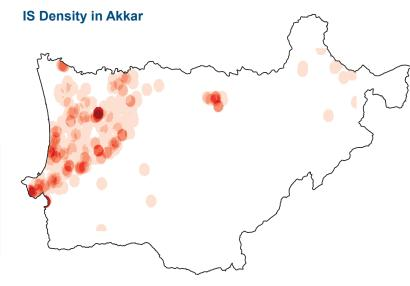
Places of Origin of Syrian Refugees

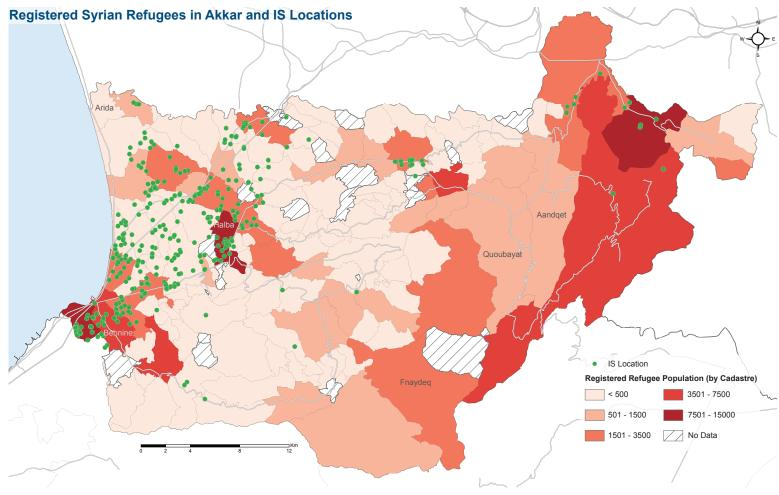


Refugee Renting* Lands



*Note: there were no specific questions concerning the data about basic needs and renting. The Shawish was given the freedom to add any comments/complaints at the end of the survey





ach agreed upon by Interagency Mapping Platform (IMAP) partners, REACH identified, geo-referenced, and collected key data on all IS in Akkar over a 9 week period. Data on IS in Akkar is updated on a continuous basis by REACH field teams who collect data on demographics, registration status, settlement leadership, landlords, date of establishment, rental costs, and place of origin Data on informal settlements is from the REACH IS Mapping Assessment (4th Sweep) conducted between August and September 2014. Informal settlements (IS) are commonly established on either rented or unauthorized public or private land on the outskirts of