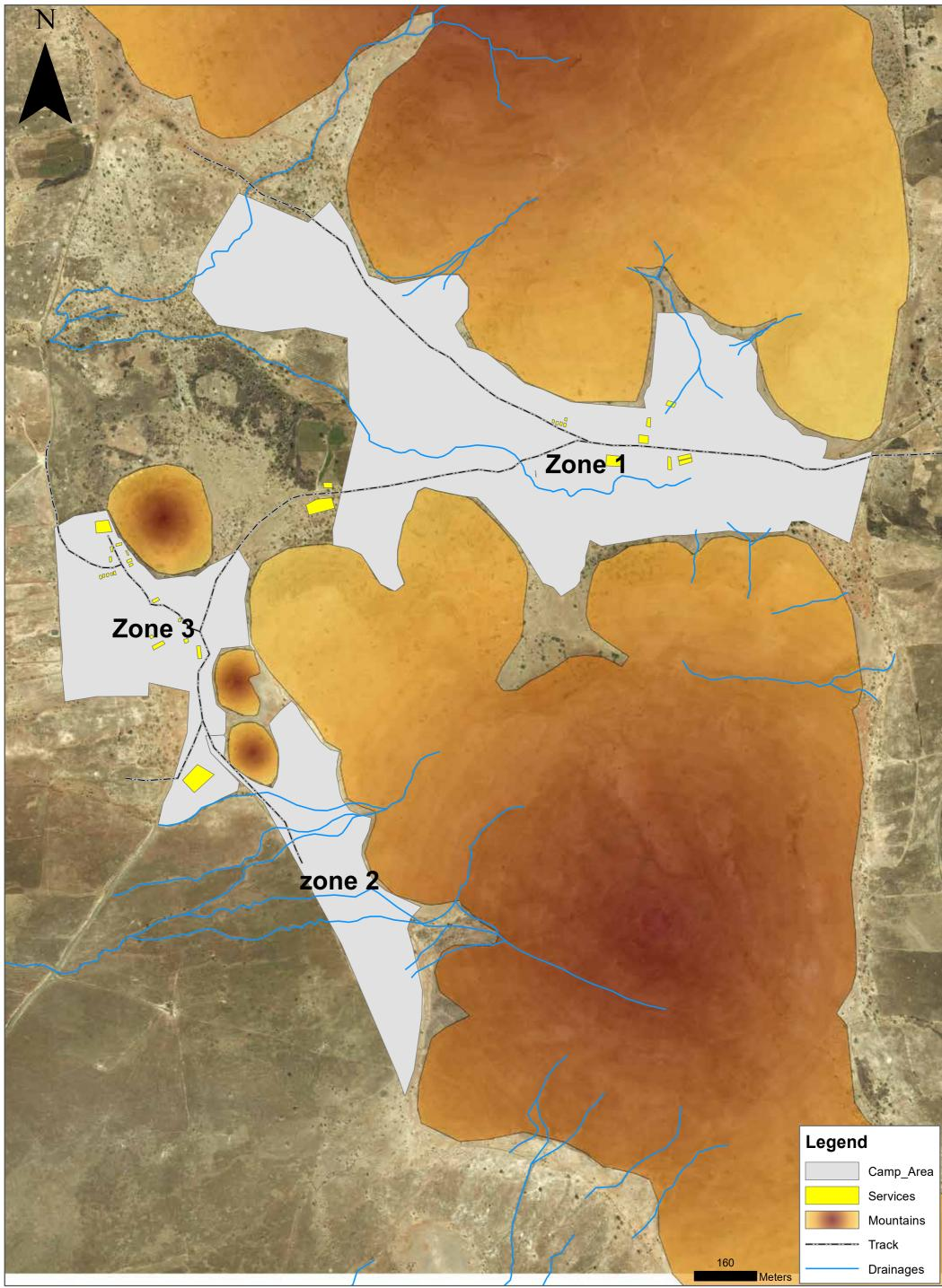
SUDAN: Eastern Sudan Um Rakuba Camp Overview Map (Tigray Situation)



As of 1 December 2020



The depiction and use of boundaries, geographic names and related data shown on maps and included in lists, tables, documents, and databases are not warranted to be error free nor do they necessarily imply official endorsement or acceptance by the United Nations.
Sources: UNHCR. Author: UNHCR Feedback: Information Management "sudkhim@unhcr.org"

SUDAN: EASTERN BORDER

Um Rakuba Camp Profile - Zone 1

as of 5 December 2020



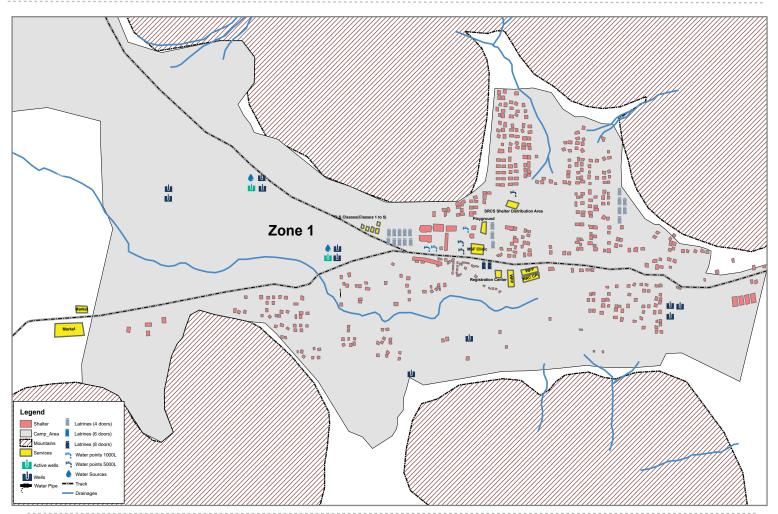
## **Sector Minimum Standards**

Indicator	Target	Result	Achievement
Average number of individuals per shelter	Max 5	Max 7	
Average camp area per person	Max 35 ms	N/A	
Person per Latrine	Max 20	66	
Presence of health facility in the camp	Yes	Yes	
% of children aged 6-17 accessing education services	100%	N/A	
	Average number of individuals per shelter Average camp area per person Person per Latrine Presence of health facility in the camp	Average number of individuals per shelterMax 5Average camp area per personMax 35 msPerson per LatrineMax 20Presence of health facility in the campYes	Average number of individuals per shelterMax 5Max 7Average camp area per personMax 35 msN/APerson per LatrineMax 2066Presence of health facility in the campYesYes

Minimum Standards Met

50-99% Minimum Standards Met 0-49%

0-49% Minimum Standards Met



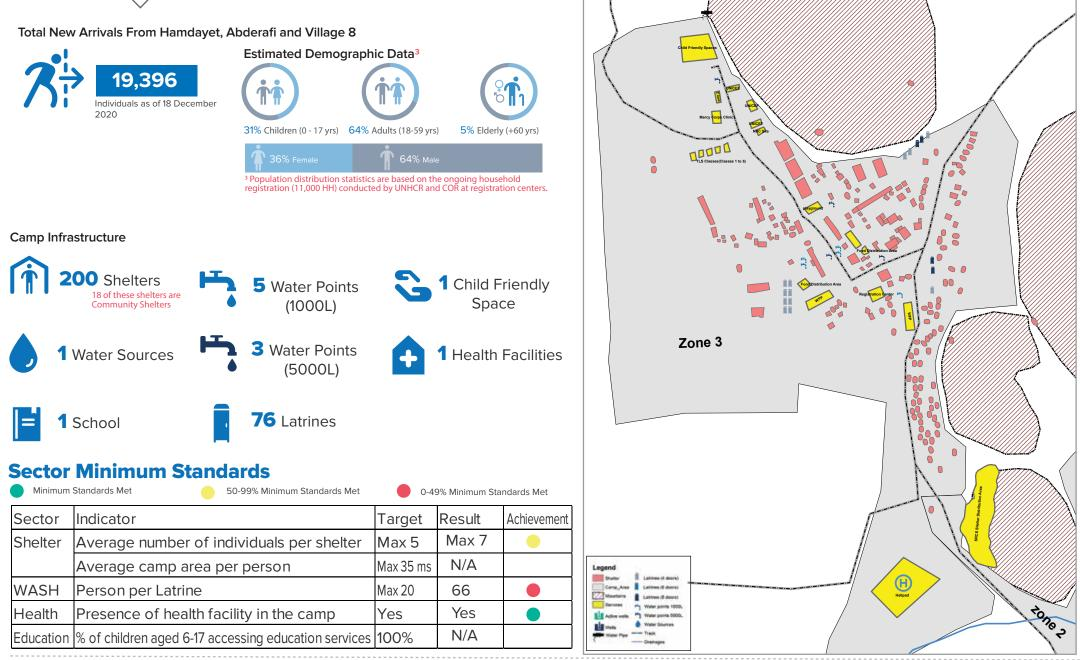
For Feedback Contact: UNHCR, Information Management Unit, SUDKHIM@unhcr.org | Refugee Consultation Forum (RCF), SUDKHRCF@unhcr.org | Sources: UNHCR, UNOSAT, CoR



## SUDAN: EASTERN BORDER

## Um Rakuba Camp Profile - Zone 3

as of 5 December 2020



For Feedback Contact: UNHCR, Information Management Unit, SUDKHIM@unhcr.org | Refugee Consultation Forum (RCF), SUDKHRCF@unhcr.org | Sources: UNHCR, UNOSAT, CoR