

Central African Republic Refugees in Sudan

to safety in Sudan.

South Darfur

as of 30 April 2022

CAR Refugees and Asylum-seekers



28.028

Individuals



343

Average Family Size

Population Distribution





Disabilities **170**

Persons with

1% of CAR registered population are persons with

Unaccompanied and Separated Children

192

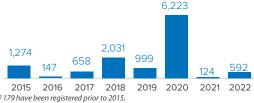
¹ Um Shalaya camp in Azum/ Central Darfu

Registration Status



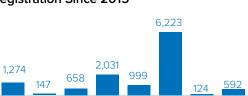


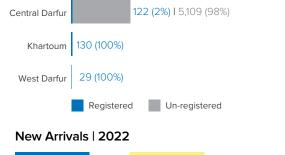




Registration Since 2015²

live out of camps





The spark of inter-communal violence in September 2019

have led refugees from Central African Republic (CAR) to flee

With more than 10,000 refugees arriving in 2020 and the

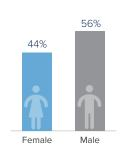
situation along the CAR-Sudan border remaining tense and

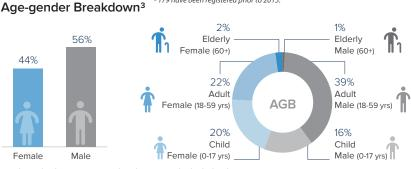
volatile, UNHCR has revised its planning figure for arrivals

CAR Refugees and Asylum-seekers Per State

11,350 (50%)

from CAR to 10,000 individuals by end of 2021.







Jan Feb Mar Apr May Jun Jul Aug Sep Oct Nov Dec

³ Population distribution statistics are based on registered individuals only.

Sources: UNHCR, Commission of Refugees (CoR)

Registrated State Locality registrated Al Radoum 5,117 (31%) 11,288 (69%) Ag Geneina South 3,042 (100%) Nyala Darfur Um Dafoug 3,191 (100%) Red Sea Nyala Mukjar 23 (100%) Umm Dukhun Mukja Central Azum 97 (100%) Northern Darfur Um Dukhun 9 Um Dafoug⊗△ River Nile Jebel Awlia 7 (100%) Al Radoum Khartoum 87 (100%) Khartoum Bahri 2 (100%) _{Kassala} Khartoum North Sharg An Neel 5 (100%) Korofan Um Durman 28 (100%) Aj Jazirah Um Bada West Darfur West Darfur Ag Geneina 29 (100%) White Nile Centra Darfui Legend West Kordofan Um Bada Refugee South South Darfur Bahri Refugee Sharg An Neel Abyei Khartoum Um Crossing

The boundaries and names shown and the designations used on this map do not imply official endorsement or acceptance by the United Nations. Abyei region: Final status of the Abyei area is not yet determined.



