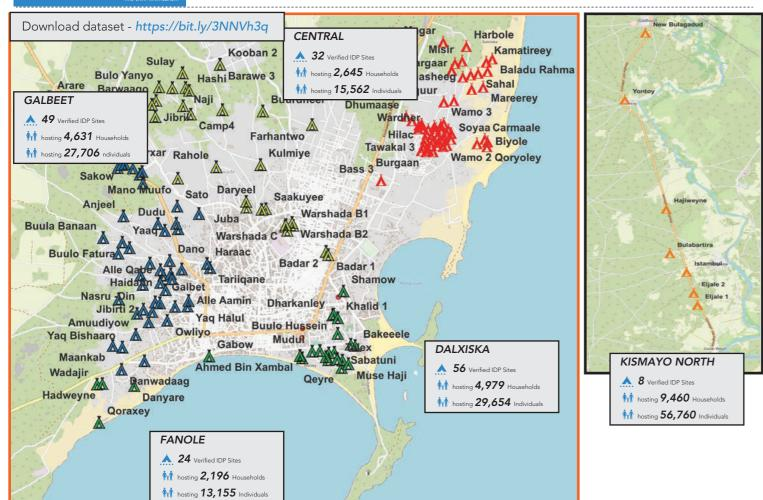
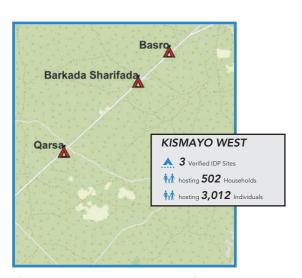


VERIFIED IDP SITES IN KISMAYO AS OF JUNE 2023

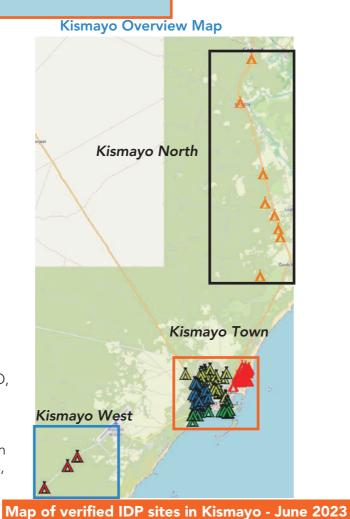




Assessment overview

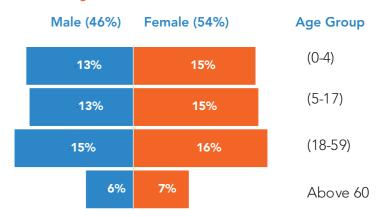
A joint IDP site verification exercise was conducted in Kismayo town and environs in May and June 2023. The operation was led by JUCRI, IOM, Alight, WRRS, SEDHURO, ACTED, DRC, MOHADM, Mercy Corps, SGJ, SEA, NRC, CARE, SADO, Save the Children and UNHCR.

171 IDP sites were identified hosting 24,413 households or 145,849 individuals. Compared to the last site verification conducted in Dec 2022, there was a decrease of 4 IDP sites, 181 Households or 161 individuals.



Demographic data of IDPs living in Kismayo





Eviction Risk Mapping

IDP sites were assessed based on their risk of eviction. Several factors were put into consideration such as IDP site tenure, type of agreements in place and whether an eviction notice has been issued recently.

32% of IDP sites have been classified as having extreme (9.41%) and high (22.94%) risk of eviction

55% of sites are landowner authorized occupancy
68% of sites have agreement in place
59% of those that have agreements have written agreements
58% of those that have agreements have agreed end dates
9% of sites have been issued with eviction notice within the last 3 months

Flood Risk Mapping

IDP sites were assessed based on their risk of flooding

47 IDP sites (28%) have been classified as extreme (always floods) and high (floods frequently)

Extreme (always floods)	High (floods frequently)	Medium (floods infrequent	tly)	Low (does not flood)	
4%	24%	26%		46%	
0	20	40	60	80	100

For more information please contact the CCCM Cluster Coordination Team

James Macharia
<macharia@unhcr.org> <aal

Ali Al-ismaeel