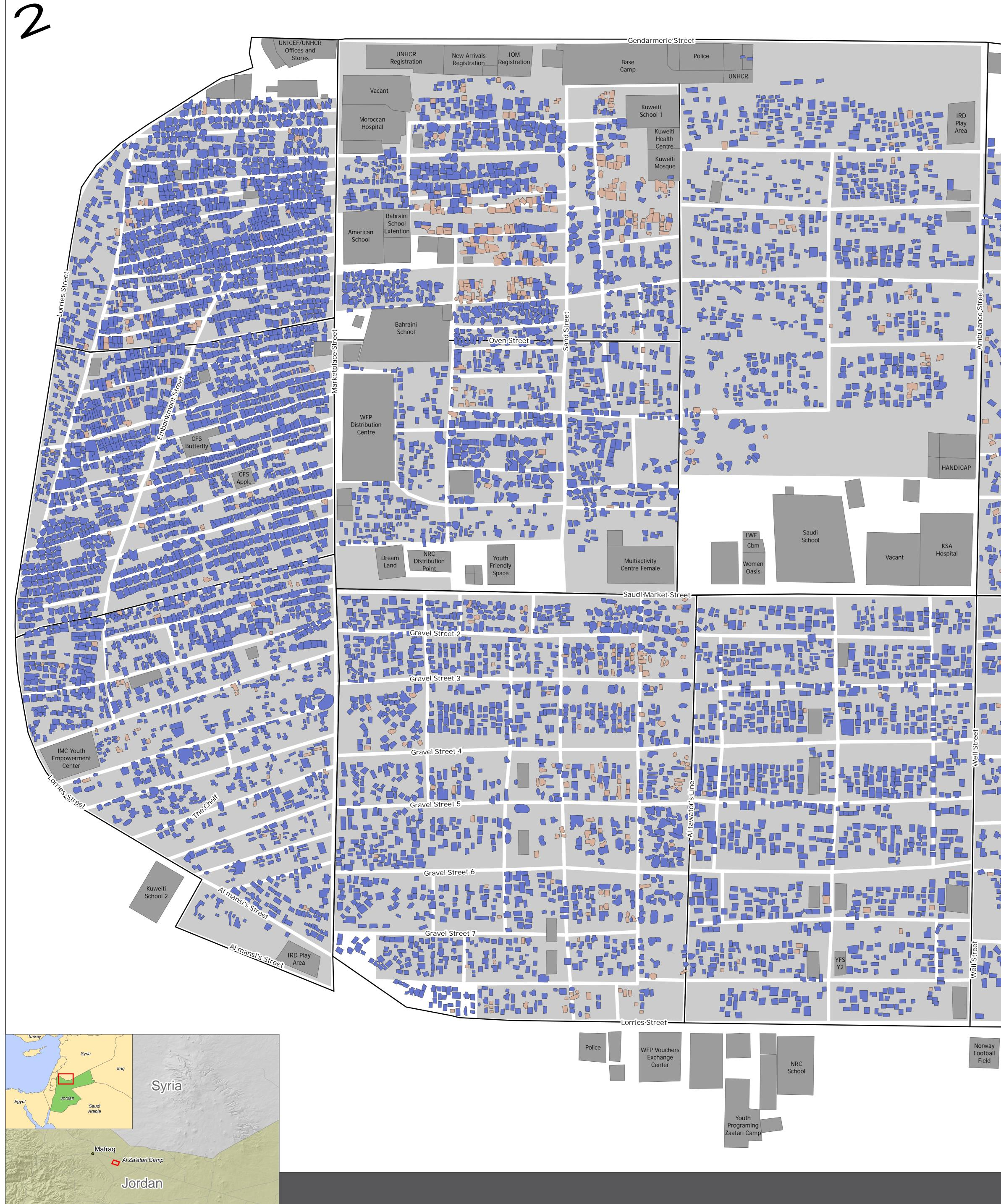


## JORDAN - Al Za'atari Camp Households possessing a source of wastewater



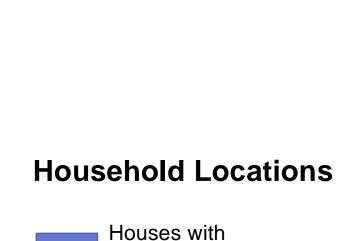
	NRC Distribution	IRD	
	compound	Play Area	Police Street
		Oxfam rehouse	
		High-Voltage-Street	
			CFS Giraffe
		New Marketplace Street Youth Friendly Space	
		age Street	
CFS	YFS Y1	High Voltage Street	
	IRD PI Area		
		Qatari	Police
		School	


For Humanitarian Relief Purposes Only **Draft Version - Work in Progress** Production Date: 1/6/2014

Borehole 2

For mo informat scan to the Open Street Map







Houses with wastewater source Houses without wastewater source

Camp Faclities



District Boundaries



Data Source: REACH

Projection: WGS 1984 UTM Zone 37N

Waste Water data collection: ACTED / REACH 24 September - 11 December 2013

Map Reference: JOR\_Zaatari\_WWA\_wastewater\_presence Contact:

reach.mena@impact-initiatives.org

Note: Data, designations and boundaries contained on this map are not warranted to be error-free and do not imply acceptance by the REACH partners, associates or donors mentioned on this map.

