## **Activity Mapping**

# of partners per

camp/settlement

(as of 28 June 2018)

### **Key figures**







#### Partner breakdown

14 International partners

21 National partners

**2**UN

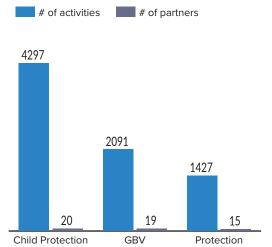
#### **Activity breakdown**

6,449
Ongoing activities

437
Completed activities

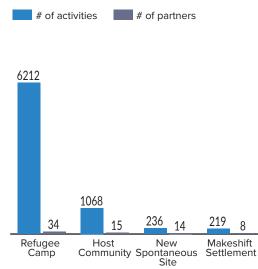
929
Planned activities

# # of activities and partners per sub-sector

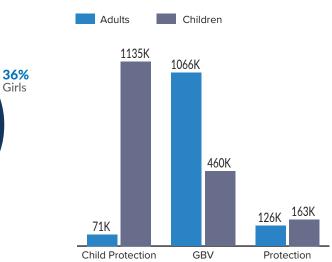


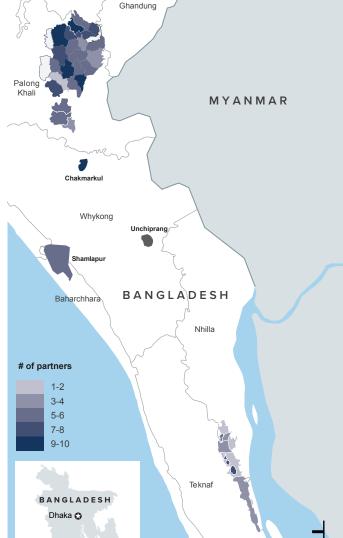
Breakdown of beneficiaries

#### # of activities and partners per site



## Age of beneficiaries per sub-sector





Raja Palong

The boundaries and names shown and the designations used on this map do not imply official endorsement or acceptance by the United Nations.

The figures in this document are based on reports submitted by partners directly implementing protection projects.

Creation date: 01 July 2018 Sources: ISCG - 4Ws, PWG 5W Matrix Feedback: bgdcoim@unhcr.org

21%

Boys

5%

Men

38%

Women