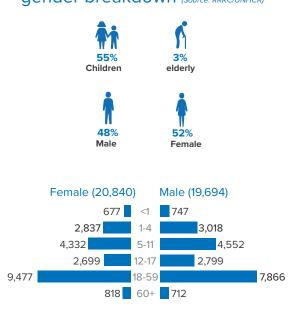


Monthly camp profile: Camp 1E

April 2019

Refugees (individuals) by age and gender breakdown (Source: RRRC/UNHCR)



Refugees (HHs) with specific

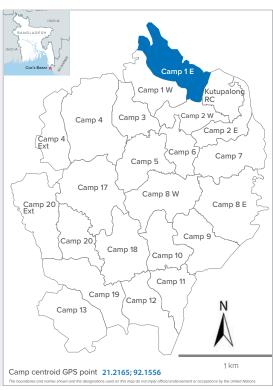
needs (Source: RRRC/UNHCR)

Families with specific needs		2,951
Single female parent	1,163	
Families with a person with disability	556	
Families with people with serious medical condition	489	
Families with older person at risk	461	
Families with older person at risk with children	326	
Families with separated children	174	
Single male parents with infants	57	
Families with unaccompanied children	45	

No. of partners' presence by sector (36)

	: Sector/Sub-sector 4Ws, I	BRAC)
	Site Management	BRAC
	Protection	TAI, HI
*	GBV	RTMI, CARE/COAST, RI, TAI, IRC
V	Child Protection	BRAC, HI, SCI, RI, CODEC, BITA
1	Shelter/NFIs	BRAC, BDRCS, Tearfund/CCDB, Tearfund/ COAST
-	WASH	BRAC, ACF, CARE/COAST, SHED, OXFAM, TdH, MUKTI, MoDMR, WVI, OBAT, Tearfund CCDB, DPHE, ICCO/ACT, COTE
Q	Nutrition	TDH, BRAC, ACF, MI/GK
*	Health	BRAC, RTMI, HI, Friendship, MI/GK
	Education	CODEC, SCI, Sesame workshop, SCI/YPSA BRAC, Plan, DAM, COAST, RISDA, COTE, MUKTI
<u>مە</u>	Food Security	WFP, BRAC
	Environment	IUCN
Ø	Assessment	HELVETAS/REACH, NPM/IOM
Nortun		NULLOD ISCC/4Wa DDDC/UNLLOD/Family C

Camp in Charge	RRRC
Shamimul Haq Pavel	
paveladmin24@gmail.com camp3rrrc@gmail.com	ı;
+880 17 1331 4757/18 4746	6803
SMS Agency	BRAC
Helen Colon Omana	
helen.colon@brac.net	
+880 18 4453 0164	
Camp area 633.5	83 sq.m
Total households	9,333
Total individuals	40,534
Population density	15
(sq.m per person)	
Children under 17 yrs.	21,661
Elephant watch towers	2
Fire points	46
Information points	3
Distribution centers (all ty	ype) 7
Police posts	0
Refugees (individuals)	3
relocated from the camp	



Site Management (SM) (Source: UNHCR/BRAC)

Camp coordination meeting	Weekly
Emergency response coordination meeting	On need basis
Presence of service monitoring agency	Yes
Feedback / complaint mechanism functioning	Yes
Safety Unit Volunteer (SUVs) functioning	Yes
No. of partners reached by CCCM trainings	0
No. of refugees committees	3

Protection (Source: Protection Sector/BRAC)

No. of child friendly spaces	20
No. of counselling centres	1
No. of mental health service centres (MHSC)	0
No. of health facility with GBV CM/PSS	0
No. of integrated community centres	0
No. of children benefitting from PSS activities	663
No. of individuals benefitting from life skills and	342
resilience programming	
No. of safe space for women and girls (SSWG)	5
No. of women led community centre (WLCC)	0

No. of women led community centre (WLCC)



April 2019

Shelter/Site Infrastructure/NFI * (Source: Shelter Sector, UNHCR, BRAC)

	(Source: Sheller Sector, On For, Bracy	
	% of HHs received upgraded shelter kits	0
	No. of HHs received tie-down kits	0
	No. of HHs received LPG assistance (Stove+Cylinder)	7,310
	No. of HHs received solar lamp	95
	No. of street lights installed	205
	No. of functioning street lights	186
	Bridge (including bamboo/culvert) construction (m.)	52
	Retaining wall construction (running m.)	2,970
	Footpath/Pathway construction (running m.)	1,519
	Drainage construction (running m.)	15,235
	Stair construction (running m.)	2,247
-	WASH (Source: UNHCR)	

VVASH (Source: UNHCR) T

No. of water points	807
No. of functional water points	564
No. of latrines	1,980
No. of functional latrines (chambers)	1,480
Nutrition	

NUTRITION (Source: Nutrition Sector, BRAC) *

-		
	No. of nutritional facilities	6
	No. of children treated with severe acute malnutrition	61

Health (Source: Health Sector, UNHCR, Protection Sector, BRAC) *

	No. of health facilities	9
	No. of children benefitted from psycho-social activities	663
•	No. of outpatients for medical consultations from the existing total health facility	28,655
	No. of Community Health Workers (CHWs)	56
	Education (Source: Education Sector, BRAC)	
	No. of learning facilities established	281
•	% of children aged 3-5 enrolled in learning spaces	28
	% of children aged 6-14 enrolled in learning spaces	33
	% of children aged 15-17 enrolled in learning spaces	1
	No. of teachers' received foundational teaching and content	548
	Food Security (Source: WFP) *	
	No. of HHs received	9,548

general food distribution/e-vouchers

Site management service monitoring

Sector	Indicator	Sector standard	February, 2019 achievement	April, 2019 achievement	
Site Manage	ement Presence of camp manager/adminis	trator Yes/No	Yes	Yes	
Protection	% of persons benefitted from comm based protection	unity 100%	159%	TBC	
Shelter	Usable area per person (sq.m)	20	12	16	
WASH	No. of persons per water point	250	50	50	
	No. of persons per latrine	20	20	20	
Health	No. of persons per health facility	6,000	4,503	4,504	
Education	% of children access to teaching & learning centre	100%	44%	58%	
Food Secur	ity % of HHs received general food distribution/e-vouchers	100%	157%	102%	

Less than 50%/minimum standard

50-80%/minimum standard

>80%/minimum standard reached

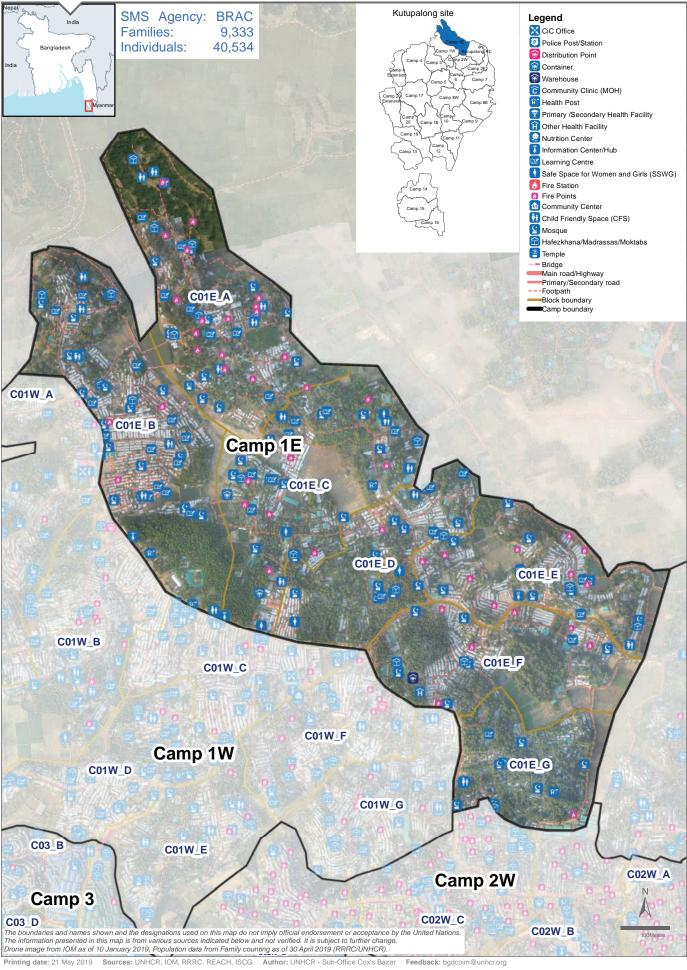
Note: TBC (To Be Confirmed)

Cumulative data as of April 2019 unless specified Next update: June 2019 Sources: UNHCR, ISCG/4Ws, RRRC/UNHCR/Family Counting, REACH, WFP, BRAC Feedback: bgdcoim@unhcr.org

* Beneficiaries presented are estimated and may vary among camps due to change in zone system to camp boundaries during 2018. All infrastructure reported are cumulative from previous year and beneficiaries reached for services are from January-April, 2019.



ROHINGYA REFUGEE EMERGENCY Reference map - Camp 1E

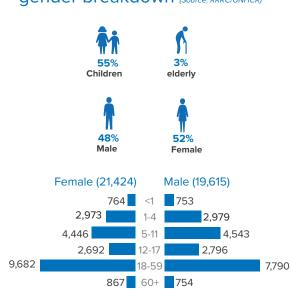




Monthly camp profile: Camp 1W

April 2019

Refugees (individuals) by age and gender breakdown (Source: RRRC/UNHCR)



Refugees (HHs) with specific needs (Source: RRRC/UNHCR)

Families with specific needs		2,773
Single female parent	1,270	
Families with older person at risk	449	
Families with people with serious medical condition	446	
Families with a person with disability	404	
Families with older person at risk with children	215	
Families with separated children	168	
Single male parents with infants	66	
Families with unaccompanied children	32	

No. of partners' presence by sector (37) Protection (Source: Protection Sector, UNHCR/BRAC)

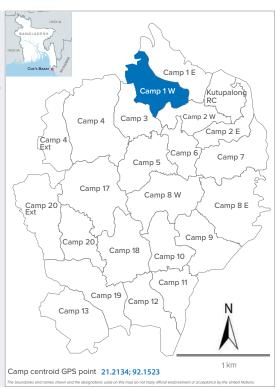
Site Management	HELVETAS/ACTED
Protection	TAI, HI
₩Î GBV	TAI, CARE/COAST, MUKTI, RI, RTMI, DCA, CPI, IRC
Child Protection	RI, BRAC, HI, SCI, CODEC, BITA
Shelter/NFIs	BRAC, CARITAS, BDRCS, Tearfund/CCDB, MUKTI
WASH	BRAC, ACF, CARE/COAST, CARITAS, SHED, OXFAM, SCI, MUKTI, NGOF, MoDMR, WA, Plan, Tearfund/CCDB, DPHE, ICCO/ACT, COTE
.ev Nutrition	TDH, ACF, BRAC
🐡 Health	GK, ACF, BRAC, HI, RTMI, CPI, HAEFA
Education	CODEC, SCI, Sesame workshop, BRAC, Plan, MUKTI, COAST, COTE
Food Security	WFP, BRAC, YPSA
v Environment	IUCN, CNRS
Assessment	HELVETAS/REACH, NPM/IOM

	paveladmin24@gmail.con camp3rrrc@gmail.com	ı;
	+880 17 1331 4757/18 4746	6803
SN	IS Agency	ACTED
Ma	riga Joffe	
	marija.joffe@acted.org	
	+880 18 8089 7567	
Can	np area 534,3	94 sq.m
Tota	al households	9,473
Tota	al individuals	41,039
	ulation density	13
· ·	m per person) dren under 17 yrs.	21,946
Elep	phant watch towers	3
Fire	points	40
Info	rmation points	2
Dist	ribution centers (all t	ype) 3
Poli	ce posts	0
	igees (individuals) cated from the camp	30

Camp in Charge

Shamimul Haq Pavel

RRRC



Site Management (SM) (Source: UNHCR/ACTED)

Camp coordination meeting	Bi-weekly
Emergency response coordination meeting	Weekly
Presence of service monitoring agency	Yes
Feedback / complaint mechanism functioning	Yes
Safety Unit Volunteer (SUVs) functioning	Yes
No. of partners reached by CCCM trainings	22
No. of refugees committees	3

No. of child friendly spaces	22
No. of counselling centres	0
No. of mental health service centres (MHSC)	1
No. of health facility with GBV CM/PSS	0
No. of integrated community centres	1
No. of children benefitting from PSS activities	912
No. of individuals benefitting from life skills and	1,004
resilience programming	
No. of safe space for women and girls (SSWG)	4
No. of women led community centre (WLCC)	0



Monthly camp profile: Camp 1W

April 2019

Shelter/Site Infrastructure/NFI * (Source: Shelter Sector, UNHCR)

_		•
	% of HHs received upgraded shelter kits	0
	No. of HHs received tie-down kits	3
	No. of HHs received LPG assistance (Stove+Cylinder)	9,456
	No. of HHs received solar lamp	47
	No. of street lights installed	115
	No. of functional street lights	29
	Bridge (including bamboo/culvert) construction (m.)	250
	Retaining wall construction (running m.)	7,360
	Footpath/Pathway construction (running m.)	1,557
	Drainage construction (running m.)	14,914
	Stair construction (running m.)	4,399

WASH (Source: UNHCR)

No. of water points	703
No. of functional water points	492
No. of latrines	1,496
No. of functional latrines (chambers)	1,099

Nutrition (Source: Nutrition Sector, ACTED) *

-		
	No. of nutritional facilities	4
	No. of children treated with severe acute malnutrition	80

Health (Source: Health Sector, UNHCR, Protection Sector) *

No. of health facilities	14
No. of children benefitted from psycho-social activities	912
No. of outpatients for medical consultations from the existing total health facility	5,305
No. of Community Health Workers (CHWs)	57
Education (Source: Education Sector)	
No. of learning facilities established	242
% of children aged 3-5 enrolled in learning spaces	17
% of children aged 6-14 enrolled in learning spaces	27
% of children aged 15-17 enrolled in learning spaces	6
No. of teachers' received foundational teaching and content	405
Food Security (Source: WFP) *	
No. of HHs received general food distribution/e-vouchers	7,559

Site management service monitoring

Sector	Indicator	Sector standard	February, 2019 achievement	April, 2019 achievement	
Site Management	Presence of camp manager/administrator	Yes/No	Yes	Yes	
Protection	% of persons benefitted from community based protection	100%	147%	ТВС	
Shelter	Usable area per person (sq.m)	20	10	13	
WASH	No. of persons per water point	250	58	58	
	No. of persons per latrine	20	27	27	
Health	No. of persons per health facility	6,000	2,931	2,931	
Education	% of children access to teaching & learning centre	100%	36%	46%	
Food Security	% of HHs received general food distribution/e-vouchers	100%	80%	80%	

Less than 50%/minimum standard

50-80%/minimum standard

>80%/minimum standard reached

Note: TBC (To Be Confirmed)

* Beneficiaries presented are estimated and may vary among camps due to change in zone system to camp boundaries during 2018 All infrastructure reported are cumulative from previous year and beneficiaries reached for services are from January-April, 2019.

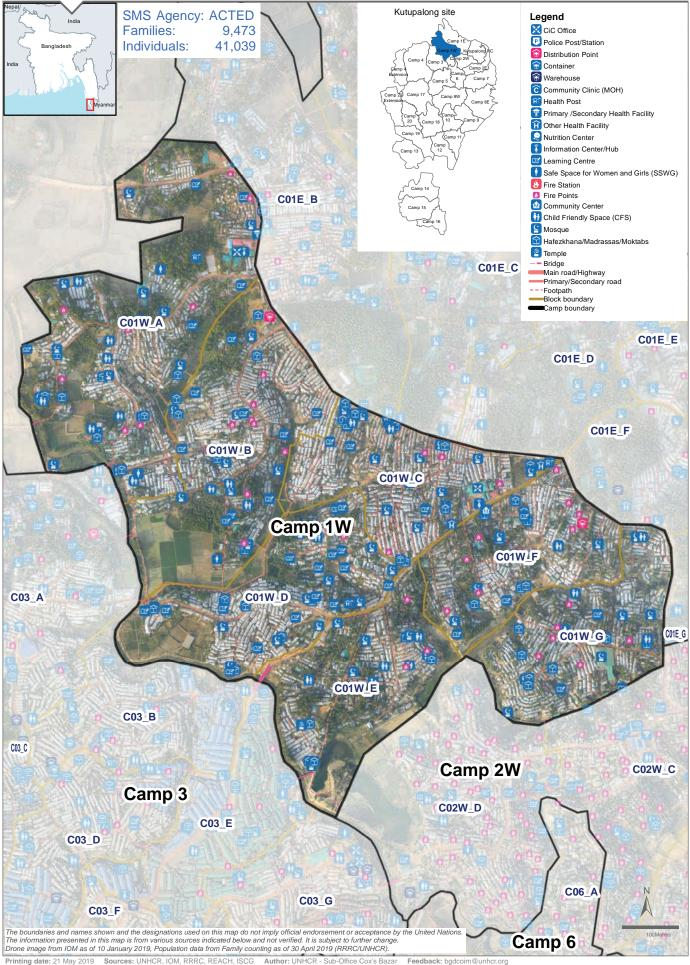
Cumulative data as of April 2019 unless specified

Next update: June 2019
Sources: UNHCR, ISCG/4Ws, RRRC/UNHCR/Family Counting, REACH, WFP, ACTED
Feedback: bgdcoim@unhcr.org



ROHINGYA REFUGEE EMERGENCY Reference map - Camp 1W

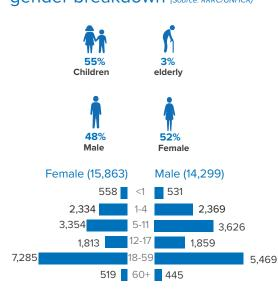
as of 30 April 2019





Monthly camp profile: Camp 2E April 2019

Refugees (individuals) by age and gender breakdown (Source: RRRC/UNHCR)



Refugees (HHs) with specific needs (Source: RRRC/UNHCR)

Families with specific needs			2,276
Single female parent		1,220	
Families with people with serious medical condition	307		
Families with a person with disability	264		
Families with older person at risk	253		
Families with older person at risk with children	207		
Families with separated children	160		
Families with unaccompanied children			
Single male parents with infants	53		

No. of partners' presence by sector (24) Protection (Source: Protection Sector, UNHCR) (Source: Sector/Sub-sector 4Ws, DRC)

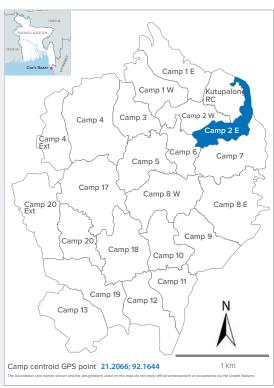
Site Manage	ment DRC (SMS)
Protection	DRC, TAI
👫 GBV	BRAC, MUKTI, TAI, RI
Child Protect	ion CODEC, BRAC, BITA, DRC
Shelter/NFIs	DRC, BDRCS
WASH	ACF, BRAC, SHED, SCI, MUKTI, MoDMR, WA, DPHE
	BRAC, SARPV, ACF
🏶 Health	BRAC, MSF, ACF
Education	CODEC, SCI, Sesame workshop, BRAC, MUKTI, COAST, COTE
Even Securit	y BRAC
Environment	IUCN
Assessment	HELVETAS/REACH, NPM/IOM, ACF, SHED/IOM

amp2e@rrrc.gov.bd	
+880 18 1935 9953	
SMS Agency	DRC
Fazlur Rahman	
🖄 fazlur.rahman@drc.ngo	
+880 18 6871 0443	
Camp area 390,8	53 sq.m
Total households	7,301
Total individuals	30,162
Population density	13
(sq.m per person)	
Children under 17 yrs.	16,444
Elephant watch towers	0
Fire points	207
Information points	2
Distribution centers (all ty	vpe) 1
Police posts	0
Refugees (individuals)	0
relocated from the camp	

Camp in Charge

Md. Rezaul Karim

RRRC



Site Management (SM) (Source: UNHCR/DRC)

Camp coordination meeting	Bi-weekly
Emergency response coordination meeting	Bi-weekly
Presence of service monitoring agency	Yes
Feedback / complaint mechanism functioning	Yes
Safety Unit Volunteer (SUVs) functioning	Yes
No. of partners reached by CCCM trainings	17
No. of refugees committees	3

No. of child friendly spaces	5
No. of counselling centres	0
No. of mental health service centres (MHSC)	0
No. of health facility with GBV CM/PSS	0
No. of integrated community centres	0
No. of children benefitting from PSS activities	173
No. of individuals benefitting from life skills and	192
resilience programming	
No. of safe space for women and girls (SSWG)	1
No. of women led community centre (WLCC)	0



Monthly camp profile: Camp 2E

April 2019

Shelter/Site Infrastructure/NFI * (Source: Shelter Sector, UNHCR, DRC)

% of HHs received upgraded shelter kits	1	
No. of HHs received tie-down kits	48	
No. of HHs received LPG assistance (Stove+Cylinder)	7,103	
No. of HHs received solar lamp	214	
No. of street lights installed	68	
No. of functional street lights	55	
Bridge (including bamboo/culvert) construction (m.)	15	
Retaining wall construction (running m.)	198	
Footpath/Pathway construction (running m.)	1,620	
Drainage construction (running m.)	3,058	
Stair construction (running m.)	1,903	

WASH (Source: UNHCR)

No. of water points	462
No. of functional water points	352
No. of latrines	889
No. of functional latrines	788

Unition (Source: Nutrition Sector, DRC) *

No. of nutritional facilities	5
No. of children treated with severe acute malnutrition	73

Health (Source: Health Sector, UNHCR, Protection Sector) *

	No. of health facilities	1
•	No. of children benefitted from psycho-social activities	173
•	No. of outpatients for medical consultations from the existing total health facility	TBC
	No. of Community Health Workers (CHWs)	51
	Education (Source: Education Sector, DRC)	
	No. of learning facilities established	90
	% of children aged 3-5 enrolled in learning spaces	11
•	% of children aged 6-14 enrolled in learning spaces	21
•	% of children aged 15-17 enrolled in learning spaces	0
•	No. of teachers' received foundational teaching and content	86
	Food Security (Source: WFP) *	
•	No. of HHs received general food distribution/e-vouchers	6,341

Site management service monitoring

Sector	Indicator	Sector standard	February, 2019 achievement	April, 2019 achievement
Site Managemen	Presence of camp manager/administrator	Yes/No	Yes	Yes
Protection	% of persons benefitted from community based protection	100%	69%	ТВС
Shelter	Usable area per person (sq.m)	20	10	13
WASH	No. of persons per water point	250	65	65
	No. of persons per latrine	20	34	34
Health	No. of persons per health facility	6,000	30,162	30,162
Education	% of children access to teaching & learning centre	100%	29%	29%
Food Security	% of HHs received general food distribution/e-vouchers	100%	81%	87%

Less than 50%/minimum standard

50-80%/minimum standard

>80%/minimum standard reached

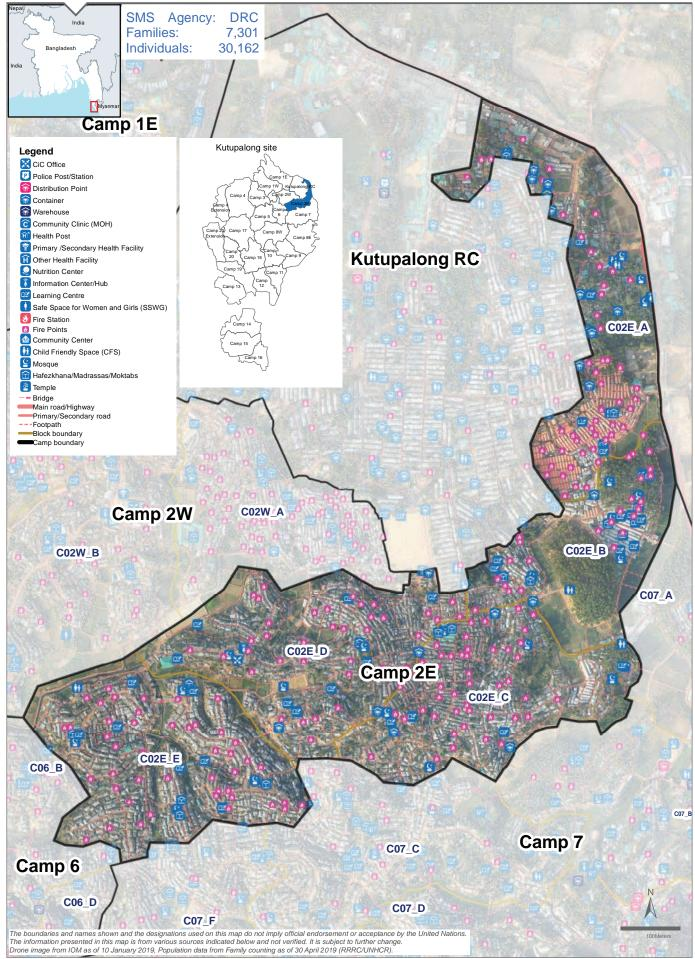
Note: TBC (To Be Confirmed)

Cumulative data as of April 2019 unless specified

★ Beneficiaries presented are estimated and may vary among camps due to change in zone system to camp boundaries during 2018. All infrastructure reported are cumulative from previous year and beneficiaries reached for services are from January-April, 2019.



ROHINGYA REFUGEE EMERGENCY Reference map - Camp 2E as of 30 April 2019

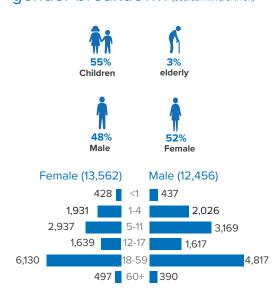


Printing date: 21 May 2019 Sources: UNHCR, IOM, RRRC, REACH, ISCG Author: UNHCR - Sub-Office Cox's Bazar Feedback: bgdcoim@unhcr.org



Monthly camp profile: Camp 2W April 2019

Refugees (individuals) by age and gender breakdown (Source: RRRC/UNHCR)



Refugees (HHs) with specific

needs (Source: RRRC/UNHCR)

Families with specific needs			1,753
Single female parent		810	
Families with a person with disability	287		
Families with people with serious medical condition	266		
Families with older person at risk	240		
Families with older person at risk with children	115		
Families with separated children	109		
Single male parents with infants	59		
Families with unaccompanied children	17		

No. of partners' presence by sector (28) Protection (Source: Protection Sector, UNHCR)

(Source: Sector/Sub-sector 4Ws, DRC)

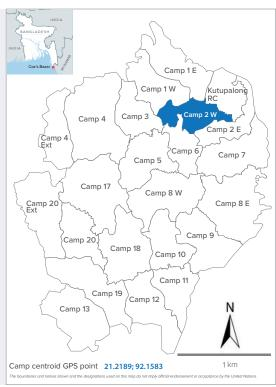
Site Management	DRC (SMS)
Protection	DRC, TAI
🗰 GBV	BRAC, TAI, MUKTI, IRC, RI
Child Protection	CODEC, BRAC, BITA, IRC, DRC
Shelter/NFIs	DRC, BDRCS
WASH	ACF, BRAC, SHED, MUKTI, MoDMR, WA, DPHE, ICCO/ACT, HYSAWA
	ACF, BRAC
📸 Health	GK, ACF, BRAC, RTMI, IRC
Education	CODEC, SCI, Sesame workshop, MUKTI, COAST, COTE
Food Security	BRAC, WFP
Environment	IUCN, CNRS
Assessment	HELVETAS/REACH, NPM/IOM, SHED/IOM, ACF

•		
🖄 camp2rrrc@gmail.com		
+880 18 1935 9953		
SMS Agency	DRC	
Md. Salahuddin		
🖄 md.salahuddin@drc.ngo		
+880 17 2215 2417		
Camp area 391,8	61 sq.m	
Total households	5,969	
Total individuals	26,018	
Population density	15	
(sq.m per person)		
Children under 17 yrs.	14,184	
Elephant watch towers	0	
Fire points	213	
Information points	3	
Distribution centers (all ty	rpe) <mark>6</mark>	
Police posts	0	
Refugees (individuals)	5	
relocated from the camp		

Camp in Charge

Md. Rezaul Karim

RRRC



Site Management (SM) (Source: UNHCR/DRC)

Camp coordination meeting	Fortnightly
Emergency response coordination meeting	once/month
Presence of service monitoring agency	Yes
Feedback / complaint mechanism functioning	Yes
Safety Unit Volunteer (SUVs) functioning	Yes
No. of partners reached by CCCM trainings	41
No. of refugees committees	4

No. of child friendly spaces	4
No. of counselling centres	0
No. of mental health service centres (MHSC)	1
No. of health facility with GBV CM/PSS	0
No. of integrated community centres	1
No. of children benefitting from PSS activities	228
No. of individuals benefitting from life skills and	139
resilience programming	
No. of safe space for women and girls (SSWG)	2
No. of women led community centre (WLCC)	1



April 2019

Shelter/Site Infrastructure/NFI * (Source: Shelter Sector, UNHCR)

% of HHs received upgraded shelter kits	2	
No. of HHs received tie-down kits	49	
No. of HHs received LPG assistance (Stove+Cylinder)	5,720	
No. of HHs received solar lamp	4	
No. of street lights installed	62	
No. of functional street lights	42	
Bridge (including bamboo/culvert) construction (m.)	58	
Retaining wall construction (running m.)	766	
Road construction (Footpath/Pathway) (m.)	1,519	
Drainage construction (m.)	5,323	
Stair construction (m.)	2,246	

WASH (Source: UNHCR)

No. of water points		414
No. of functional water points	2	299
No. of latrines	9	942
No. of functional latrines (chambers)	7	795
Nutrition (Source: Nutrition Sector, DRC)	*	
No. of nutritional facilities		2

No. of nutritional facilities	2
No. of children treated with severe acute malnutrition	41

Health (Source: Health Sector, UNHCR, Protection Sector, DRC) *

	No. of health facilities	9
	No. of children benefitted from psycho-social activities	228
	No. of outpatients for medical consultations from the existing total health facility	3,459
	No. of Community Health Workers (CHWs)	38
	Education (Source: Education Sector, DRC)	
	No. of learning facilities established	88
•	% of children aged 3-5 enrolled in learning spaces	7
	% of children aged 6-14 enrolled in learning spaces	33
	% of children aged 15-17 enrolled in learning spaces	1
	No. of teachers' received foundational teaching and content	102
	Food Security (Source: WFP) *	
	No. of HHs received general food distribution/e-vouchers	5,934

Site management service monitoring

Sector	Indicator	Sector standard	February,2019 achievement	April,2019 achievement	
Site Manage	ment Presence of camp manager/administra	ator Yes/No	Yes	Yes	
Protection	% of persons benefitted from commun based protection	ity 100 %	200%	TBC	
Shelter	Usable area per person (sq.m)	20	11	15	
WASH	No. of persons per water point	250	62	63	
	No. of persons per latrine	20	27	28	
Health	No. of persons per health facility	6,000	2,889	2,891	
Education	% of children access to teaching & learning centre	100%	43%	45%	
Food Securit	y % of HHs received general food distribution/e-vouchers	100%	112%	99%	

Less than 50%/minimum standard

50-80%/minimum standard

>80%/minimum standard reached

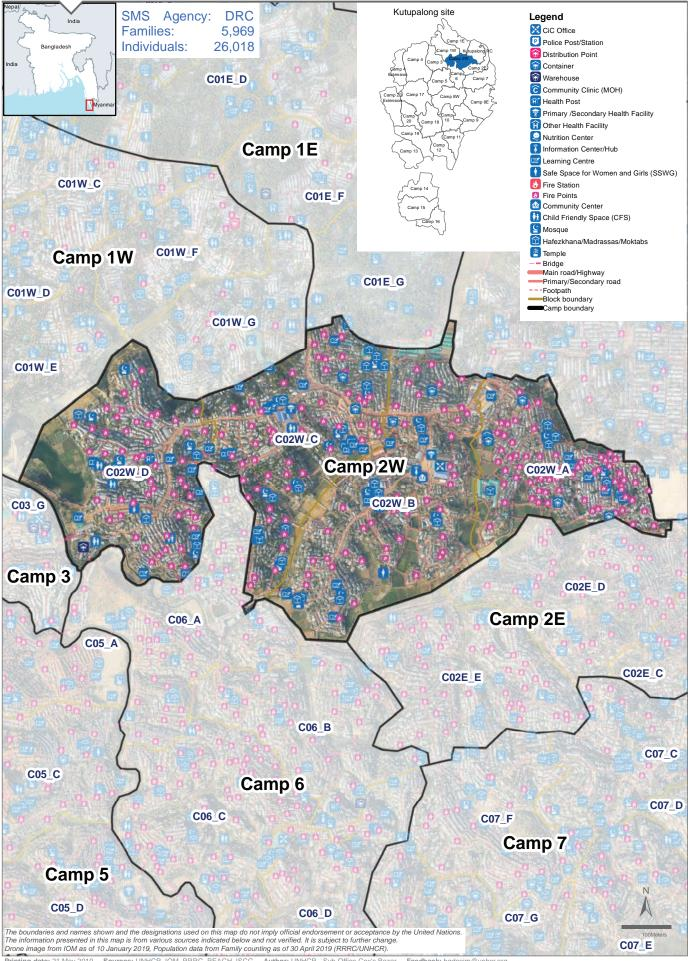
Note: TBC (To Be Confirmed)

* Beneficiaries presented are estimated and may vary among camps due to change in zone system to camp boundaries during 2018. All infrastructure reported are cumulative from previous year and beneficiaries reached for services are from January-April, 2019.

Cumulative data as of April 2019 unless specified
All infrastructure reported are cumulative from previous year and beneficiaries reached for services are from January-April
Next update: June 2019 Sources: UNHCR, ISCG/4Ws, RRRC/UNHCR/Family Counting, REACH, WFP, DRC Feedback: bgdcoim@unhcr.org



ROHINGYA REFUGEE EMERGENCY **Reference map - Camp 2W** as of 30 April 2019

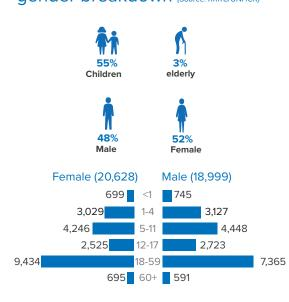




Monthly camp profile: Camp 3

April 2019

Refugees (individuals) by age and gender breakdown (Source: RRRC/UNHCR)



Refugees (HHs) with specific needs (Source: RRRC/UNHCR)

Families with specific needs		2,685
Single female parent	1,425	
Families with a person with disability	374	
Families with older person at risk	367	
Families with people with serious medical condition	319	
Families with older person at risk with children	288	
Families with separated children	200	
Single male parents with infants	64	
Families with unaccompanied children	61	

No. of partners' presence by sector (34) Protection (Source: Protection Sector, UNHCR/ACTED)

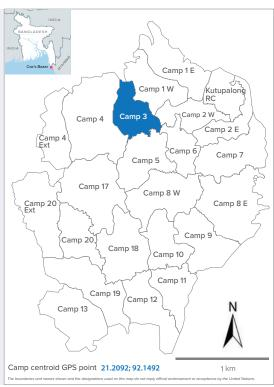
(Source: Sector/Sub-sector 4Ws, ACTED)

-		
1	Site Management	HELVETAS/ACTED (SMS)
	Protection	BNWLA, BRAC, HI
*1	GBV	BNWLA, BRAC, RI, RTMI, OXFAM, TAI
Ŵ	Child Protection	RI, BRAC, HI, BITA, SCI
	Shelter/NFIs	BRAC, CARITAS, BDRCS
-	WASH	OXFAM, ACF, BRAC, CARITAS, SCI, NGOF, WVI, MUKTI, MoDMR, WA, Plan, OBAT, DPHE
	Nutrition	ACF, TDH, BRAC, SARPV, WC
	Health	RI, RTMI, ACF, BRAC, HI, PHD, Friendship
	Education	CODEC, SCI, Sesame workshop, BRAC, Plan, MUKTI, DAM
2	Food Security	OXFAM, YPSA
N.C.	Environment	IUCN, CNRS
Ø	Assessment	HELVETAS/REACH, NPM/IOM

camp3rrrc@gmail.com			
+880 17 1331 4757/18 4746 68	03		
SMS Agency AC	CTED		
Rahul Doddi			
🖄 rahul.doddi@acted.org			
+880 18 5120 1369			
Camp area 453,561	sq.m		
Total households	9,195		
Total individuals 39	9,627		
Population density	11		
(sq.m per person)			
Children under 17 yrs. 2	1,542		
Elephant watch towers	1		
Fire points	58		
Information points	2		
Distribution centers (all type	e) 3		
Police posts	1		
Refugees (individuals) relocated from the camp	869		

Camp in Charge

Shamimul Haq Pavel naveladmin24@amail.co RRRC



Site Management (SM) (Source: UNHCR/ACTED)

Camp coordination meeting	weekly
Emergency response coordination meeting	Bi-weekly
Presence of service monitoring agency	Yes
Feedback / complaint mechanism functioning	Yes
Safety Unit Volunteer (SUVs) functioning	Yes
No. of partners reached by CCCM trainings	2
No. of refugees committees	3

No. of child friendly spaces	33
No. of counselling centres	0
No. of mental health service centres (MHSC)	1
No. of health facility with GBV CM/PSS	0
No. of integrated community centres	1
No. of children benefitting from PSS activities	832
No. of individuals benefitting from life skills and	503
resilience programming	
No. of safe space for women and girls (SSWG)	5
No. of women led community centre (WLCC)	0



Monthly camp profile: Camp 3

April 2019

11

Shelter/Site Infrastructure/NFI *

(Source: Shelter Sector, UNHCR)	
% of HHs received upgraded shelter kits	0
No. of HHs received tie-down kits	1
No. of HHs received LPG assistance (Stove+Cylinder)	4,972
No. of HHs received solar lamp	15
No. of street lights installed	505
No. of functional street lights	147
Bridge (including bamboo/culvert) construction (m.)	361
Retaining wall construction (running m.)	3,400
Footpath/Pathway construction (running m.)	918
Drainage construction (running m.)	8,890
Stair construction (running m.)	3,040

WASH (Source: UNHCR)

No. of water points	779
No. of functional water points	587
No. of latrines	2,171
No. of functional latrines (chambers)	1,645

Nutrition (Source: Nutrition Sector, ACTED)

0		
	No. of nutritional facilities	4
	No. of children treated with severe acute malnutrition	124

Health (Source: Health Sector, UNHCR, Protection Sector)*

No. of health facilities

ſ

 No. of children benefitted from psy activities 	vcho-social 832
 No. of outpatients for medical cons from the existing total health facilit 	
No. of Community Health Workers	(CHWs) 52
	Sector)
No. of learning facilities establishe	d 274
% of children aged 3-5 enrolled in learning spaces	15
% of children aged 6-14 enrolled in learning spaces	23
% of children aged 15-17 enrolled in learning spaces	n O
 No. of teachers' received foundation teaching and content 	onal 577
	WFP) *

No. of HHs received general food distribution/e-vouchers

Site management service monitoring

Sector	Indicator	Sector standard	February, 2019 achievement	April, 2019 achievement
Site Management	Presence of camp manager/administrator	Yes/No	Yes	Yes
Protection	% of persons benefitted from community based protection	100%	92%	ТВС
Shelter	Usable area per person (sq.m)	20	10	11 🥚
WASH	No. of persons per water point	250	51	51
	No. of persons per latrine	20	18	18
Health	No. of persons per health facility	6,000	3,603	3,602
Education	% of children access to teaching & learning centre	100%	34%	36%
Food Security	% of HHs received general food distribution/e-vouchers	100%	90%	87%

Less than 50%/minimum standard

50-80%/minimum standard

>80%/minimum standard reached

Note: TBC (To Be Confirmed)

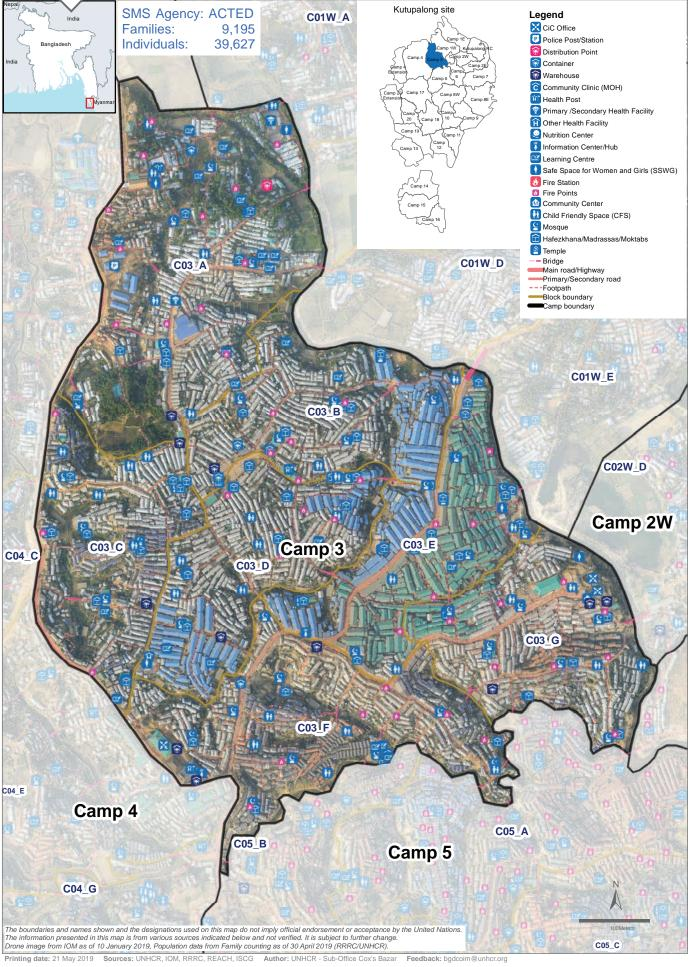
*Beneficiaries presented are estimated and may vary among camps due to change in zone system to camp boundaries during 2018. All infrastructure reported are cumulative from previous year and beneficiaries reached for services are from January-April, 2019.

Cumulative data as of April 2019 unless specified
All infrastructure reported are cumulative from previous year and beneficiaries reached for services are from January-April, 2
Next update: June 2019 Sources: UNHCR, ISCG/4Ws, RRRC/UNHCR/Family Counting, REACH, WFP, ACTED Feedback: bgdcoim@unhcr.org



ROHINGYA REFUGEE EMERGENCY **Reference map - Camp 3**

as of 30 April 2019



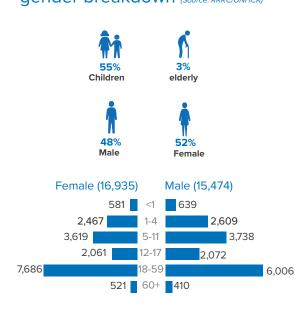
Feedback: bgdcoim@unhcr.org



Monthly camp profile: Camp 4

April 2019

Refugees (individuals) by age and gender breakdown (Source: RRRC/UNHCR)



Refugees (HHs) with specific

needs (Source: RRRC/UNHCR)

Families with specific needs			2,590
Single female parent		1,504	
Families with older person at risk	301		
Families with people with serious medical condition	294		
Families with separated children	247		
Families with older person at risk with children	205		
Families with a person with disability	203		
Single male parents with infants	101		
Families with unaccompanied children	91		

No. of partners' presence by sector (43) Protection (Source: Protection Sector, UNHCR/ACTED) (Source: Sector/Sub-sector 4Ws, ACTED)

Site Managemen	nt HELVETAS/ACTED (SMS)
Protection	BNWLA, BRAC, HI, OXFAM
GBV	BNWLA, BRAC, RTMI, DCA, PULSE, OXFAM, MUKTI, TAI, IRC, AAB, GNB
Child Protection	SCI, TDH, HI, CODEC, BITA,TdH
Shelter/NFIs	CARITAS, OXFAM, BDRCS, BRAC, APCD
WASH	OXFAM, ACF, BRAC, CARITAS, SCI, MUKTI, NGOF, WVI, MoDMR, OBAT, MSF, DPHE, SKB
	SCI, TDH, ACF, SARPV
tealth	GK, RTMI, ACF, BRAC, HI, SCI, PHD, OBAT,
w .	QRC/BDRCS, HF
Education	QRC/BDRCS, HF CODEC, SCI, Sesame workshop, SCI/YPSA, DAM, MUKTI, OBAT/Prantic, COTE
Education Food Security	CODEC, SCI, Sesame workshop, SCI/YPSA,
	CODEC, SCI, Sesame workshop, SCI/YPSA, DAM, MUKTI, OBAT/Prantic, COTE

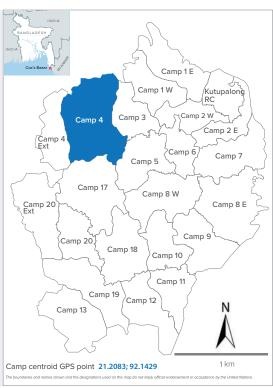
+880 17 1331 4757/18 474	46 6803	
SMS Agency	ACTED	
Kathryn Newberg		
kathryn.newberg@actea	l.org	
+880 16 4815 4819		
•••••	••••••	
Camp area 1,155	,140 sq.m	
Total households	7,950	
Total individuals	32,409	
Population density 36		
(sq.m per person)		
Children under 17 yrs.	17,786	
Elephant watch towers	6	
Fire points	7	
Information points	8	
Distribution centers (all	type) 7	
Police posts	0	
Refugees (individuals)	0	
relocated from the camp	C	

Camp in Charge

Shamimul Haq Pavel

paveladmin24@gmail.com; camp3rrrc@gmail.com

RRRC



Site Management (SM) (Source: UNHCR/ACTED)

Camp coordination meeting	Bi-weekly
Emergency response coordination meeting	Bi-weekly
Presence of service monitoring agency	Yes
Feedback / complaint mechanism functioning	Yes
Safety Unit Volunteer (SUVs) functioning	Yes
No. of partners reached by CCCM trainings	1
No. of refugees committees	3

No. of child friendly spaces	57
No. of counselling centres	2
No. of mental health service centres (MHSC)	1
No. of health facility with GBV CM/PSS	0
No. of integrated community centres	1
No. of children benefitting from PSS activities	4,446
No. of individuals benefitting from life skills and	2,369
resilience programming	
No. of safe space for women and girls (SSWG)	9
No. of women led community centre (WLCC)	0



April 2019

7,131

Shelter/Site Infrastructure/NFI * (Source: Shelter Sector, UNHCR)

% of HHs received upgraded shelter kits	1	
No. of HHs received tie-down kits	0	
No. of HHs received LPG assistance (Stove+Cylinder)	1,443	
No. of HHs received solar lamp	171	
No. of street lights installed	577	
No. of functional street lights	130	
Bridge (including bamboo/culvert) construction (m.)	568	
Retaining wall construction (running m.)	45,872	
Footpath/Pathway construction (running m.)	9,505	
Drainage construction (running m.)	35,454	
Stair construction (running m.)	10,864	

WASH (Source: UNHCR)

malnutrition

	No. of water points	919
	No. of functional water points	677
	No. of latrines	2,447
	No. of functional latrines (chambers)	1,991
C	Nutrition (Source: Nutrition Sector, ACTED) *	
	No. of nutritional facilities	4
	No. of children treated with severe acute	95

Health (Source: Health Sector, UNHCR, Protection Sector) *

	No. of health facilities	11
	No. of children benefitted from psycho-social activities	4,446
	No. of outpatients for medical consultations from the existing total health facility	5,934
	No. of Community Health Workers (CHWs)	123
	Education (Source: Education Sector)	
	No. of learning facilities established	357
•	% of children aged 3-5 enrolled in learning spaces	31
	% of children aged 6-14 enrolled in learning spaces	45
	% of children aged 15-17 enrolled in learning spaces	3
•	No. of teachers' received foundational teaching and content	214
	Food Security (Source: WFP) *	

No. of HHs received general food distribution/e-vouchers

Site management service monitoring

Sector	Indicator	Sector standard	February, 2019 achievement	April, 2019 achievement
Site Management	Presence of camp manager/administrator	Yes/No	Yes	Yes
Protection	% of persons benefitted from community based protection	100%	89%	ТВС
Shelter	Usable area per person (sq.m)	20	26	36
WASH	No. of persons per water point	250	35	35
	No. of persons per latrine	20	13	13
Health	No. of persons per health facility	6,000	2,945	2,946
Education	% of children access to teaching & learning centre	100%	57%	74%
Food Security	% of HHs received general food distribution/e-vouchers	100%	90%	90%

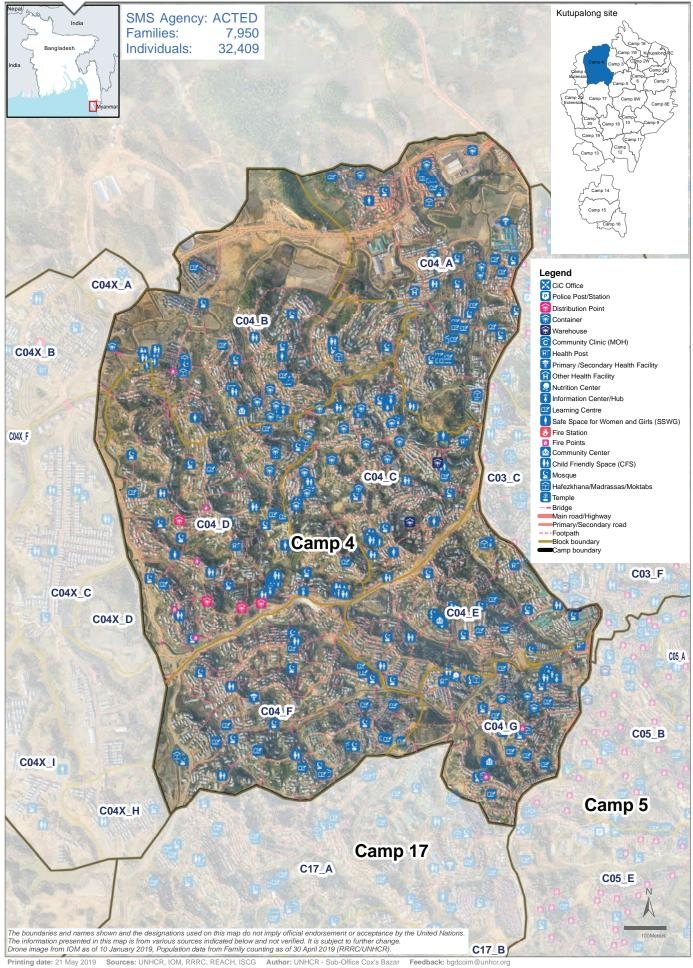
Less than 50%/minimum standard _____ 50-80%/minimum standard

>80%/minimum standard reached

Note: TBC (To Be Confirmed) * Beneficiaries presented are estimated and may vary among camps due to change in zone system to camp boundaries during 2018. Cumulative data as of April 2019 unless specified All infrastructure reported are cumulative from previous year and beneficiaries reached for services are from January-April, 2019. Next update: June 2019 Sources: UNHCR, ISCG/4Ws, RRRC/UNHCR/Family Counting, REACH, WFP, ACTED Feedback: bgdcoim@unhcr.org



ROHINGYA REFUGEE EMERGENCY Reference map - Camp 4 as of 30 April 2019

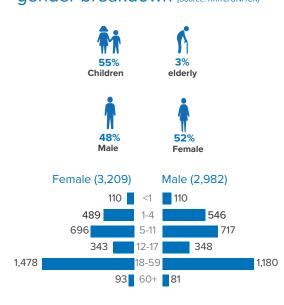




BANGLADESH REFUGEE EMERGENCY Monthly camp profile: Camp 4 Extension

April 2019

Refugees (individuals) by age and gender breakdown (Source: RRRC/UNHCR)



Refugees (HHs) with specific

needs (Source: RRRC/UNHCR)

Families with specific needs	
Single female parent	191
Families with a person with disability	54
Families with people with serious medical condition	48
Families with older person at risk	39
Families with older person at risk with children	35
Families with separated children	22
Single male parents with infants	15
Families with unaccompanied children	13

No. of partners' presence by sector (17) (Source: Sector/Sub-sector 4Ws, ACTED)

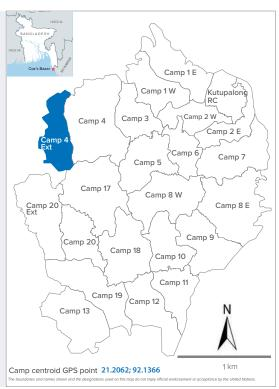
M	Site Management	HELVETAS/ACTED (SMS)
	Protection	BRAC, CARITAS
*1	GBV	BRAC, DCA
	Shelter/NFIs	BRAC, CARITAS, BDRCS
=	WASH	BRAC, IFRC/BDRCS, OXFAM, NGOF
Q	Nutrition	ACF
*	Health	GK, BRAC
	Education	BRAC, SCI, Sesame Street
ک	Food Security	OXFAM, SCI
	Environment	IUCN
þ	Assessment	HELVETAS/REACH, NPM/IOM

Camp in Charge
Shamimul Haq Pavel

RRRC

	paveladmin24@gmail.com; camp3rrrc@gmail.com		
	+880 17 1331 475	7/18 4746	6803
SM	IS Agency		ACTED
Lav	vcence Trey		
	lawrence.trey-joi	hnson@ac	ted.org
	+880 18 8089 75	567	
Carr	ıp area	497,4	76 sq.m
Tota	l households		1,496
Tota	Total individuals 6,191		
	ulation densit n per person)	У	80
· ·	dren under 17	VIC	3.359
		,	5,555
Elep	hant watch to	wers	7
Fire	points		0
Info	rmation points	6	1
Dist	ribution cente	rs (all ty	vpe) 4
Polic	ce posts		0
	gees (individu cated from the	'	0

406



Site Management (SM) (Source: UNHCR/ACTED)

Camp coordination meeting	Bi-weekly
Emergency response coordination meeting	Bi-weekly
Presence of service monitoring agency	Yes
Feedback / complaint mechanism functioning	Yes
Safety Unit Volunteer (SUVs) functioning	Yes
No. of partners reached by CCCM trainings	2
No. of refugees committees	2

Protection (Source: Protection Sector, UNHCR/ACTED)

No. of child friendly spaces	12
No. of counselling centres	0
No. of mental health service centres (MHSC)	0
No. of health facility with GBV CM/PSS	0
No. of integrated community centres	0
No. of children benefitting from PSS activities	0
No. of individuals benefitting from life skills and	0
resilience programming	
No. of safe space for women and girls (SSWG)	2
No. of women led community centre (WLCC)	0



Monthly camp profile: Camp 4 Extension

April 2019

1,321

Shelter/Site Infrastructure/NFI * (Source: Shelter Sector, UNHCR, ACTED)

% of HHs received upgraded shelter kits	0
No. of HHs received tie-down kits	0
No. of HHs received LPG assistance (Stove+Cylinder)	1,131
No. of HHs received solar lamp	21
No. of street lights installed	124
No. of functional street lights	TBC
Bridge (including bamboo/culvert) construction (m.)	106
Retaining wall construction (running m.)	7
Footpath/Pathway construction (running m.)	1,971
Drainage construction (running m.)	4,105
Stair construction (running m.)	TBC

WASH (Source: UNHCR)

	No. of water points	49
	No. of functional water points	47
	No. of latrines	423
	No. of functional latrines (chambers)	410
C	Nutrition (Source: Nutrition Sector, ACTED) *	
	No. of nutritional facilities	1
	No. of children treated with severe acute	17

No. of children treated with severe acute
malnutrition

Health (Source: Health Sector, UNHCR, Protection Sector) * No. of health facilities 2 No. of children benefitted from psycho-social TBC activities No. of outpatients for medical consultations TBC from the existing total health facility 8 No. of Community Health Workers (CHWs) Education (Source: Education Sector, ACTED) 21 No. of learning facilities established 19 % of children aged 3-5 enrolled in learning spaces % of children aged 6-14 enrolled in 57 learning spaces % of children aged 15-17 enrolled in 0 learning spaces

 No. of teachers' received foundational 46 teaching and content

Food Security (Source: WFP)

 No. of HHs received general food distribution/e-vouchers

Site management service monitoring

Secto	r	Indicator	Sector standard	February, 2019 achievement	April, 2019 achievement	
Î	Site Management	Presence of camp manager/administrator	Yes/No	Yes	Yes	
	Protection	% of persons benefitted from community based protection	100%	19%	ТВС	
	Shelter	Usable area per person (sq.m)	20	84	80	
-	WASH	No. of persons per water point	250	120	126	
		No. of persons per latrine	20	16	17	
*	Health	No. of persons per health facility	6,000	3,094	3,096	
	Education	% of children access to teaching & learning centre	100%	64%	72%	
٩	Food Security	% of HHs received general food distribution/e-vouchers	100%	88%	88%	

Less than 50%/minimum standard

50-80%/minimum standard

>80%/minimum standard reached

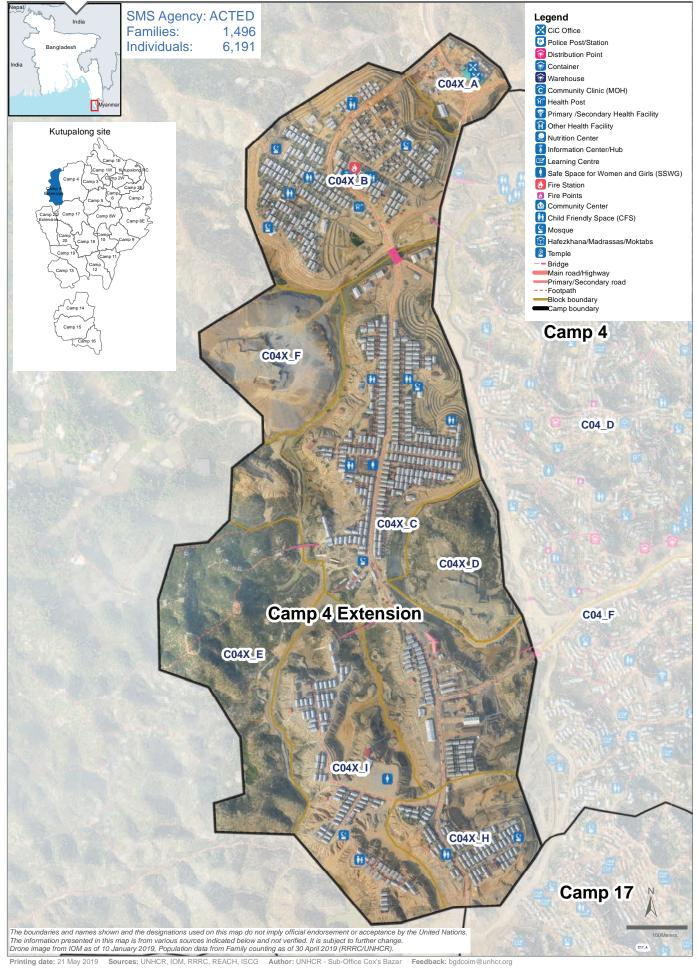
Note: TBC (To Be Confirmed)

* Beneficiaries presented are estimated and may vary among camps due to change in zone system to camp boundaries during 2018 All infrastructure reported are cumulative from previous year and beneficiaries reached for services are from January-April, 2019.

Cumulative data as of April 2019 unless specified
All infrastructure reported are cumulative from previous year and beneficiaries reached for services are from Januar
Ser



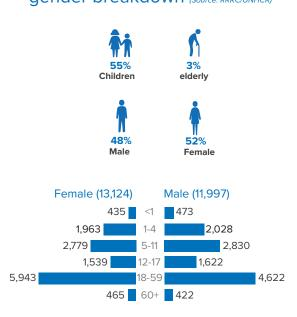
ROHINGYA REFUGEE EMERGENCY Reference map - Camp 4 Extension





Monthly camp profile: Camp 5 April 2019

Refugees (individuals) by age and gender breakdown (Source: RRRC/UNHCR)



Refugees (HHs) with specific

needs (Source: RRRC/UNHCR)

Families with specific needs			1,965
Single female parent		1,094	
Families with older person at risk	296		
Families with a person with disability	213		
Families with people with serious medical condition	214		
Families with older person at risk with children	163		
Families with separated children	158		
Families with unaccompanied children	68		
Single male parents with infants	61		

No. of partners' presence by sector (38) Protection (Source: Protection Sector, UNHCR/DRC) (Source: Sector/Sub-sector 4Ws, DRC

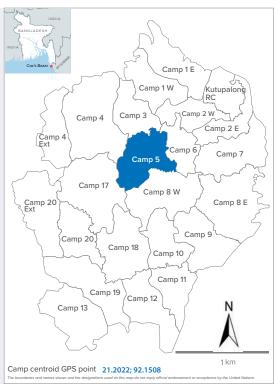
Site Management	DRC
Protection	DRC, HI, TAI, BRAC
🗰 GBV	BRAC, TAI, RI
Child Protection	TDH, BRAC, SCI, HI
Shelter/NFIs	DRC, CARITAS, BDRCS, AFAD, MUKTI
WASH	NGOF, ACF, BRAC, OXFAM, SCI, MoDMR, WA, OBAT, MSF, DPHE, GRC/BDRCS, MUKTI
Unition	CWW, BRAC
Health	BRAC, FH/MTI, HI, FH, MTI, RTMI, SMKK
Education	CODEC, SCI, Sesame workshop, BRAC, Friendship, DAM, MUKTI, JCF, OBAT/ Prantic, COTE
Food Security	YPSA, WFP
Privironment	IUCN, CNRS
Assessment	HELVETAS/REACH, NPM/IOM

Abu bulch ma. obuldullull				
	obaidollah@gmail.com; camp5rrrc@gmail.com			
	,			
	+880 17 3129 1855/18 4	4746 6805		
SM	IS Agency	DRC		
Md	. Shabbir Mortuja			
	shabbir.mortuja@drc.n	go		
	+880 17 7750 0746			
Cam	np area 615	5,297 sq.m		
Tota	l households	6,048		
Tota	l individuals	25,121		
Pop	Population density 24			
(sq.r	n per person)			
Child	dren under 17 yrs.	13,669		
Elep	hant watch tower	s O		
Fire	points	218		
Information points 2				
Distribution centers (all type) 2				
Police posts				
Refugees (individuals) 23				
reloc	cated from the car	np		

Camp in Charge

Abu Saleh Md. Obaidullah

RRRC



Site Management (SM) (Source: UNHCR/DRC)

Camp coordination meeting	Bi-weekly
Emergency response coordination meeting	Ad-hoc
Presence of service monitoring agency	Yes
Feedback / complaint mechanism functioning	Yes
Safety Unit Volunteer (SUVs) functioning	Yes
No. of partners reached by CCCM trainings	12
No. of refugees committees	8

No. of child friendly spaces	12
No. of counselling centres	1
No. of mental health service centres (MHSC)	1
No. of health facility with GBV CM/PSS	1
No. of integrated community centres	2
No. of children benefitting from PSS activities	312
No. of individuals benefitting from life skills and	110
resilience programming	
No. of safe space for women and girls (SSWG)	2
No. of women led community centre (WLCC)	0



Monthly camp profile: Camp 5

April 2019

Shelter/Site Infrastructure/NFI * (Source: Shelter Sector, UNHCR)

% of HHs received upgraded shelter kits	0
No. of HHs received tie-down kits	0
No. of HHs received LPG assistance (Stove+Cylinder)	5,340
No. of HHs received solar lamp	26
No. of street lights installed	52
No. of functional street lights	47
Bridge (including bamboo/culvert) construction (m.)	758
Retaining wall construction (running m.)	566
Footpath/Pathway construction (running m.)	4,109
Drainage construction (running m.)	4,425
Stair construction (running m.)	2,932

WASH (Source: UNHCR)

	No. of water points	669
	No. of functional water points	451
	No. of latrines	1,869
•	No. of functional latrines (chambers)	1,444
	Nutrition a way of and	

UNUTITION (Source: Nutrition Sector, DRC) *

- 🕗		
	No. of nutritional facilities	3
	No. of children treated with severe acute malnutrition	131

Health (Source: Health Sector, UNHCR, Protection Sector, DRC) *

No. of health facilities	6
No. of children benefitted from psycho-social activities	312
No. of outpatients for medical consultations from the existing total health facility	8,641
No. of Community Health Workers (CHWs)	47
Education (Source: Education Sector, DRC)	
No. of learning facilities established	116
% of children aged 3-5 enrolled in learning spaces	14
% of children aged 6-14 enrolled in learning spaces	54
% of children aged 15-17 enrolled in learning spaces	1
No. of teachers' received foundational teaching and content	146
Food Security (Source: WFP) *	5 227
No. of HHs received general food distribution/e-vouchers	5,337

Site management service monitoring

Sector	Indicator	Sector standard	February, 2019 achievement	April, 2019 achievement	
Site Mana	agement Presence of camp manager/admir	nistrator Yes/No	Yes	Yes	
Protection	n % of persons benefitted from com based protection	munity 100 %	217%	TBC	
Shelter	Usable area per person (sq.m)	20	16	24	
WASH	No. of persons per water point	250	38	38	
	No. of persons per latrine	20	13	13	
Health	No. of persons per health facility	6,000	5,023	4,187	
Education	n % of children access to teaching & learning centre	a 100%	45%	64%	
Food Sec	curity % of HHs received general food distribution/e-vouchers	100%	92%	88%	

Less than 50%/minimum standard

50-80%/minimum standard

Next update: June 2019 Sources: UNHCR, ISCG/4Ws, RRRC/UNHCR/Family Counting, REACH, WFP, DRC Feedback: bgdcoim@unhcr.org

>80%/minimum standard reached

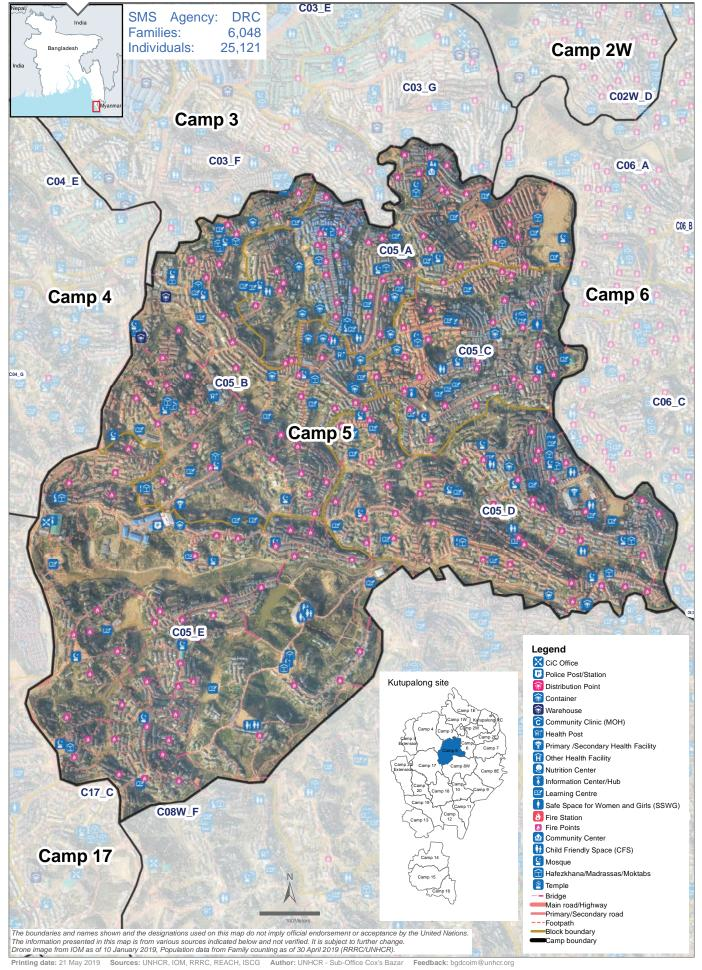
Note: TBC (To Be Confirmed)

Cumulative data as of April 2019 unless specified

Beneficiaries presented are estimated and may vary among camps due to change in zone system to camp boundaries during 2018. All infrastructure reported are cumulative from previous year and beneficiaries reached for services are from January-April, 2019.



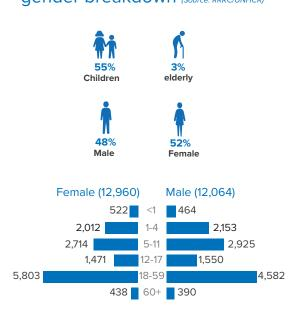






Monthly camp profile: Camp 6 April 2019

Refugees (individuals) by age and gender breakdown (Source: RRRC/UNHCR)



Refugees (HHs) with specific

needs (Source: RRRC/UNHCR)

Families with specific needs			1,851
Single female parent		836	
Families with people with serious medical condition	314		
Families with older person at risk	241		
Families with a person with disability	212		
Families with separated children	164		
Families with older person at risk with children	130		
Families with unaccompanied children	44		
Single male parents with infants	42		

No. of partners' presence by sector (33) Protection (Source: Protection Sector, UNHCR/DRC) (Source: Sector/Sub-sector 4Ws, DRC

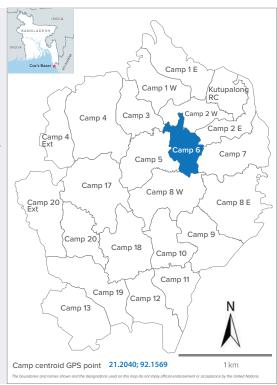
Site Management	DRC (SMS)
Protection	BNWLA, DRC, HI, HELVETAS/SCI/PIN, BRAC
🗰 GBV	BNWLA, BRAC, IRC
Child Protection	CODEC, HI, DRC
Shelter/NFIs	DRC, BDRCS
WASH	ACF, BRAC, Friendship, OXFAM, MUKTI, NGOF, MoDMR, WA, Plan, DPHE, GRC/ BDRCS
	ACF, BRAC, SHED, SARPV, WC
tealth	BRAC, FH/MTI, GK, HI, RTMI, FH, MTI
Education	CODEC, SCI, Sesame workshop, BRAC, Plan, MUKTI
Food Security	WFP, BRAC
Privironment	IUCN, CNRS
Assessment	HELVETAS/REACH, NPM/IOM

Camp6@rrrc.gov.bd +880 18 1935 9953 SMS Agency SM Niaz Aman Image: niaz.aman@drc.ngo +880 17 2268 6168	DRC
Camp area 361,088	sq.m
Total households	5,827
Total individuals 2	5,024
Population density (sq.m per person)	14
Children under 17 yrs.	13,811
Elephant watch towers	0
Fire points	180
Information points	1
Distribution centers (all type	e) O
Police posts	0
Refugees (individuals) relocated from the camp	8

Camp in Charge

Mr. Md. Rezaul Karim

RRRC



Site Management (SM) (Source: UNHCR/DRC)

Camp coordination meeting	Monthly
Emergency response coordination meeting	Monthly
Presence of service monitoring agency	Yes
Feedback / complaint mechanism functioning	Yes
Safety Unit Volunteer (SUVs) functioning	Yes
No. of partners reached by CCCM trainings	17
No. of refugees committees	3

No. of child friendly spaces	4
No. of counselling centres	0
No. of mental health service centres (MHSC)	1
No. of health facility with GBV CM/PSS	0
No. of integrated community centres	1
No. of children benefitting from PSS activities	0
No. of individuals benefitting from life skills and	0
resilience programming	
No. of safe space for women and girls (SSWG)	1
No. of women led community centre (WLCC)	0



April 2019

Shelter/Site Infrastructure/NFI*

kits

0

(
% of HHs received upgraded shelter
No. of LULE we estimate data statut

	No. of HHs received tie-down kits	11
	No. of HHs received LPG assistance (Stove+Cylinder)	5,696
	No. of HHs received solar lamp	58
	No. of street lights installed	27
	No. of functional street lights	16
	Bridge (including bamboo/culvert) construction (m.)	112
	Retaining wall construction (running m.)	419
	Footpath/Pathway construction (running m.)	979
	Drainage construction (running m.)	5,821
	Stair construction (running m.)	2,875
-	WASH (Source: REACH-9)	
	No. of water points	478

		-170
	No. of functional water points	359
	No. of latrines	925
	No. of functional latrines (chambers)	727
C	Nutrition (Source: Nutrition Sector, DRC) *	

No. of nutritional facilities	3
No. of children treated with severe acute malnutrition	67

Health (Source: Health Sector, UNHCR, Protection Sector, DRC) *

	No. of health facilities	8
	No. of children benefitted from psycho-social activities	8
•	No. of outpatients for medical consultations from the existing total health facility	5,832
	No. of Community Health Workers (CHWs)	37
	Education (Source: Education Sector, DRC)	
	No. of learning facilities established	253
•	% of children aged 3-5 enrolled in learning spaces	21
	% of children aged 6-14 enrolled in learning spaces	29
	% of children aged 15-17 enrolled in learning spaces	1
	No. of teachers' received foundational teaching and content	570
	Food Security (Source: WFP) *	5.000
	No. of HHs received general food distribution/e-vouchers	5,306

Site management service monitoring

Sector	Indicator	Sector standard	February, 2019 achievement	April, 2019 achievement	
Site Management	Presence of camp manager/administrator	Yes/No	Yes	Yes	
Protection	% of persons benefitted from community based protection	100%	15%	ТВС	
Shelter	Usable area per person (sq.m)	20	11	14	
WASH	No. of persons per water point	250	52	52	
	No. of persons per latrine	20	27	27	
Health	No. of persons per health facility	6,000	4,998	3,128	
Education	% of children access to teaching & learning centre	100%	40%	47%	
Food Security	% of HHs received general food distribution/e-vouchers	100%	132%	91%	

Less than 50%/minimum standard

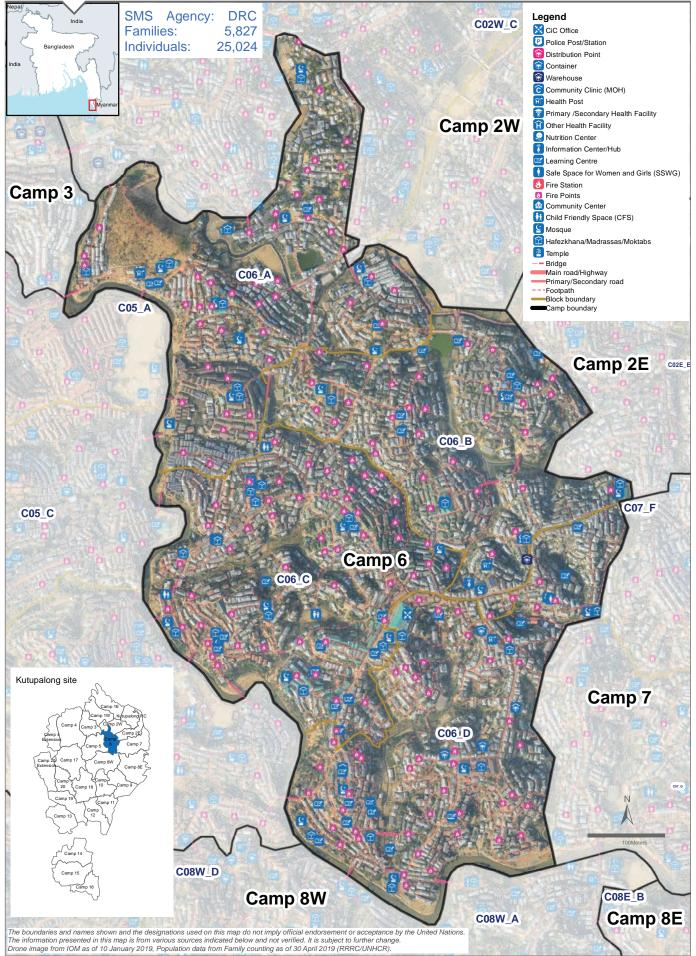
50-80%/minimum standard

>80%/minimum standard reached

Note: TBC (To Be Confirmed) Cumulative data as of April 2019 unless specified All infrastructure reported are cumulative from previous year and beneficiaries reached for services are from January-April, 2019. Next update: June 2019 Sources: UNHCR, ISCG/4Ws, RRRC/UNHCR/Family Counting, REACH, WFP, DRC Feedback: bgdcoim@unhcr.org



ROHINGYA REFUGEE EMERGENCY Reference map - Camp 6 as of 30 April 2019

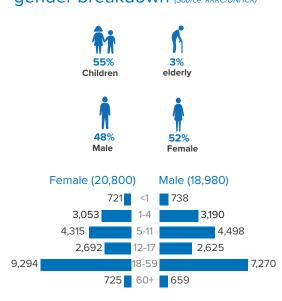


Printing date: 21 May 2019 Sources: UNHCR, IOM, RRRC, REACH, ISCG Author: UNHCR - Sub-Office Cox's Bazar Feedback: bgdcoim@unhcr.org



Monthly camp profile: Camp 7 April 2019

Refugees (individuals) by age and Camp in Charge gender breakdown (Source: RRRC/UNHCR)



Refugees (HHs) with specific

needs (Source: RRRC/UNHCR)

Families with specific needs	2,842
Single female parent	1,286
Families with people with serious 460 medical condition	0
Families with older person at risk 374	
Families with a person with 361	
Families with older person at risk with children	
Families with separated children 222	
Single male parents with infants 106	
Families with unaccompanied 28	

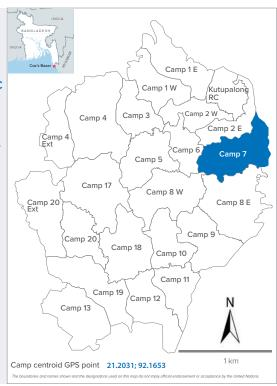
No. of partners' presence by sector (36) Protection (Source: Protection Sector, UNHCR/BRAC)

(Source: Sector/Sub-sector 4Ws, BRAC)

	Site Management	BRAC
	Protection	BNWLA, DRC, HELVETAS/SCI/PIN
*1	GBV	BNWLA, PULSE, MUKTI, BRAC, RTMI
57	Child Protection	CODEC, TdH, DRC
	Shelter/NFIs	BRAC, BDRCS
-	WASH	ACF, BRAC, OXFAM, NGOF, WVI, TdH, MoDMR, PA, Friendship, Plan, OBAT, MSF, DPHE, IHH/SKB, COTE/Mukti
Q	Nutrition	ACF, BRAC, SHED
	Health	BRAC, Friendship, FH
	Education	CODEC, SCI, Sesame workshop, ACF, BRAC, Friendship, Plan, DAM, MUKTI, JCF, SKB, SIF
	Food Security	BRAC
	Environment	IUCN, CNRS
Ø	Assessment	HELVETAS/REACH, NPM/IOM

Mr.Hossain Mohammad Al Muz	zahid
🖄 camp7@rrrc.gov.bd	
+880 18 4746 6811	
SMS Agency B	RAC
Elizabeth Apiyo Akello	
elizabeth.akello@brac.net	
+880 18 4453 0315	
Camp area 714,085 s	iq.m
Total households 9,	459
Total individuals 39,	780
Population density (sq.m per person)	18
Children under 17 yrs. 21,	832
Elephant watch towers	2
Fire points	135
Information points	1
Distribution centers (all type) Police posts	6 1
Refugees (individuals) relocated from the camp	0

RRRC



Site Management (SM) (Source: UNHCR/BRAC)

Camp coordination meeting	Bi-weekly
Emergency response coordination meeting	Ad-hoc
Presence of service monitoring agency	Yes
Feedback / complaint mechanism functioning	Yes
Safety Unit Volunteer (SUVs) functioning	Yes
No. of partners reached by CCCM trainings	TBC
No. of refugees committees	5

No. of child friendly spaces	9
No. of counselling centres	1
No. of mental health service centres (MHSC)	1
No. of health facility with GBV CM/PSS	0
No. of integrated community centres	0
No. of children benefitting from PSS activities	75
No. of individuals benefitting from life skills and	134
resilience programming	
No. of safe space for women and girls (SSWG)	2
No. of women led community centre (WLCC)	0
	No. of counselling centres No. of mental health service centres (MHSC) No. of health facility with GBV CM/PSS No. of integrated community centres No. of children benefitting from PSS activities No. of individuals benefitting from life skills and resilience programming No. of safe space for women and girls (SSWG)



Monthly camp profile: Camp 7

April 2019

Shelter/Site Infrastructure/NFI * (Source: Shelter Sector, UNHCR)

% of HHs received upgraded shelter kits	0
No. of HHs received tie-down kits	8
No. of HHs received LPG assistance (Stove+Cylinder)	9,154
No. of HHs received solar lamp	120
No. of street lights installed	138
No. of functional street lights	121
Bridge (including bamboo/culvert) construction (m.)	814
Retaining wall construction (running m.)	4,133
Footpath/Pathway construciton (running m.)	5,196
Drainage construction (running m.)	9,186
Stair construction (running m.)	3,415

WASH (Source: UNHCR)

No. of water points	825
No. of functional water points	629
No. of latrines	1,507
No. of functional latrines (chambers)	1,301

UNUTRITION (Source: Nutrition Sector) *

0		
	No. of nutritional facilities	4
	No. of children treated with severe acute malnutrition	184

Health (Source: Health Sector, UNHCR, Protection Sector) *

	No. of health facilities	14
	No. of children benefitted from psycho-social activities	75
	No. of outpatients for medical consultations from the existing total health facility	14,915
	No. of Community Health Workers (CHWs)	58
	Education (Source: Education Sector)	
	No. of learning facilities established	417
•	% of children aged 3-5 enrolled in learning spaces	31
•	% of children aged 6-14 enrolled in learning spaces	54
•	% of children aged 15-17 enrolled in learning spaces	2
	No. of teachers' received foundational teaching and content	752
	Food Security (Source: WFP) *	
	No. of HHs received general food distribution/e-vouchers	9,425

Site management service monitoring

Sector	Indicator	Sector standard	February, 2019 achievement	April, 2019 achievement
Site Management	Presence of camp manager/administrator	Yes/No	Yes	Yes
Protection	% of persons benefitted from community based protection	100%	90%	ТВС
Shelter	Usable area per person (sq.m)	20	12	18
WASH	No. of persons per water point	250	48	48
	No. of persons per latrine	20	26	26
Health	No. of persons per health facility	6,000	2,832	2,841
Education	% of children access to teaching & learning centre	100%	59%	81%
Food Security	% of HHs received general food distribution/e-vouchers	100%	97%	100%

Less than 50%/minimum standard

50-80%/minimum standard

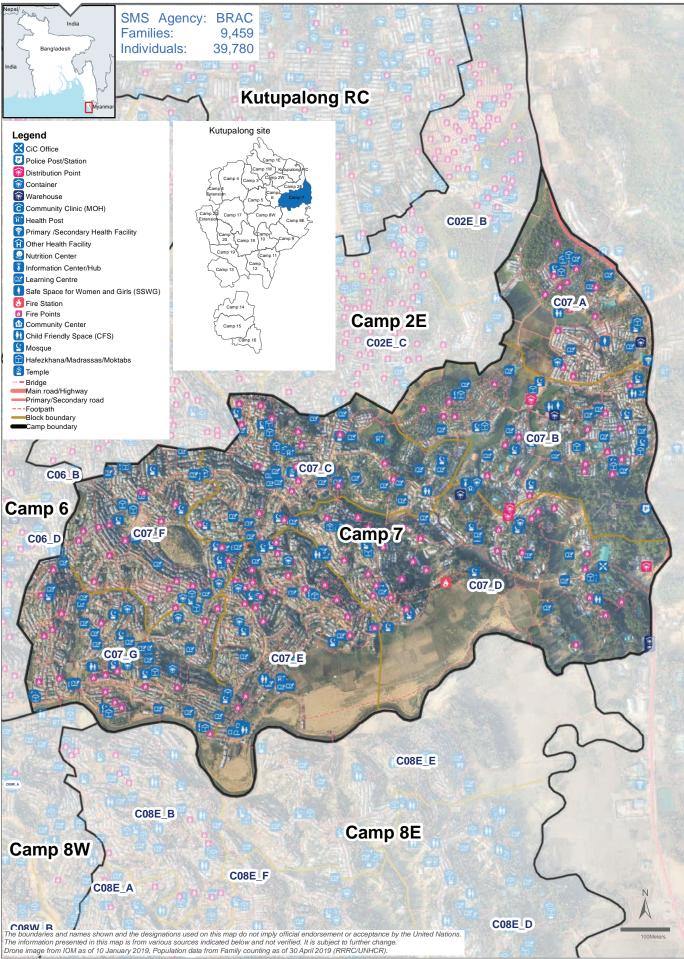
>80%/minimum standard reached

Note: TBC (To Be Confirmed)

Beneficiaries presented are estimated and may vary among camps due to change in zone system to camp boundaries during 2018
 All infrastructure reported are cumulative from previous year and beneficiaries reached for services are from January-April, 2019.

Cumulative data as of April 2019 unless specified
All infrastructure reported are cumulative from previous year and beneficiaries reached for services are from January-April,
Next update: June 2019 Sources: UNHCR, ISCG/4Ws, RRRC/UNHCR/Family Counting, REACH, WFP, DRC Feedback: bgdcoim@unhcr.org

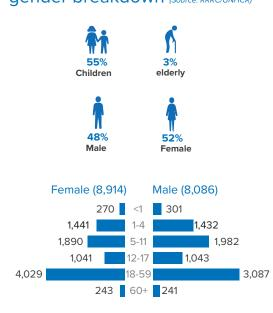






Monthly camp profile: Camp 17 April 2019

Refugees (individuals) by age and gender breakdown (Source: RRRC/UNHCR)



Refugees (HHs) with specific

needs (Source: RRRC/UNHCR)

Families with specific needs		1,246
Single female parent		705
Families with older person at risk	152	
Families with a person with disability	140	
Families with people with serious medical condition	125	
Families with separated children	106	
Families with older person at risk with children	82	
Single male parents with infants	41	
Families with unaccompanied children	22	

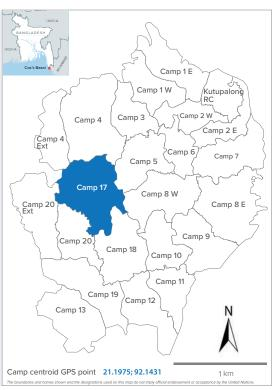
No. of partners' presence by sector (41) Protection (Source: Protection Sector, UNHCR/ACTED) (Source: Sector/Sub-sector 4Ws, ACTED)

Site Management	HELVETAS/ACTED
Protection	BRAC, YPSA, HI
₩ GBV	BRAC, RI, DCA, PULSE, MUKTI, RTMI, BNWLA, PIN
Child Protection	RI, HI, TdH, SCI, BRAC, BITA, Plan, DSK, AMURT/SKUS
Shelter/NFls	BRAC, ADRA, Embassy of Oman, BDRCS
WASH	NGOF, BRAC, CARITAS, Friendship, SCI, Plan, OBAT, MSF, DSK, GRC/BDRCS, SPACE, TRCS/BDRCS, KNH/DSK
.e Nutrition	SCI, CWW
📸 Health	BRAC, HI, RI, SCI, RTMI
Education	BRAC, SCI, Sesame workshop, SCI/YPSA, Friendship, DAM, MUKTI, JCF, COTE, AMURT/SKUS
Food Security	SCI, YPSA, DEC/AAB
Penvironment	IUCN
Assessment	HELVETAS/REACH, NPM/IOM

Abu Saleh Md. Obaidullah		
🙊 camp17@rrrgov.bd		
+880 17 3129 1855/18 4746 6	805	
SMS Agency A	CTED	
Ewa Gheeraert		
ewa.gheeraert@acted.org		
+880 18 8917 0267		
Camp area 954,134	4 sq.m	
Total households	4,023	
Total individuals	17,000	
Population density (sq.m per person)	56	
Children under 17 yrs.	9,400	
Elephant watch towers	0	
Fire points	0	
Information points	1	
Distribution centers (all typ	e) 3	
Police posts	0	
Refugees (individuals)	88	
relocated from the camp		

Camp in Charge

RRRC



Site Management (SM) (Source: UNHCR/ACTED)

Camp coordination meeting	Monthly
Emergency response coordination meeting	Bi-weekly
Presence of service monitoring agency	Yes
Feedback / complaint mechanism functioning	Yes
Safety Unit Volunteer (SUVs) functioning	Yes
No. of partners reached by CCCM trainings	4
No. of refugees committees	2

No. of child friendly spaces	11
No. of counselling centres	0
No. of mental health service centres (MHSC)	0
No. of health facility with GBV CM/PSS	0
No. of integrated community centres	1
No. of children benefitting from PSS activities	7,254
No. of individuals benefitting from life skills and	1,035
resilience programming	
No. of safe space for women and girls (SSWG)	12
No. of women led community centre (WLCC)	0



Monthly camp profile: Camp 17

April 2019

Shelter/Site Infrastructure/NFI * (Source: Shelter Sector, UNHCR, ACTED)

% of HHs received upgraded shelter kits	0
No. of HHs received tie-down kits	0
No. of HHs received LPG assistance (Stove+Cylinder)	5,728
No. of HHs received solar lamp	36
No. of street lights installed	304
No. of functional street lights	192
Bridge (including bamboo/culvert) construction (m.)	688
Retaining wall construction (running m.)	14,019
Footpath/Pathway construction (running m.)	3,806
Drainage construction (running m.)	30,003
Stair construction (running m.)	19,026

WASH (Source: UNHCR)

No. of water points	625
No. of functional water points	445
No. of latrines	1,532
No. of functional latrines (chambers)	1,359

Unition (Source: Nutrition Sector) *

\sim		
	No. of nutritional facilities	5
	No. of children treated with severe acute malnutrition	85

Health (Source: Health Sector, UNHCR, Protection Sector) *

	No. of health facilities	8
	No. of children benefitted from psycho-social activities	7,254
	No. of outpatients for medical consultations from the existing total health facility	1,531
	No. of Community Health Workers (CHWs)	72
	Education (Source: Education Sector)	
	No. of learning facilities established	86
•	% of children aged 3-5 enrolled in learning spaces	30
•	% of children aged 6-14 enrolled in learning spaces	58
	% of children aged 15-17 enrolled in learning spaces	1
•	No. of teachers' received foundational teaching and content	253
	• Food Security (Source: WFP) *	
	No. of HHs received general food distribution/e-vouchers	3,740

Site management service monitoring

Sector	Indicator	Sector standard	February, 2019 achievement	April, 2019 achievement
Site Management	Presence of camp manager/administrator	Yes/No	Yes	Yes
Protection	% of persons benefitted from community based protection	100%	98%	ТВС
Shelter	Usable area per person (sq.m)	20	42	56
WASH	No. of persons per water point	250	27	27
	No. of persons per latrine	20	11	11
Health	No. of persons per health facility	6,000	2,124	2,125
Education	% of children access to teaching & learning centre	100%	70%	84%
Food Security	% of HHs received general food distribution/e-vouchers	100%	87%	93%

Less than 50%/minimum standard

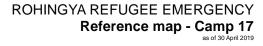
50-80%/minimum standard

>80%/minimum standard reached

Note: TBC (To Be Confirmed)

* Beneficiaries presented are estimated and may vary among camps due to change in zone system to camp boundaries during 2018. All infrastructure reported are cumulative from previous year and beneficiaries reached for services are from January-April, 2019.

Cumulative data as of April 2019 unless specified
All infrastructure reported are cumulative from previous year and beneficiaries reached for services are from JanuaryNext update: June 2019 Sources: UNHCR, ISCG/4Ws, RRRC/UNHCR/Family Counting, REACH, WFP, ACTED Feedback: bgdcoim@unhcr.org



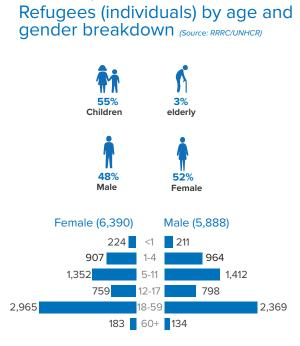


		Kutupalong site
India SMS Agenc	y. ACTED	C04_E
Families:	4,023	
Bangladesh Individuals:	17,000	Camp 1E
C (m)		Camp IW) Kylupalong RC
		Camp 4 Camp 2 Camp 2 Camp 2
	CO4_F Camp 4	Extension Camp Camp Camp Camp Camp Camp Camp Camp
A BURGER MAN	^{C04_F} Camp 4	Some and the second
Myanmar		C04_G Camp 20 Camp 17 Camp 8W Camp 8E
AND THE A	A REAL PROPERTY OF A REAL PROPER	20 Camp 18 10 Camp 9
C04X_I C04X_C		Camp 19 Camp 11
		Camp
San Aller And Alle US		Camp 13
		25
C04X_H	HENRY AND AND A TRANSMENTED	Camp 14 7
		Camp 15
		Camp 16
	C17_A	
	CITA C	
	1 a star 2 a star star star	A EXTRACTOR AND A
	The second second second	C C C C C C C C C C C C C C C C C C C
	C . C . C . C . C . C . C . C . C . C .	
		Change and the second sec
	A CARLEN AND AND AND AND AND AND AND AND AND AN	
A	A STATISTICAL STATISTICAL	Mass All Distances of the second
	A SAME AND	
A REAL PROPERTY AND IN THE PROPERTY AND INTERPOPERTY AND I	State State State State	
Antena Antena Antena		
	C17_B	
		COBW_F
	Camp 17	HUNDER NOR AREA
The state of the second s	Oamp III	
A REAL THE NEW YORK		
		AN PROPERTY OF MARK
the state of the s		
Contraction of the second s		
	Carl And Carl (State)	ATTEN A STREEMEN ON THE STREEMEN
SON THE		
July 1		
July 1		
Pe		
M		
Legend		
X CiC Office		
CiC Office		
CiC Office Police Post/Station		
CiC Office Police Post/Station Distribution Point Container		
CiC Office Police Post/Station Distribution Point Container Warehouse		
 CiC Office Police Post/Station Distribution Point Container Warehouse Community Clinic (MOH) 		
 CiC Office Police Post/Station Distribution Point Container Warehouse Community Clinic (MOH) Health Post 		
 CiC Office Police Post/Station Distribution Point Container Warehouse Community Clinic (MOH) Health Post Primary /Secondary Health Facility 		
 CiC Office Police Post/Station Distribution Point Container Warehouse Community Clinic (MOH) Health Post Primary /Secondary Health Facility Other Health Facility 		
 CiC Office Police Post/Station Distribution Point Container Warehouse Community Clinic (MOH) Health Post Primary /Secondary Health Facility Other Health Facility 		
 CiC Office Police Post/Station Distribution Point Container Warehouse Community Clinic (MOH) Health Post Primary /Secondary Health Facility Other Health Facility Nutrition Center Information Center/Hub 		
 CiC Office Police Post/Station Distribution Point Container Warehouse Community Clinic (MOH) Health Post Primary /Secondary Health Facility Other Health Facility Nutrition Center Information Center/Hub Learning Centre 		
 CiC Office Police Post/Station Distribution Point Container Warehouse Community Clinic (MOH) Health Post Primary /Secondary Health Facility Other Health Facility Nutrition Center Information Center/Hub Learning Centre Safe Space for Women and Girls (SSWG) 		
 CiC Office Police Post/Station Distribution Point Container Warehouse Community Clinic (MOH) Health Post Primary /Secondary Health Facility Other Health Facility Other Health Facility Nutrition Center Information Center/Hub Learning Centre Safe Space for Women and Girls (SSWG) Fire Station 		
 CiC Office Police Post/Station Distribution Point Container Warehouse Community Clinic (MOH) Health Post Primary /Secondary Health Facility Other Health Facility Nutrition Center Information Center/Hub Learning Centre Safe Space for Women and Girls (SSWG) Fire Points 		
 CiC Office Police Post/Station Distribution Point Container Warehouse Community Clinic (MOH) Health Post Primary /Secondary Health Facility Other Health Facility Mutrition Center Information Center/Hub Learning Centre Safe Space for Women and Girls (SSWG) Fire Station Fire Points Community Center 		
 CiC Office Police Post/Station Distribution Point Container Warehouse Community Clinic (MOH) Health Post Primary /Secondary Health Facility Other Health Facility Other Health Facility Nutrition Center Information Center/Hub Learning Centre Safe Space for Women and Girls (SSWG) Fire Station Fire Points Community Center Chid Friendly Space (CFS) 		
 CiC Office Police Post/Station Distribution Point Container Warehouse Community Clinic (MOH) Health Post Primary /Secondary Health Facility Other Health Facility Nutrition Center/Hub Learning Centre Safe Space for Women and Girls (SSWG) Fire Station Fire Points Community Center Child Friendly Space (CFS) Mosque 		
 CiC Office Police Post/Station Distribution Point Container Warehouse Community Clinic (MOH) Health Post Primary /Secondary Health Facility Other Health Facility Other Health Facility Nutrition Center/Hub Learning Centre Safe Space for Women and Girls (SSWG) Fire Station Fire Station Fire Station Fire Points Community Center Child Friendly Space (CFS) Mosque Hafezkhana/Madrassas/Moktabs 		
 CiC Office Police Post/Station Distribution Point Container Warehouse Community Clinic (MOH) Health Post Primary /Secondary Health Facility Other Health Facility Nutrition Center Information Center/Hub Learning Centre Safe Space for Women and Girls (SSWG) Fire Station Fire Points Community Space (CFS) Mosque Hafazkhana/Madrassas/Moktabs Temple 		
 CiC Office Police Post/Station Distribution Point Container Warehouse Community Clinic (MOH) Health Post Primary /Secondary Health Facility Other Health Facility Nutrition Center Information Center/Hub Learning Centre Safe Space for Women and Girls (SSWG) Fire Station Fire Station Fire Station Fire Station Fire Points Community Center Child Friendly Space (CFS) Mosque Hafezkhana/Madrassas/Moktabs Temple Bridge 		
 CiC Office Police Post/Station Distribution Point Container Warehouse Community Clinic (MOH) Health Post Primary /Secondary Health Facility Other Health Facility Other Health Facility Nutrition Center/Hub Learning Centre Safe Space for Women and Girls (SSWG) Fire Station Fire Station Fire Station Fire Station Fire Station Gormunity Center Child Friendly Space (CFS) Mosque Hafezkhana/Madrassas/Moktabs Temple Bridge Main road/Highway 		
 CiC Office Police Post/Station Distribution Point Container Warehouse Community Clinic (MOH) Health Post Primary /Secondary Health Facility Nutrition Center Information Center/Hub Learning Centre Safe Space for Women and Girls (SSWG) Fire Station Fire Points Community Center Child Friendly Space (CFS) Mosque Harple Bridge Main road/Highway Primary/Secondary road 		
 CiC Office Police Post/Station Distribution Point Container Warehouse Community Clinic (MOH) Health Post Primary /Secondary Health Facility Other Health Facility Nutrition Center/Hub Learning Centre Safe Space for Women and Girls (SSWG) Fire Station Fire Station Fire Points Community Center Child Friendly Space (CFS) Mosque Hafezkhana/Madrassas/Moktabs Temple Bridge Main road/Highway Primary/Secondary road Footpath Block boundary 		
 CiC Office Police Post/Station Distribution Point Container Warehouse Community Clinic (MOH) Health Post Primary /Secondary Health Facility Other Health Facility Nutrition Center/Hub Learning Centre Safe Space for Women and Girls (SSWG) Fire Station Fire Station Fire Points Community Center Child Friendly Space (CFS) Mosque Hafezkhana/Madrassas/Moktabs Temple Bridge Main road/Highway Primary/Secondary road Footpath Block boundary 		C18_A C18_A Camp 18
 Police Post/Station Distribution Point Container Warehouse Community Clinic (MOH) Heatth Post Primary /Secondary Health Facility Other Health Facility Nutrition Center Information Center/Hub Learning Centre Safe Space for Women and Girls (SSWG) Fire Station Fire Points Community Center Child Friendly Space (CFS) Mosque Hafezkhana/Madrassas/Moktabs Temple Bridge Main road/Highway Primary/Secondary road Ficopath Block boundary Campondary 	DA amp 20	C18 A
 CiC Office Police Post/Station Distribution Point Container Warehouse Community Clinic (MOH) Health Post Primary /Secondary Health Facility Other Health Facility Other Health Facility Other Health Facility Other Health Facility Information Center/Hub Learning Centre Safe Space for Women and Girls (SSWG) Fire Station Fire Points Community Center Child Friendly Space (CFS) Mosque Hafezkhana/Madrassas/Moktabs Temple Bridge Main road/Highway Primary/Secondary road Fooptah Block boundary Camp boundary 	DA amp 20	C18 A
 CiC Office Police Post/Station Distribution Point Container Warehouse Community Clinic (MOH) Health Post Primary /Secondary Health Facility Other Health Facility Other Health Facility Nutrition Center Information Center/Hub Learning Centre Safe Space for Women and Girts (SSWG) Fire Station Fire Points Community Center Child Friendly Space (CFS) Mosque Hafezkhana/Madrassas/Moktabs Temple Bridge Main road/Highway Primary/Secondary road Footpath Block boundary Camp boundary E boundaries and names shown and the designations used 		C18.B



Monthly camp profile: Camp 21

April 2019



Refugees (HHs) with specific

needs (Source: RRRC/UNHCR)

Families with specific needs		903
Single female parent		512
Families with a person with disability	109	
Families with people with serious medical condition	105	
Families with older person at risk	96	
Families with separated children	66	
Single male parents with infants	35	
Families with older person at risk with children	32	
Families with unaccompanied children	23	

No. of partners' presence by sector (28) (Source: Sector/Sub-sector 4WS, ADRA)

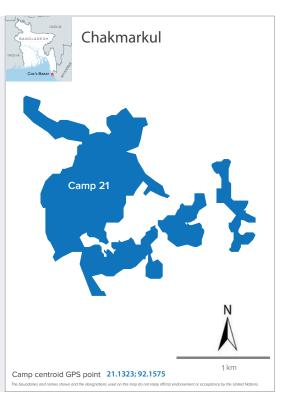
M	Site Management	ADRA (SMS)
	Protection	BNWLA, HI, BRAC
*1	GBV	BNWLA, BRAC, DCA, BRAC, BNWLA, DRC
V	Child Protection	SCI, COAST, HI, IRC
1	Shelter/NFIs	ADRA, BDRCS, EmbassyofOman
-	WASH	SI, BRAC, DCA, SCI, OBAT, DPHE
Q	Nutrition	ACF, SCI, BRAC, CWW
*	Health	BRAC, ACF, SCI, HI, QC
	Education	CODEC, SCI, Sesame workshop, BRAC, DCA, Friendship, DAM, MUKTI
2	Food Security	DCA, OXFAM/YPSA, ICRC/BDRCS
	Environment	IUCN
Ø	Assessment	HELVETAS/REACH, NPM/IOM, ADRA

Camp21@rrrc.gov.bd ¹ ²	ADRA
Camp area 404,10	03 sq.m
Total households	3,018
Total individuals	12,278
Population density (sg.m per person)	32
Children under 17 yrs.	6,627
Elephant watch towers	6
Fire points	60
Information points	2
Distribution centers (all ty	/pe) 3
Police posts	0
Refugees (individuals) relocated from the camp	4

Mr. Md. Mahbubur Rahman Bhuiya

Camp in Charge

RRRC



Site Management (SM) (Source: UNHCR/ADRA)

Camp coordination meeting	Bi-weekly
Emergency response coordination meeting	Bi-weekly
Presence of service monitoring agency	Yes
Feedback / complaint mechanism functioning	Yes
Safety Unit Volunteer (SUVs) functioning	Yes
No. of partners reached by CCCM trainings	0
No. of refugees committees	0

Protection (Source: Protection Sector, UNHCR/ADRA)

No. of child friendly spaces	21
No. of counselling centres	1
No. of mental health service centres (MHSC)	0
No. of health facility with GBV CM/PSS	0
No. of integrated community centres	1
No. of children benefitting from PSS activities	14
No. of individuals benefitting from life skills and	1,782
resilience programming	
No. of safe space for women and girls (SSWG)	1
No. of women led community centre (WLCC)	0



April 2019

Shelter/Site Infrastructure/NFI * (Source: Shelter Sector, UNHCR)

	% of HHs received upgraded shelter kits	0	
	No. of HHs received tie-down kits	0	
	No. of HHs received LPG assistance (Stove+Cylinder)	3,033	
	No. of HHs received solar lamp	28	
	No. of street lights installed	207	
	No. of functional street lights	TBC	
	Bridge (including bamboo/culvert) construction (m.)	1,140	
	Retaining wall construction (running m.)	6,006	
	Footpath/Pathway construction (running m.)	9,297	
	Drainage construction (running m.)	4,973	
	Stair construction (running m.)	4,268	
-			
	No. of water points	251	
	No. of functional water points	170	
	No. of latrines	680	

Nutrition (Source: Nutrition Sector, ADRA) *

No. of functional latrines (chambers)

No. of nutritional facilities	3
No. of children treated with severe acute malnutrition	38

Health (Source: Health Sector, UNHCR, Protection Sector) *

	No. of health facilities	5
	No. of children benefitted from psycho-social activities	14
	No. of outpatients for medical consultations from the existing total health facility	1,994
	No. of Community Health Workers (CHWs)	30
	Education (Source: Education Sector, ADRA)	
	No. of learning facilities established	96
•	% of children aged 3-5 enrolled in learning spaces	37
•	% of children aged 6-14 enrolled in learning spaces	47
•	% of children aged 15-17 enrolled in learning spaces	4
	No. of teachers' received foundational teaching and content	236
	Food Security (Source: ISCG 4W) *	
•	No. of HHs received general food distribution/e-vouchers	6,930

Site management service monitoring

Sector	r	Indicator	Sector standard	February, 2019 achievement	April, 2019 achievement
Î	Site Management	Presence of camp manager/administrator	Yes/No	Yes	Yes
	Protection	% of persons benefitted from community based protection	100%	139%	ТВС
	Shelter	Usable area per person (sq.m)	20	33	33
-	WASH	No. of persons per water point	250	49	49
		No. of persons per latrine	20	18	18
*	Health	No. of persons per health facility	6,000	2,454	2,456
	Education	% of children access to teaching & learning centre	100%	64%	76%
	Food Security	% of HHs received general food distribution/e-vouchers	100%	109%	230%

606

Less than 50%/minimum standard

50-80%/minimum standard

>80%/minimum standard reached

Note: TBC (To Be Confirmed)

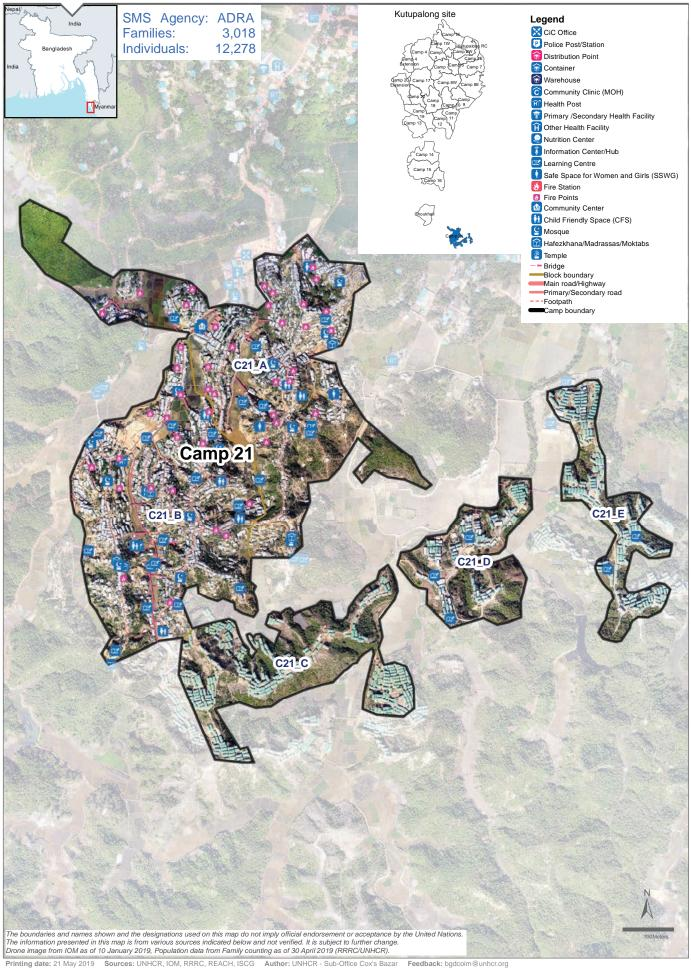
TBC (To Be Confirmed)
 Beneficiaries presented are estimated and may vary among camps due to change in zone system to camp boundaries during 2018. All infrastructure reported are cumulative from previous year and beneficiaries reached for services are from January-April, 2019.

Next update: June 2019 Sources: UNHCR, ISCG/4Ws, RRRC/UNHCR/Family Counting, REACH, ADRA Feedback: bgdcoim@unhcr.org



ROHINGYA REFUGEE EMERGENCY Reference map - Camp 21

as of 30 April 2019

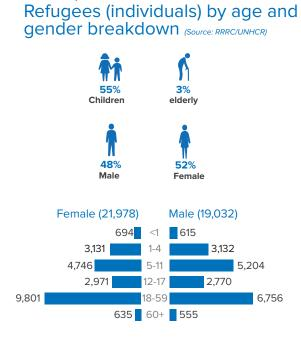




BANGLADESH REFUGEE EMERGENCY

Monthly camp profile: Camp 26 (NYP EXT)

April 2019



Refugees (HHs) with specific

needs (Source: RRRC/UNHCR)

Families with specific needs		3,234
Single female parent		2,179
Families with older person at risk	357	
Families with a person with disability	280	
Families with people with serious medical condition	215	
Families with separated children	170	
Families with older person at risk with children	113	
Single male parents with infants	81	
Families with unaccompanied children	53	

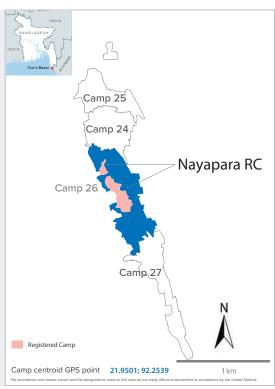
No. of partners' presence by sector (29) Protection (Source: Protection Sector, UNHCR/ADRA) (Source: Sector/Sub-sector 4Ws, ADRA

	Site Management	ADRA (SMS)
	Protection	BNWLA, BRAC, HI, TAI
*1	GBV	BNWLA, RI, TAI, OXFAM, MUKTI
Ŵ	Child Protection	RI, SCI, HI
	Shelter/NFIs	ADRA, BDRCS
7	WASH	NGOF, OXFAM, BRAC, BGS, SI, DPHE, Nabolok
O	Nutrition	ACF
*	Health	BRAC, ACF, RI, HI, TdH, MSF, GRC/BDRCS
	Education	CODEC, SCI, Sesame workshop, BRAC, SCI/YPSA, DAM, RISDA, HI
3	Food Security	MUKTI, ACF
N.C.	Environment	IUCN
Ø	Assessment	HELVETAS/REACH, NPM/IOM

Md. Khalid Hossain	
🖄 camp26@rrrc.gov.bd	
+880 17 1065 2783	
SMS Agency AD	RA
Anwar Hossen	
🙊 anwarhossen@adrabd.org	
+880 18 1537 4842	
Camp area 1,720,942 s	q.m
Total households 9,3	393
Total individuals 41,	010
Population density	42
(sq.m per person)	
Children under 17 yrs. 23,2	263
Elephant watch towers	11
Fire points	63
Information points	1
Distribution centers (all type)	11
Police posts	2
Refugees (individuals)	0
relocated from the camp	

RRRC

Camp in Charge



Site Management (SM) (Source: UNHCR/ADRA)

Camp coordination meeting	Bi-weekly
Emergency response coordination meeting	Bi-weekly
Presence of service monitoring agency	Yes
Feedback / complaint mechanism functioning	Yes
Safety Unit Volunteer (SUVs) functioning	Yes
No. of partners reached by CCCM trainings	5
No. of refugees committees	3

No. of child friendly spaces	8
No. of counselling centres	1
No. of mental health service centres (MHSC)	0
No. of health facility with GBV CM/PSS	0
No. of integrated community centres	1
No. of children benefitting from PSS activities	564
No. of individuals benefitting from life skills and	582
resilience programming	
No. of safe space for women and girls (SSWG)	1
No. of women led community centre (WLCC)	0

Camp Profile focused on the effective & efficient rolling out coordination and good governance at camp level, continuity and measuring of services & its minimum standard as being agreed by the respective sectors. The data used in the camp profile have been extracted from secondary and tertiary sources such as ISCG/Sector/WGs, UN Agencies, SMS Agencies and regular or periodic assessment and subject to change.



Shelter/Site Infrastructure/NFI * (Source: Shelter Sector, UNHCR)

	% of HHs received upgraded shelter kits	0
	No. of HHs received tie-down kits	1
	No. of HHs received LPG assistance (Stove+Cylinder)	9,305
	No. of HHs received solar lamp	156
	No. of street lights installed	69
	No. of functional street lights	22
	Bridge (including bamboo/culvert) construction (m.)	620
	Retaining wall construction (running m.)	2,419
	Footpath/Pathway construction (running m.)	17,093
	Drainage construction (running m.)	6,036
	Stair construction (running m.)	272
-	WASH (Source: UNHCR)	
	No. of water points	401
	No. of functional water points	201

Health (Source: Health Sector, UNHCR, Protection Sector) *

	No. of health facilities	16
	No. of children benefitted from psycho-social activities	564
	No. of outpatients for medical consultations from the existing total health facility	19,260
	No. of Community Health Workers (CHWs)	12
	Education (Source: Education Sector)	
	No. of learning facilities established	287
•	% of children aged 3-5 enrolled in learning spaces	26
	% of children aged 6-14 enrolled in learning spaces	26
	% of children aged 15-17 enrolled in learning spaces	3
	No. of teachers' received foundational teaching and content	152
	Food Security (Source: WFP) *	
•	No. of HHs received general food distribution/e-vouchers	8,216

No. of nutritional facilities

Nutrition (Source: Nutrition Sector, ADRA)

No. of functional latrines (chambers)

No. of latrines

No. of children treated with severe acute malnutrition	21

Site management service monitoring

Sector	Indicator	Sector standard	February, 2019 achievement	April, 2019 achievement
Site Manageme	Presence of camp manager/administrator	Yes/No	Yes	Yes
Protection	% of persons benefitted from community based protection	100%	39%	ТВС
Shelter	Usable area per person (sq.m)	20	42	42
WASH	No. of persons per water point	250	102	102
	No. of persons per latrine	20	24	24
Health	No. of persons per health facility	6,000	5,859	5,859
Education	% of children access to teaching & learning centre	100%	32%	51%
Food Security	% of HHs received general food distribution/e-vouchers	100%	143%	87%

1,712

1,405

1

Less than 50%/minimum standard 🛑 50-80%/minimum standard

>80%/minimum standard reached

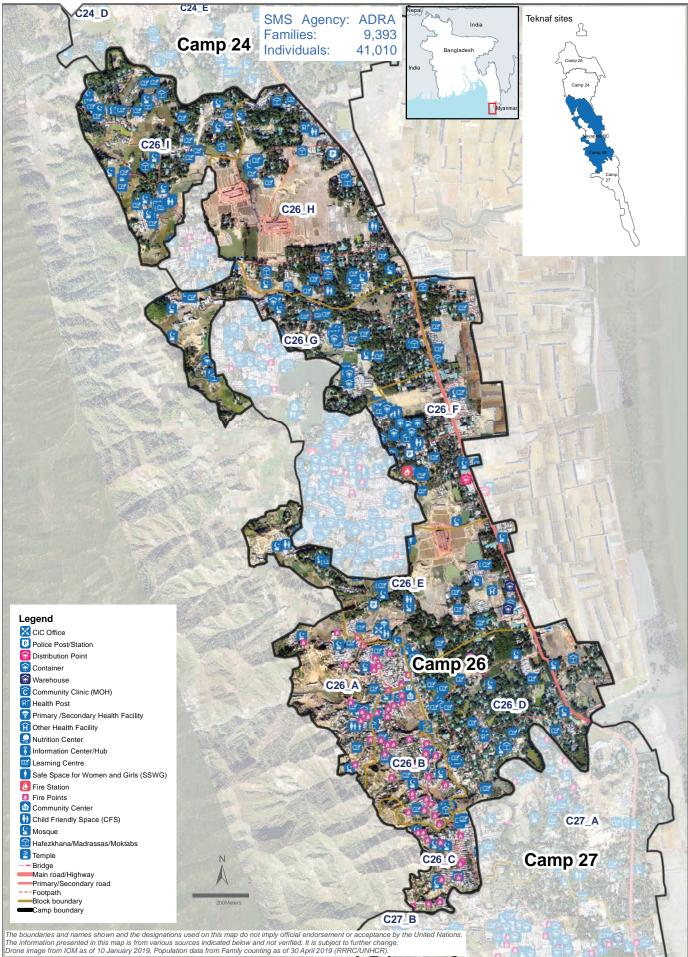
Note: TBC (To Be Confirmed)

* Beneficiaries presented are estimated and may vary among camps due to change in zone system to camp boundaries during 2018. Cumulative data as of April 2019 unless specified All infrastructure reported are cumulative from previous year and beneficiaries reached for services are from January-April, 2019.

Next update: June 2019 Sources: UNHCR, ISCG/4Ws, RRRC/UNHCR/Family Counting, REACH, ADRA Feedback: bgdcoim@unhcr.org



ROHINGYA REFUGEE EMERGENCY Reference map - Camp 26 as of 30 April 2019

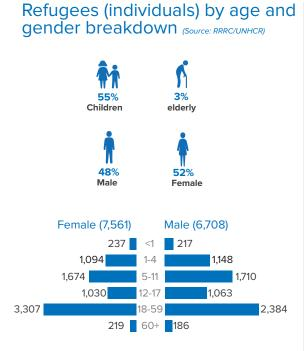




BANGLADESH REFUGEE EMERGENCY

Monthly camp profile: Camp 27

April 2019



Refugees (HHs) with specific needs (Source: RRRC/UNHCR)

Families with specific needs	1,025
Single female parent	731
Families with a person with disability 99	
Families with older person at risk 88	
Families with people with serious 63	
Families with separated children 54	
Families with older person at risk with children 33	
Single male parents with infants 21	
Families with unaccompanied 13	

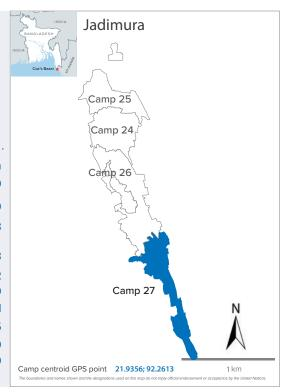
No. of partners' presence by sector (27) Protection (Source: Protection Sector, UNHCR/ADRA) (Source: Sector/Sub-sector 4Ws, ADRA

	Site Management	ADRA (SMS)
	Protection	BNWLA, BRAC, TAI, HI, PIN/PULSE
*1	GBV	BNWLA, OXFAM, MUKTI, TAI, NGOF
\$	Child Protection	CODEC, RI, HI, TdH, NGOF
	Shelter/NFIs	ADRA, OXFAM, BDRCS, SI
7	WASH	SI, OXFAM, SCI, NGOF, WVI, AAR/NGOF, WHH/ANANDO, HSI/WHH, Nabolok, PUI
*	Health	BRAC, SCI, HI
	Education	CODEC, SCI, Sesame workshop, BRAC, DAN
2	Food Security	OXFAM/MUKTI, ACF, FAO/DoAE
	Environment	IUCN
Ø	Assessment	HELVETAS/REACH, NPM/IOM, ADRA

 +880 17 1065 2783 SMS Agency Khondoker Imtiaz Hossain khondoker@adrabd.org +880 18 8211 3007 	DRA
Camp area 1,334,319	sq.m
Total households	3,150
Total individuals 14	,269
Population density (sq.m per person)	93
Children under 17 yrs.	8,173
Elephant watch towers	2
Fire points	60
Information points	1
Distribution centers (all type	e) 5
Police posts	0
Refugees (individuals) relocated from the camp	0

Camp in Charge

Md. Khalid Hossain camp27@rrrc.gov.bd RRRC



Site Management (SM) (Source: UNHCR/ADRA)

Camp coordination meeting	Bi-weekly
Emergency response coordination meeting	Bi-weekly
Presence of service monitoring agency	Yes
Feedback / complaint mechanism functioning	Yes
Safety Unit Volunteer (SUVs) functioning	Yes
No. of partners reached by CCCM trainings	1
No. of refugees committees	2

No. of child friendly spaces	6
No. of counselling centres	3
No. of mental health service centres (MHSC)	0
No. of health facility with GBV CM/PSS	0
No. of integrated community centres	0
No. of children benefitting from PSS activities	581
No. of individuals benefitting from life skills and	398
resilience programming	
No. of safe space for women and girls (SSWG)	1
No. of women led community centre (WLCC)	0

Camp Profile focused on the effective & efficient rolling out coordination and good governance at camp level, continuity and measuring of services & its minimum standard as being agreed by the respective sectors. The data used in the camp profile have been extracted from secondary and tertiary sources such as ISCG/Sector/WGs, UN Agencies, SMS Agencies and regular or periodic assessment and subject to change



Monthly camp profile: Camp 27

April 2019

Shelter/Site Infrastructure/NFI * (Source: Shelter Sector, UNHCR)

	% of HHs received upgraded shelter kits	0
	No. of HHs received tie-down kits	11
	No. of HHs received LPG assistance (Stove+Cylinder)	3,150
	No. of HHs received solar lamp	13
	No. of street lights installed	276
	No. of functional street lights	174
	Bridge (including bamboo/culvert) construction (m.)	368
	Retaining wall construction (running m.)	1,085
	Footpath/Pathway construction (running m.)	13,936
	Drainage construction (running m.)	5,636
	Stair construction (running m.)	582
-	WASH (Source: UNHCR)	

No. of water points	256
No. of functional water points	194
No. of latrines	1,386
No. of functional latrines (chambers)	1,106

• Nutrition (Source: Nutrition Sector, ADRA) *

\sim		
	No. of nutritional facilities	1
	No. of children treated with severe acute malnutrition	24

Health (Source: Health Sector, UNHCR, Protection Sector) *

	No. of health facilities	3
	No. of children benefitted from psycho-social activities	581
	No. of outpatients for medical consultations from the existing total health facility	TBC
	No. of Community Health Workers (CHWs)	28
	Education (Source: Education Sector, ADRA)	
	No. of learning facilities established	134
	% of children aged 3-5 enrolled in learning spaces	32
	% of children aged 6-14 enrolled in learning spaces	31
	% of children aged 15-17 enrolled in learning spaces	1
	No. of teachers' received foundational teaching and content	109
	• Food Security (Source:WFP) *	
•	No. of HHs received general food distribution/e-vouchers	3,314

Site management service monitoring

Sector	Indicator	Sector standard	February, 2019 achievement	Aapril, 2019 achievement	
Site Manage	ment Presence of camp manager/administ	rator Yes/No	Yes	Yes	
Protection	% of persons benefitted from commu based protection	nity 100%	12%	TBC	
Shelter	Usable area per person (sq.m)	20	94	94	
WASH	No. of persons per water point	250	56	56	
	No. of persons per latrine	20	10	10	
Health	No. of persons per health facility	6,000	4,756	4,756	
Education	% of children access to teaching & learning centre	100%	48%	61%	
Food Securi	ty % of HHs received general food distribution/e-vouchers	100%	118%	105%	

Less than 50%/minimum standard

50-80%/minimum standard

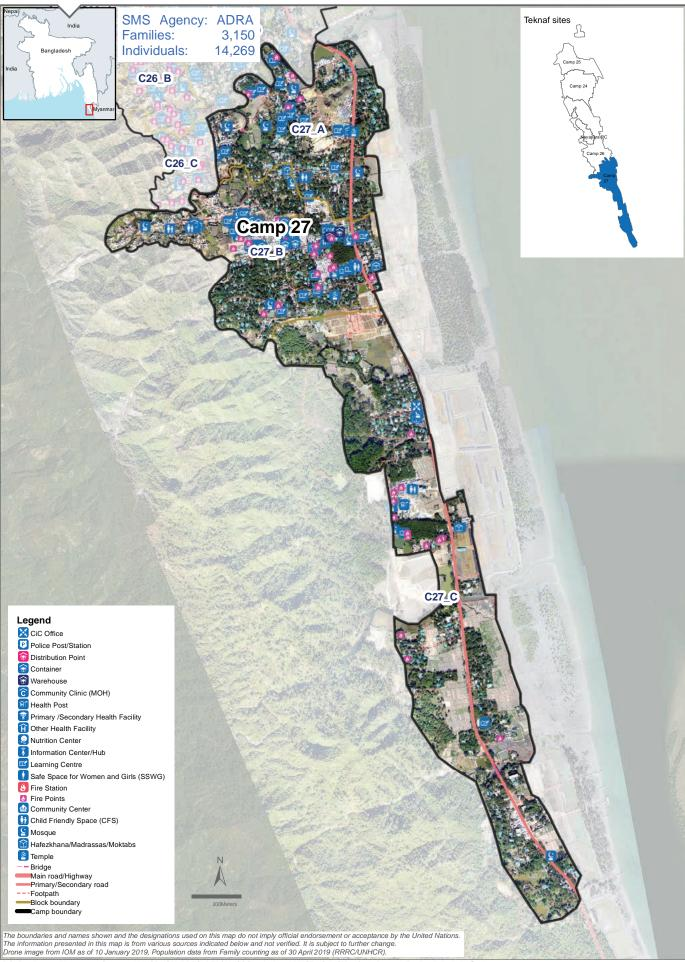
>80%/minimum standard reached

Note: TBC (To Be Confirmed)

 TBC (To Be Confirmed)
 Cumulative data as of April 2019 unless specified
 Beneficiaries presented are estimated and may vary among camps due to change in zone system to camp boundaries during 2018. All infrastructure reported are cumulative from previous year and beneficiaries reached for services are from January-April, 2019. Next update: June 2019 Sources: UNHCR, ISCG/4Ws, RRRC/UNHCR/Family Counting, REACH, ADRA Feedback: bgdcoim@unhcr.org



ROHINGYA REFUGEE EMERGENCY Reference map - Camp 27

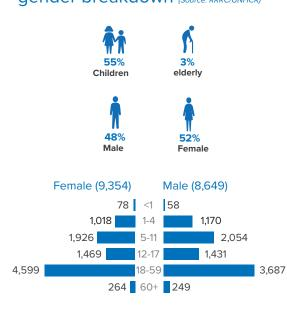




BANGLADESH REFUGEE EMERGENCY Monthly camp profile: Kutupalong RC

April 2019





Refugees (HHs) with specific needs (Source: RRRC/UNHCR)

Families with specific needs	
Families with people with serious medical condition	
Single female parent	
Families with a person with disability	
Families with older person at risk	
Families with separated children	
Families with older person at risk with children	
Families with unaccompanied children	ŀ
Single male parents with infants	1

1,519 772 527 344 86 52 35 17 7

No. of partners' presence by sector (28) Protection (Source: Protection Sector, UNHCR)

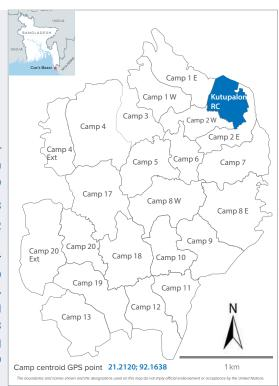
(Source: Sector/Sub-sector 4Ws, BRAC)

î	Site Management	BRAC
₩	Protection	TAI, HI
	Child Protection	SCI, ACF, Friendship, HI, TdH, UP/SMKK, SIF, FDF, MC
*1	GBV	TAI, MUKTI, WVI, IRC, BRAC
	Shelter/NFIs	BRAC, BDRCS
₹.	WASH	NGOF, OXFAM, ACF, BRAC, DPHE
	Health	GK, MDMR/RRRC, RTMI, HI, RRRC(RHU)
	Education	CODEC, SCI, Sesame workshop, TAI, HI
<u>مە</u>	Food Security	WFP
	Environment	IUCN
į	Assessment	HELVETAS/REACH, NPM/IOM

	in in ite
Md. Rezaul Karim	
camp2rrrc@gmail.com	
+880 18 1935 9953	
SMS Agency	BRAC
Roberts Sila Muthini	
rs.muthini@brac.net	
+880 17 0127 0739	
Camp area 387,3	19 sq.m
Total households	3,549
Total individuals	18,003
Population density	22
(sq.m per person)	
Children under 17 yrs.	9,204
Elephant watch towers	0
Fire points	44
Information points	1
Distribution centers (all ty	pe) 3
Police posts	1
Refugees (individuals)	0
relocated from the camp	

Camp in Charge

RRRC



Site Management (SM) (Source: UNHCR/BRAC)

Camp coordination meeting	Monthly
Emergency response coordination meeting	Ad-hoc
Presence of service monitoring agency	Yes
Feedback / complaint mechanism functioning	Yes
Safety Unit Volunteer (SUVs) functioning	Yes
No. of partners reached by CCCM trainings	0
No. of refugees committees	4



No. of child friendly spaces	10
No. of counselling centres	1
No. of mental health service centres (MHSC)	0
No. of health facility with GBV CM/PSS	0
No. of integrated community centres	0
No. of children benefitting from PSS activities	286
No. of individuals benefitting from life skills and	711
resilience programming	
No. of safe space for women and girls (SSWG)	1
No. of women led community centre (WLCC)	0

Camp Profile focused on the effective & efficient rolling out coordination and good governance at camp level, continuity and measuring of services & its minimum standard as being agreed by the respective sectors. The data used in the camp profile have been extracted from secondary and tertiary sources such as ISCG/Sector/WGs, UN Agencies, SMS Agencies and regular or periodic assessment and subject to change



Shelter/Site Infrastructure/NFI * (Source: Shelter Sector, UNHCR, BRAC)

	% of HHs received upgraded shelter kits	0
	No. of HHs received tie-down kits	2,431
	No. of HHs received LPG assistance (Stove+Cylinder)	8,919
	No. of HHs received solar lamp	0
	No. of street lights installed	455
	No. of functional street lights	400
	Bridge (including bamboo/culvert) construction (m.)	679
	Retaining wall construction (running m.)	2,607
	Footpath/Pathway construction (running m.)	794
	Drainage construction (running m.)	2,051
	Stair construction (running m.)	2,663
-	WASH (Source: LINHCP)	

VVASH (Source: UNHCR) 7

	No. of water points	306
	No. of functional water points	222
	No. of latrines	981
	No. of functional latrines (chambers)	953
C	Nutrition (Source: Nutrition Sector, BRAC) *	

No. of nutritional facilities	2
No. of children treated with severe acute malnutrition	21

Health (Source: Health Sector, UNHCR, Protection Sector, BRAC) *

	No. of health facilities	2
	No. of children benefitted from psycho-social activities	286
	No. of outpatients for medical consultations from the existing total health facility	15,929
	No. of Community Health Workers (CHWs)	28
	Education (Source: Education Sector, BRAC)	
	No. of learning facilities established	27
•	% of children aged 3-5 enrolled in learning spaces	8
•	% of children aged 6-14 enrolled in learning spaces	42
•	% of children aged 15-17 enrolled in learning spaces	10
•	No. of teachers' received foundational teaching and content	140
	Food Security (Source: WFP) *	
	No. of HHs received general food distribution/e-vouchers	2,617

Site management service monitoring

Sector	Indicator	Sector standard	February, 2019 achievement	April, 2019 achievement
Site Management	Presence of camp manager/administrator	Yes/No	Yes	Yes
Protection	% of persons benefitted from community based protection	100%	100%	ТВС
Shelter	Usable area per person (sq.m)	20	18	22
WASH	No. of persons per water point	250	59	59
	No. of persons per latrine	20	18	18
Health	No. of persons per health facility	6,000	9,000	9,002
Education	% of children access to teaching & learning centre	100%	57%	59%
Food Security	% of HHs received general food distribution/e-vouchers	100%	70%	74%

Less than 50%/minimum standard

50-80%/minimum standard

>80%/minimum standard reached

Note: TBC (To Be Confirmed)

Beneficiaries presented are estimated and may vary among camps due to change in zone system to camp boundaries during 2018. Cumulative data as of April 2019 unless specified All infrastructure reported are cumulative from previous year and beneficiaries reached for services are from January-April, 2019.

Next update: June 2019 Sources: UNHCR, ISCG/4Ws, RRRC/UNHCR/Family Counting, REACH, WFP, BRAC Feedback: bgdcoim@unhcr.org



ROHINGYA REFUGEE EMERGENCY Reference map - Kutupalong RC

SMS Agency: BRAC Kutupalong site India Families: 3,549 18,003 Individuals: C01E_E Camp 1E C01E_F P 1 C01E_G Kutupalong RC C02E A 3 C02W B Legend 🔀 CiC Office Police Post/Station Distribution Point 😚 Container Warehouse Community Clinic (MOH) î Health Post Primary /Secondary Health Facility 1 Other Health Facility Nutrition Center C02W_A Information Center/Hub Learning Centre Safe Space for Women and Girls (SSWG) Fire Station C02E_B 8 Fire Points Community Center 1 Child Friendly Space (CFS) Camp 2E S Mosque 💼 Hafezkhana/Madrassas/Moktabs Temple Bridge Main road/Highway Primary/Secondary road - Footpath Block boundary Camp boundary C02E_C C02E_D The boundaries and names shown and the designations used on this map do not imply official endorsement or acceptance by the United Nations 100Meters The information presented in this map is from various sources indicated below and not verified. It is subject to further change, Drone image from IOM as of 10 January 2019, Population data from Family counting as of 30 April 2019 (RRRC/UNHCR).



BANGLADESH REFUGEE EMERGENCY

Monthly camp profile: Nayapara RC

April 2019



Refugees (HHs) with specific

needs (Source: RRRC/UNHCR)

Families with specific needs		
Families with people with serious medical condition		1,197
Single female parent		1,185
Families with a person with disability	607	
Families with separated children	176	
Families with older person at risk	164	
Families with older person at risk with children	50	
Families with unaccompanied children	41	
Single male parents with infants	35	

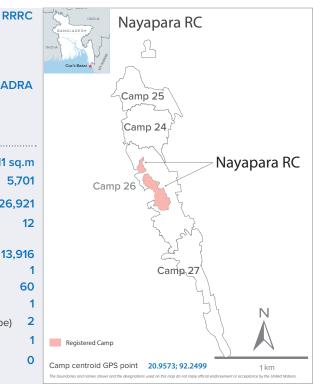
No. of partners' presence by sector (21) Protection (Source: Protection Sector, UNHCR/ADRA) (Source: Sector/Sub-sector 4Ws, ADRA)

Site Management	ADRA (SMS)
Protection	TAI, HI
₩ GBV	RI, TAI, IRC, BRAC, MUKTI
Child Protection	SCI
Shelter/NFI	ADRA, BDRCS
WASH	NGOF, OXFAM, MUKTI
	ACF
🟶 Health	GK, MDMR/RRRC, RTMI, HI, RRRC(RHU)
Education	CODEC, SCI, Sesame workshop, TAI
Sood Security	ACF, WFP
Privironment	IUCN
Assessment	HELVETAS/REACH, NPM/IOM

Md. Khalid Hossain	
nyp@rrrc.gov.bd	
+880 17 1065 2783	
SMS Agency	ADRA
Md Rafiqul Islam	
🖄 rofiq@adrabd.org	
+8801 718 027 690	
Camp area 322,31	l sq.m
Total households	5,701
Total individuals 2	26,921
Population density	12
(sq.m per person)	
Children under 17 yrs.	13,916
Elephant watch towers	1
Fire points	60
Information points	1
Distribution centers (all typ	e) 2
Police posts	1
Refugees (individuals)	0
relocated from the camp	

2,816

Camp in Charge



Site Management (SM) (Source: UNHCR/ADRA)

Camp coordination meeting	Bi-weekly
Emergency response coordination meeting	Bi-weekly
Presence of service monitoring agency	Yes
Feedback / complaint mechanism functioning	Yes
Safety Unit Volunteer (SUVs) functioning	Yes
No. of partners reached by CCCM trainings	8
No. of refugees committees	2

No. of child friendly spaces	7
No. of counselling centres	2
No. of mental health service centres (MHSC)	1
No. of health facility with GBV CM/PSS	0
No. of integrated community centres	2
No. of children benefitting from PSS activities	0
No. of individuals benefitting from life skills and	27
resilience programming	
No. of safe space for women and girls (SSWG)	1
No. of women led community centre (WLCC)	1

Camp Profile focused on the effective & efficient rolling out coordination and good governance at camp level, continuity and measuring of services & its minimum standard as being agreed by the respective sectors. The data used in the camp profile have been extracted from secondary and tertiary sources such as ISCG/Sector/WGs, UN Agencies, SMS Agencies and regular or periodic assessment and subject to change



Shelter/Site Infrastructure/NFI * (Source: Shelter Sector, UNHCR)

	% of HHs received upgraded shelter kits	0	
	No. of HHs received tie-down kits	0	
	No. of HHs received LPG assistance (Stove+Cylinder)	982	
	No. of HHs received solar lamp	0	
	No. of street lights installed	178	
	No. of functional street lights	TBC	
	Bridge (including bamboo/culvert) construction (m.)	84	
	Retaining wall construction (running m.)	798	
	Footpath/Pathway construction (running m.)	6,194	
	Drainage construction (running m.)	384	
	Stair construction (running m.)	15	
-	WASH (Source: UNHCR)		
	No. of water points	110	
	No. of functional water points	94	
	No. of latrines	252	
	No. of functional latrines (chambers)	238	
	Nutrition (Source: Nutrition Sector, ADRA) *		
	No. of nutritional facilities	3	

No. of nutritional facilities	3
No. of children treated with severe acute malnutrition	61

Health (Source: Health Sector, UNHCR, Protection Sector, ADRA) *
No. of health facilities 4
 No. of children benefitted from psycho-social activities
 No. of outpatients for medical consultations from the existing total health facility 14,385
No. of Community Health Workers (CHWs) 28
Education (Source: Education Sector)
No. of learning facilities established 58
% of children aged 3-5 enrolled in learning spaces 7
% of children aged 6-14 enrolled in learning spaces 30
% of children aged 15-17 enrolled in learning spaces 5
 No. of teachers' received foundational teaching and content
Food Security (Source: WFP) *
 No. of HHs received 3,929 general food distribution/e-vouchers

Site management service monitoring

Sector	Indicator	Sector standard	February, 2019 achievement	April, 2019 achievement	
Site Manageme	Presence of camp manager/administrator	Yes/No	Yes	Yes	
Protection	% of persons benefitted from community based protection	100%	152%	ТВС	
Shelter	Usable area per person (sq.m)	20	10	12	
WASH	No. of persons per water point	250	245	245	
	No. of persons per latrine	20	107	107	
Health	No. of persons per health facility	6,000	6,731	6,730	
Education	% of children access to teaching & learning centre	100%	40%	41%	
Food Security	% of HHs received general food distribution/e-vouchers	100%	71%	69%	

Less than 50%/minimum standard

50-80%/minimum standard

>80%/minimum standard reached

Note: TBC (To Be Confirmed)

* Beneficiaries presented are estimated and may vary among camps due to change in zone system to camp boundaries during 2018

Cumulative data as of April 2019 unless specified
All infrastructure reported are cumulative from previous year and beneficiaries reached for services are from January-April, 2019.
Next update: June 2019 Sources: UNHCR, ISCG/4Ws, RRRC/UNHCR/Family Counting, REACH, ADRA Feedback: bgdcoim@unhcr.org



ROHINGYA REFUGEE EMERGENCY Reference map - Nayapara RC

